

37966/0

MUHAMMED IBN HAUKAL

-

*\**\*

1





# A GENERAL MAP



to illustrate SIR WILLIAM OUSELEY'S translation of the ORIENTAL GEOGRAPHY of

Fon Bankas

### کتاب مسالک و مہالک تصنیف ابن حوقل

THE

### ORIENTAL GEOGRAPHY

OF

### EBN HAUKAL,

AN

#### ARABIAN TRAVELLER OF THE TENTH CENTURY.

Translated from a Manuscript in his own Possession, collated with one preserved in the Library of Eton College,

BY

#### Sir WILLIAM OUSELEY, Knt. LL. D.

ORBIS SITUM DICERE AGGREDIOR, IMPEDITUM OPUS ET FACUNDIÆ MINIME CAPAX.

POMF. MELA.

#### London.

Printed, at the ORIENTAL PRESS, by Wilson & Co.

FOR T. CADELL, JUN. AND W. DAVIES, STRAND.



### THE KING,

#### THIS ATTEMPT

TO IMPROVE OUR KNOWLEDGE

O F

### THE EASTERN WORLD

IS HUMBLY DEDICATED,

ΒY

#### HIS MAJESTY'S

MOST DUTIFUL SERVANT, AND MOST FAITHFUL SUBJECT,

WILLIAM OUSELEY.

Digitized by the Internet Archive in 2016 with funding from Wellcome Library

### PREFACE.

In compiling, from the Manuscript Works of several Persian and Arabian Authors, whatsoever they had written on the Geography of the Eastern World, I found that, in a variety of detached extracts, I had imperceptibly translated almost half of that treatise which I now offer to the Publick as complete in an English version as the obscurities and imperfections of the original would admit.

Besides the intrinsick merits of the work, its authenticity and antiquity induced me to regard it as the most important of all compositions on the subject of Oriental Geography. Abulfeda informs us, that Edrisi, Ebn Khordadbah, and many other writers of high reputation, have only traced, on

paper, the footsteps of Ebn Haukal\*, who, it appears from his own words, had actually visited most of the places which he describes.

Although the exact epoch of his birth and death is still unknown to me, I have not hesitated to announce EBN HAUKAL as an author of the tenth century. That he wrote before the building of Cairo, we learn from his account of Egypt in the following work, page 30; and after the accession of ABDARRAHMAN, who, in his time, governed Andalus, or Spain, appears from p. 28. The foundation of modern Cairo was laid in the year 968 of the Christian Æra, and ABDARRAHMAN assumed the government of Spain in the year 902 of the same Æra, or of the Hegira 290. Thus we may ascertain, that EBN HAUKAL flourished before the year 968, and after the year 902; and we cannot err considerably if we place him in the middle, or, perhaps, in the beginning, of the tenth century †. He is styled, by Edrisi and Abulfeda, simply

<sup>\*</sup> Chorasmiæ et Maweralnahr descriptio, ex tabulis Abulfedæ, &c. Quarto, London, 1650, p. 2.

<sup>†</sup> This date is confirmed by another passage in our Author's description of Maweralnahr, or Transoxania, page 235. He there informs us, that he conversed with a respectable personage, who had served in the armies of NASSER AHMED. This Prince, of the

Haukal, or ابن حوقل Ebn Haukal: But it appears, from one copy of his work deposited among the Oriental manuscripts in the Library at Leyden\*, that his name was ابن حوقل Abi L'Cassem Ebn Haukal.

The work itself, in the original Arabick, according to the Catalogue of the Leyden Library, above quoted, is called with the Leyden Library, above quoted, is called Kitab al Mesalek al Memalek. The Persian translation which I have used, and the copy preserved at Eton †, bear the same title, with the omission of the Arabick article, and (in my copy) the addition of the copulative, thus: with the addition of the ancient Tarikh, or Chronicle of Tabari, quotes it in a passage which I shall hereafter adduce.

Samanian family, became Sovereign of Maweralnahr, Anno Hegiræ 301, (A. D. 913.) If EBN HAUKAL could have spoken with a contemporary of NASSER AHMED, one who had been of sufficient age to attend him in his battles, we cannot, reasonably, assign a later date to the composition of this work than the middle of the tenth century.

<sup>\*</sup> See No. 1704, page 478, of the Catal. Libr. tam impress. quam manuscriptor. Biblioth. publ. Universit. Lugduno-Batavæ, folio, Lugd. Bat. 1716.

<sup>†</sup> Eton Oriental MSS. No. 418.—This manuscript is an octavo volume, containing above three hundred pages, written in an uniform, but very difficult and inaccurate hand; most of the proper names wanting their diacritical points. My own copy, which I purchased

It is probable, however, that it bore a second, or more descriptive and ample title; for Mons. D'Herbelot mentions the work of Ebn Haukal as entitled "Giagrafiah fi Marefat al Boldan\*: And in the Leyden Catalogue, we find, after Al Mesalek al Memalek, these additional names:

The words Mesalek Memalek seem to form either the whole or part of the titles to many other Geographical manuscripts. Among the various original treatises which furnished materials to Hamdallah Mustoufi, the celebrated Persian geographer, in the composition of his Nozahet al Coloub, he

with many other MSS. about three years ago, is a large and thin octavo volume, containing two hundred and twelve pages: it is imperfect at the end; but on a collation with the Eton MS. appears only to want the last leaf. The character is sufficiently neat; but the proper names are most inaccurately written, and whole lines, in various places, are without a discritical point.

\* Bibliot. Orient. art. Haucal. As this article contains a very just account of our Author's defects, I shall give it entire:—" Haucal,"—Ebn Haucal,—" Auteur d'un livre intitule Giagrafiah fi Mârefat al Boldan. C'est une Geographie fort prolixe; Abulfeda qui ie cite souvent, se plaint de ce qu'il n'a pas designé assez clairement les noms propres des lieux, faute de sétre servi des voyelles qui servent à en fixer la prononciation. Cet Auteur est aussi fort defecteux en ce qu'il ne marque ni les longitudes ni les latitudes des lieux dont il parle, defaut qui lui est commun avec la plûpart de geographes de l'Orient, qui ont laissè ce soin aux astronomes."

enumerates, in the Preface to that most excellent work, the "Mesalek al Memalek, by Abi Cassem Abdallah ben Khordad, of Khorasan\*."

A geographical book, entitled Al Mesalek ou al Memalek (of which Mons. D'HERBELOT thinks the author may have been Abou Ali, surnamed Marakshi), is quoted by Ebn Alvardi, in his Kheridet al Ajaieb †.

The learned Graves, who published Abulfeda's Chorasmia and Maweralnahr; mentions the celebrated composition of Edrisi, whom we generally style the Nubian Geographer, as entitled Memalek al Mesalek, although it bore many other names, which Hartmann enumerates in his admirable commentary on this work §. Indeed the name Mesalek al Memalek seems to have signified an Universal Geography, or, rather, a Work

مسالك الممالك بتاليف ابي قاسم عمدالله بن خرداد خراساني \*\*

<sup>†</sup> Bibliot. Orient. article Marakeschi; yet I suspect; that in this place, the learned author of the Bibliotheque Orientale has fallen into some error: he seems, however, to have corrected it in another article. See Mesalek.

<sup>‡</sup> Before quoted. See note, p. ii. " Nobilis al Edrisi الشريف الادريسي in libro de regnis et imperiis, urbium locorumque situs, &c.

<sup>§</sup> Edrisii Africa, cura J. M. HARTMANN, Gotting. 1796, octavo, p. Ixvii. &c.

describing several Countries; for Abulfeda complains, "That "the greater number of those books which are called Al "Mesalek ou al Memalek (of Countries and Kingdoms) treat "only, with accuracy, of those regions wherein the Mussul-"man religion is established," &c.\*

Such were the observations I made, while uncertain to whom I should ascribe the composition of a manuscript treatise which fell into my hands about three years ago, bearing the same title, but without any author's name. Although the copy preserved in the publick Library at Leyden furnished the name of Abi L'Cassem Ebn Haukal, yet I was not, when visiting that magnificent collection in the year 1794, interested in a minute examination of any particular volume, and therefore could not afterwards ascertain whether my manuscript was a Persian translation of his work; and the copy deposited in the College Library at Eton, wanted, like my own, the author's name. But a comparison of the various extracts given by Abulfeda in his account of

<sup>\*</sup> Abulfedæ Chorasmiæ et Maweral. descript. &c. p. 3.

ق الب كتب المسالك و الممالك انما حققوا بلاد الاسلام و غالب كتب المسالك و الممالك انما حققوا بلاد الاسلام The plan of EBN HAUKAL'S work will be found to correspond exactly with this description. See p. 1, 2, 3, 4, &c.

Khorasmia and Maweralnahr, from EBN HAUKAL's book, with those which describe the same places in my manuscript, sufficiently demonstrates the identity of their author. I shall refer the reader, in particular, to Abulfeda's account of Tuncat, the chief place of Ailak, near Chaje or Shash; its numerous gates; water running in the city; its wall to prevent the incursions of the Turks, reaching from the mountain called شابلغ Shabaleg, to the valley of Chaje; the river named Ailak\*, &c. All these the reader will find more fully described by EBN HAUKAL in the following work (pages 266, 267); with a variation occasioned merely by the different collocation of diacritical points in the names of Tuncat and Shabaleg. The account of Naksheb and of Kash, as extracted by Abulfedat from Ebn Haukal's book, will be found to correspond exactly with the description of those cities given in the following translation, pages 259, 260, &c. A comparison of these passages will convince the reader, that the Mesalek al Memalek, of which an English version is now before him, must be the work of EBN HAUKAL, so often quoted by Abulfeda.

<sup>\*</sup> Chorasm. et Maweraln. p. 49.

But there are some more striking passages, which (as the work of Abulfeda may not always be at hand) I shall present in the original Arabick, with a literal translation.

#### ABULF. PAGE 19.

قال ابن حوقل و في جبل من بعض جبال البتم غار و يستوثف من ابوابه و كواه فيجتبع في ذلك البيت من الغار بخار يشبه النار بالليل و الدخان بالنهار و يتلبد ذلك البخار و هو النوشادر و لا يتهيها لاحد ان يدخل ذلك البيت الاان يلبس لبودا و يربطها و يدخل بسرعة و ياخذ من النوشادر قال وهذا البخار ينتقل من مكان الي مكان فيحفر عليه حتي يظهر و اذا الم يكن عليه البيت ليهنع من التغرف الم يضرمن قاربه

"EBN HAUKAL relates, that in the mountains of Al Botem there is a certain cavern, in which, when every passage for air is stopped up, a thick vapour arises, resembling fire by night and smoke in the day-time; and this is the nushader (or sal ammoniac.) Nobody, with safety, can enter this cave, unless covered with thick garments fitting close to his body, and he must be expeditions in taking away the nushader. The vapour moves from place to place, and they seek for it by digging until it appears. This vapour would not be

"noxious to those who approach it, if there were not an "arched house or vault erected, to prevent its evaporation."

The reader who is acquainted with the very vague and inaccurate manner of Eastern writers, both in their quotations and translations, must acknowledge this to be the same passage given in the following work, page 264.

Another extract will be sufficient to prove the identity of our author with the Ebn Haukal, quoted by Abulfeda, page 45.

قال ابن حوقل و رايت علي باب من ابواب سهرقند يسهي باب كش صغحة من حديد و عليها كتيبت يزعم اهلها انها بالحهرية و الباب من بنا تبع ملك اليهن فان من ضنعا الي سهرقند الف فرسخ و ان ذلك مكتوب من ايام تبع قال ثم وقعت فتنه بسهرقند في ايام مقامي بها و احترف الباب و فهبت الكتابة ثم اعاد صحهد بن لقهان بن نصير بن احهد الساماني عهارة الباب و لم يعد الكتابة

"EBN HAUKAL says—I saw on a gate at Samarcand, which is called the Gate of Kash, an iron plate with an

"inscription. The people report this to have been in the Hamariah character, and that the gate was erected by the "Tobba, the king of Yemen, (Arabia Felix); that (the in- scription signifies) "From Sanaa to Samarcand is a thousand farsang." This was written in the days of the Tobba. Then, says he (Ebn Haukal), a riot or tumult having happened at Samarcand, during my stay there, the gate was burnt and the inscription destroyed. After that, Mohammed Ebn Locman Ebn Nasir Ebn Ahmed, the Samanian\*, caused the gate to be rebuilt, but did not restore the inscription."

In page 254 of the following work, this passage will be found with less variation from the original than Persian translations generally exhibit: and as it leads to a curious anecdote in Oriental history, an article of the Appendix is devoted to its illustration.

The Author of the Ajaieb al Boldan (Fifth Climate) also quotes EBN HAUKAL on this subject; and he seems to have

<sup>\*</sup> For some account of the Samanian dynasty, see the Appendix No. IV.

used the original work in Arabick rather than our Persian translation: his words are,

ابن حوتل خوید که نوبتی بسبرقند رسیدم و بربابی از ابواب شهر که آنرا باب کش کفتندی صفحهٔ از حدید دیدم و بر آن صفحهٔ کله خوند منقود بود و اهل سهرقند کهان داشتند که آن کلهاترا اهل حبه نکاشته اند و بانی باب تبع ملک یهن است و ههو خوید که در آن مدت در سهرقند ساکن بودم فتنهٔ روی نهود و آن بابرا باحرات معدوم ساختند

EBN HAUKAL says, "Once I went to Samarcand, and upon "one of the Gates of that city, which they call the Gate of "Kash, I saw a plate of iron, and on it were inscribed some "words; and the people of Samarcand were of opinion that "this inscription had been written by the people of Homer "(or the Hamyarites), and that the builder of that gate had "been the Tobba, or King of Yemen." The same person (EBN HAUKAL) also says, "at the time when I resided in "Samarcand, a tumult or riot happened, and that gate was "destroyed by fire."

Having mentioned in the beginning of this Preface, that the Mesalek Memalek is quoted in the ancient Chronicle of Tabari,

it may be necessary to account for a seeming anachronism; as the reader who learns from Pococke\*, D'Herbelot†, or Ockley‡, that the venerable historian died early in the tenth century §, will not readily believe that he could have quoted the work of Ebn Haukal, whom I have assigned to the middle of the same century, and consequently supposed to have existed several years after Tabari, although it is possible that they might have been contemporaries. But the Chronicle of Tabari underwent a Persian translation; which work, as it was performed by a man of learning and ingenuity, (vizier to one of the Samanian princes), and enriched by him with much curious additional matter, M. D'Herbelot prefers to the original Arabick. This, indeed, is not

<sup>\*</sup> Specimen Hist. Arabum, 383, Oxford, quarto, 1650.

<sup>†</sup> Bibliot. Orient. article Thabari.

<sup>‡</sup> History of the Saracens. Vol. II. p. 350.

<sup>§</sup> Anno Hegiræ 310, (A. D. 922.)

Mon remarquera encore ici que ce vizir n'a pas seulement traduit le texte de Thabari, mais qu'il y à encore ajouté tout ce qu'il a cru pouvoir l'enricher, et ce sont pour la plûpart des remarques et des faits qu'il à tirez, comme il le dit lui même dans sa Preface, des Livres des Astronomes, et des Historiens des Ghebres, ou anciens Persans, adorateurs du feu, des Juifs et des Musulmans: de sorte que cette traduction est beaucoup plus curieuse que le texte Arabique." Bibliot. Orientale, art. Thabari.

It was this passage which gave occasion to the following note in Mr. GIBBON'S History of the Decline and Fall of the Roman Empire.—Chap. li. note 33.

to be found complete in any library. Of the Persian translation, however, there are many copies in Europe\*: it was made in the year of the Hegira 352, (A. D. 963), probably very soon after the time of Ebn Haukal. To the Persian translator I would attribute that quotation from the Mesalek al Memalek, which thus occurs in Tabari's History of the Virgin Mary; and of her flight, with the infant Jesus, to a village in the territories of Damascus.

ثویند که آن دیه هم از شام بود از غوطه ٔ دهشف و اندر کتاب مسالک و مبالک ایدونست اندر خبر شهرها که در جهان نزهت و خرسي چار جایست یکي شهر سغد سرقند و دیکر غوطه ٔ دهشف و سیوم نهر الایله و آن بصرهست و چهارم شعب بوان و این پارس است از روستاها ٔ شهر شیراز پس این دیه که مریم عیسي را آنجا بپرورد از روستاها ٔ غوطه ٔ است دهیست بر سر بلندي

<sup>&</sup>quot;Amidst our meagre relations, I must regret that D'HERBELOT has not found and used a Persian translation of Tabari, enriched, as he says, with many extracts from the native historians of the Ghebers or Magi."

<sup>\*</sup> In the Publick Libraries of Paris, Oxford, &c. Of this most valuable work I am fortunate in possessing three fine copies; one of which, uncommonly correct in the handwriting, was transcribed A. D. 1446. From this manuscript, which the learned Tychsen, in a letter from Rostock, entitles a Phænix Librorum, collated with the other two copies, a

"It is said that this village also belonged to Syria, one of the villages of the Ghoutah of Damascus; and in the book Mesalek ou Memalek it is thus related among the descriptions of various countries, that in the world of pleasantness and beauty there are four places most remarkable; one, the Soghd of Samarcand; another, the Ghoutah of Damascus; the third, Nahr Ailah\*, which is Basrah; and the fourth, Shaab Bouan; this is in Persia, one of the territories belonging to Shiraz. Now the place in which Mary nursed Jesus, was a village of the Ghoutah (of Damascus) situated on the summit of a rising ground," &c.

From the following passage of Abulfedat, it appears that Ebn Haukal must have been the author of that Mesalek

perfect and accurate text might be obtained; this, if correctly translated and illustrated from other Asiatick compositions, the Biblical records, the classicks of Greece and Rome, and the more modern productions of European writers, would form a complete body of Oriental History and Antiquities; since it comprehends not only the Persian and Arabian annals, but the most ancient traditions of the Jews, the Egyptians, and the Greeks.

<sup>\*</sup> I With two diacritical points under the second letter, for I Ablah with one. By a mistake also, of the transcriber, the word passah, in one copy of Tabari, is written one. Misr.

t Chorasm. p. 8.

Memalek alluded to in the preceding extract from Tabari's Chronicle.

سغد سهرقند وهواحد من نزهات الدنيا هي سغد سهرقند وغوطة دمشف و نهر الابله عند البصرة وشعب بوان بغارس قال بن حوقل و سغد سهرقند بهاورالنهر و هو انزه الاربع الهذكورات

"The Soghd of Samarcand is one of those places esteemed the most delightful in the world; these are the Soghd of Samarcand, the Ghoutah of Damascus, the Nahar al Ablah, or river Ablah\*, near Basrah, and Shaab Bouan in Persia; but Ebn Haukal says that the Soghd of Samarcand is the pleasantest of all the four places above enumerated."

It would be surprising to find a passage from any Oriental manuscript remain uncorrupted or unaltered through different translations. My copy of the Mesalek al Memalek (see p. 237.) gives this in the following words:

to the contract of the contrac

<sup>\*</sup> I have followed Graves, the translator of Abulfeda, in writing Ablah: but it is properly called Ubbullah, being thus accented تقويم البلدان — According to the ابلد Takouim al Boldan or Tables of Longitude and Latitude, by

## و ثويند كه در هه جهان خوشتر از سه جايكاه نيست يكي سغد سهرقند و يكي رود ايله وسه ديكر غوطه دمشق

"They say that in the whole world there is not any place "more delightful than these three; one, the Soghd of Samar-"cand; another, the Rud-i-Aileh (or Ablah); and thirdly, the Ghoutah of Damascus."

The reader will find in page 237 of this work, that EBN HAUKAL prefers the Soghd of Samarcand (as in Tabari's Chronicle, and Abulfeda) to the rival Tempes, and describes those points in which its superior beauty consists. Why the Shaab Bouan has been omitted, I cannot pretend to have discovered\*. The deplorable inaccuracy of Oriental transcribers, as well as translators, has been so often noticed, that it is unnecessary for me to dwell on the difficulties attending

MOHAMMED SADUK ISFAHANI, the Nahr Ubbullah is within four farsang of Basrah.

\* Similar omissions (though not so important) may be detected in other passages. EBN HAUKAL, as quoted by ABULFEDA, tells us, that the Hamyaritick inscription before mentioned in this Preface, was on the Gate of Kash at Samarcand.—Our Persian translator has omitted the name of the gate; but we find, in some places, that he has retained more of EBN HAUKAL'S particular descriptions than ABULFEDA.

any endeavour to reconcile the various readings, and to supply the deficiencies, or to correct the errors of manuscripts. The instances, however frequent, of incorrectness and variations which occur in the present work, do not by any means surprise me. After a close application to Eastern literature for nine or ten years, during which I have turned over some thousands of written volumes, and attentively collated passages in several hundreds, I no longer expect to find in Arabick, Persian, or Turkish manuscripts (the Koran always excepted), either accuracy of transcribing, fidelity of translation, or exactness of quotation. Thus, a heavy cloud of uncertainty and confusion still hangs on the Geography of Edrisi, notwithstanding the learned labours of Kurzmann and of HARTMANN, who notice the numerous defects of the printed editions, the variations of the manuscript copies, the different titles of the same book, the uncertain age and country of the author, &c.

Of EBN HAUKAL's work, had there been found a perfect copy in the original Arabick, it is most probable that the pleasure of offering this translation to the Publick would not have been reserved for me. "We must lament," says the ingenious Koehler\*, "that no better copy of the Mesalek al "Memalek† exists, than the manuscript preserved in the Library at Leyden, which is exceedingly imperfect and very badly written." It seems, indeed, the lot of Ebn Haukal's work, in whatsoever form it appears, to be censured for incorrectness and defects, by writers of different ages, and of different countries; for to the passage above quoted, we may add the following from Abulfeda:

كتاب ابن حوقل و هو مطول ذكر نيه صغات البلاد مستونيا غير انه الم يضبط الاسها وكذلك لم يكزر الاطوال و العروض فصار غالب ما ذكره مجهول لاسم و البقعية

"The book of EBN HAUKAL is a work of considerable "length, in which the different countries are described with "sufficient exactness. But neither are the names of places "marked by the proper points, nor are their longitudes or "latitudes expressed; this frequently occasions an uncer-"tainty respecting the places, proper names, &c."

<sup>\* &</sup>quot;EBN HAUKAL, de quo dolendum modo non integrius exemplum extare illo quod in Bibliotheca Leidensi asservatur, valde mutilum ac pessimè scriptum," &c. Proem. ad Abulfedæ Tabul. Syr. p. 11. Leips. 2d edition, 1786.

<sup>+</sup> See the Leyden Catalogue before quoted.

These are censures of the original Arabick. I must now bear testimony against the Persian transcripts which I have used.

Of the difficulties arising from an irregular combination of letters, the confusion of one word with another, and the total omission, in some lines, of the diacritical points, I should not complain, because habit and persevering attention have enabled me to surmount them in passages of general description, or sentences of common construction; but in the names of persons or of places never before seen or heard of, and which the context could not assist in deciphering, when the diacritical points were omitted, conjecture alone could supply them, or collation with a more perfect manuscript. The former I have seldom indulged, and the latter has enabled me, in several instances, to ascertain the true reading; and even the few names in which I have supplied the diacritical points from conjecture, are pointed out to the reader by a note, or otherwise.

Notwithstanding what I have just said, and although the most learned writers on Hebrew, Arabick, and Persian Literature, have made observations on the same subject, it may

perhaps, be necessary to demonstrate, by a particular example, the extraordinary influence of those diacritical points, which, as they are essential parts of letters, must not be confounded with the vowel points or accents.

One example will suffice—Let us suppose the three letters forming the name in Tibbet to be divested of their diacritical points, and thus written in The first character may be rendered, by the application of one point above, an N, thus, in of two points a T, in of three points a TH or S, i; if one point is placed under, it becomes a B in it two points, a Y in like manner the second character may be affected, and the third character may be, according to the addition of points, rendered a B, P, T, and TH, or S.

Thus, amidst the multiplicity of names which may be formed of those three characters, it would be almost impossible, without the aid of context, or previous consideration, to ascertain the true reading: and, to use the words of Golius, that most learned Orientalist, on a similar occasion, one must act the part of a diviner before he can perform that of an interpreter\*.

<sup>\*</sup> As the whole passage, in which Golius apologizes for the mistakes of Erpenius in his

Of the terms used in mensuration, or the computation of distances by time, I must here notice the extreme uncertainty which still pervades them, although many ingenious Orientalists have endeavoured to remove it.

We are sometimes informed that one place is distant from another one month's journey: the extent of this could be easily ascertained, were the number of miles or leagues in a day's journey (ایک روزه راه) exactly known; but we cannot expect precision in this computation, since much depends on the particular mode of travelling, the state of the roads, the nature of the country, and other circumstances. Equally vague and uncertain are the terms منزل merhileh and منزل menzil which occur in the following pages.

GRAVES, in his Preface to Abulfeda's Chorasmia, translates merhileh by statio, diæta, mansio. According to Edrisi's Geo-

translation of Elmakin, is much to my present purpose, I shall give it here. " Nam licet

<sup>&</sup>quot; Niloticus hunc Codicem Calamus exaraverit, nimium tamen festinantis incuria eundem

<sup>&</sup>quot; pessimè deformârat, crebra imprimis omissione orthographicæ punctuationis: quod quidem

<sup>&</sup>quot; vitium in metris præsertim et propriis nominibus commissum, dici haud potest quam omnia

<sup>&</sup>quot; luxet et incerta reddat: ita ut sæpenumerd vatem priùs agere debuerit quam interpretem

<sup>&</sup>quot; possit." Golii Præfat. ad Erpenii Hist. Saracen. Arab. Lat. folio.

graphy \*, the merhileh consisted of thirty miles (ميلا), but Abulfed considered it as various and undetermined. Both merhileh and menzil signify a stage or halting place, after a day's journey †.

of the parasang or farsang (غرسنگ) of Persia we can speak with greater certainty and accuracy, although it appears, from the Greek and Roman, as well as the native writers, that this measure was not always exactly ascertained, even among the Persians. Xenophon computes the pharsanga at thirty stadia; and Pliny informs us, that, like the schænos, it was a measure variously determined ‡.

Hamdallah Mustoofi, the celebrated Author of the Nozahet al Coloub §, prefaces his account of the roads and stages of Iran by some observations on the several measure-

<sup>·</sup> Clim. V. Sect. I.

<sup>†</sup> But the number of miles or farsangs in a day's journey is not ascertained; and we accordingly find mention in the following work of a short merhileh, and a long merhileh; perhaps thirty miles may be the average.

<sup>‡</sup> Persæ schænos et parasangas alii alia mensura determinant.

ه نوهت القلوب A most valuable work, frequently quoted by D'HERBELOT, who styles the author (κατ'εξοχην) " Le Geographe Persan."

ments in different provinces. The farsang or parasang (he says), in the time of the Caianians, or second dynasty of Persian sovereigns, contained, according to ancient writers, three miles of twelve thousand feet. According to Malek Shahi, the farsang of Khuarezm consisted of about fifteen thousand yards; (). In Azerbaijan, Armenia, and the neighbouring provinces, it contained only twelve thousand yards; while in the two Iraks, in Curdistan, Laristan, Khuzistan, Fars, Shebangareh, Diarbekre, &c. the farsang was reckoned to contain only six thousand yards; in other places it consisted of eight thousand, but may be generally computed at twelve thousand cubits, (i.i.). The following passage, however, from the Borhan Kattea seems to fix the measure with precision:

فُرسَنَکُ سبختم اول و ثالث بروزن سرچنک قدري باشد معین از راه و آن به قدار سه میل است و هر میلی چهار هزار کز که مجهوع فرسنک دوازده هزار کز باشد و طول هر کزي بقدر بیست و چهار انکشت دست باشد که بعرض در پهلوي هم کزارند و آن شش قبضه است یعني شش مشت

<sup>&</sup>quot;Farasang, with the vowel accent fatha over the first and third, equivalent (in rhyme or metre) to Sar-i-chang, is a certain fixed measure for roads, consisting of about three miles,

"each mile containing four thousand guz; so that the farsang altogether consists of twelve thousand guz: the length of each guz is equal to twenty-four fingers measured in breadth (sideways), and making six handfuls, or six measures of the clenched fist."

In another excellent Dictionary, the شف الغات Kashf al Loghat, we find the following article:

"Farasang, with the vowel accent fatha, and the Persian "letter gaf, three krouhs of ground. In Arabick they call it "farsakh."

The Skrouh, according to the Borhan Kattea,

سه هزار کز است و بعضي ثویند چهار هزار کز و زیادهٔ از این نیست

"consists of three thousand guz, or, as some say, of four thousand, but it does not exceed this number."

The guz (as above described) may be computed from twenty to twenty-four inches. Mr. Richardson\* informs us, that the parasang, or league, contains about eighteen thousand feet; and Captain Francklin†, whose computation I would adopt, makes it nearly equivalent to four English miles.

These and many other matters, which in the following work appear obscure or difficult, it was my intention, when I undertook this translation, to investigate with minute research, and to illustrate with ample explanations. On those subjects, also, which seemed of the most curious and interesting nature, I collected a variety of notices, and extracted from several other Oriental Manuscripts, and from the works of European Antiquaries, Historians and Travellers, every passage that could contribute information.

I endeavoured, by examining the most ancient traditions preserved in Persian records, to ascertain whether the celebrated Ruins of Istakhar, often mentioned in the course of this work, exhibit any monuments of the scriptural ψής. Ελυμαίς,

<sup>\*</sup> Arab. and Persian Diction. art. 500

<sup>+</sup> Tour to Persia, quarto edition, Calcutta, 1788, p. 17; Lond. edit. octavo, 1790, p. 41.

<sup>‡</sup> Feremiah, xlix.

Elymais \*: whether it was the Persepolis of classick history †, the palace of Darius; or whether, according to one most learned Orientalist ‡, an edifice of more recent date, constructed by the Arsacides. But so much did my inquiries on this subject exceed the limits of a note, that they formed, rather, a distinct essay.

The various Languages of Persia and other countries, noticed by Ebn Haukal, were also the subject of laborious research: through the modern Deri and Parsi, the ancient Pehlavi and Zend, I have traced every vestige that remains of the dialects used in Iran during the earliest ages §; and I have collected, rather as an Antiquary than an Etymologist, many hundred Greek and Persian words, of which the identity cannot be disputed, and must have originated from some other cause than accidental resemblance: that interchange of

<sup>\*</sup> Macc. Lib. I. cap. vi.

<sup>†</sup> Diodor. Sicul.-Arrian.-Quint. Curt. &c.

<sup>†</sup> Tychsen de Cuneatis Inscriptionibus Persepolitanis. Rostoch. 1798.

<sup>§</sup> In this research I have availed myself of the learned Burton's aid (see his "Veteris Linguæ Persicæ AEIYANA"), the more powerful assistance of Reland (see his Dissert. de Vet. ling. Pers. &c.), and that of Wahl (in his "Allgemeine Geschichte der Morgenlandischen Sprachen und Litteratur"); but I have had access to original sources unexplored by them.

nations and of people, to which Seneca \* alludes, must naturally have occasioned a confusion of languages; and the intermixture of Greek and Persian dialects would be a probable consequence of the Macedonian conquest.

Several pages, also, were filled with observations on EBN HAUKAL'S account of the Magi, or Fire-worshippers: one passage, which, for obvious reasons, I have translated into Latin, will be found to bear testimony in favour of Anquetil du Perron.

On another part of this volume I was induced to bestow some inquiry, since it serves to illustrate, and is itself confirmed by, a Rabbinical work of high reputation. I allude to EBN HAUKAL's description of the Land of Khozr; and to the Hebrew composition, entitled, כפר בוורי Sepher Cosri, written about the year 1140 of the Christian &ra, by ר'יהורה הלוי

<sup>\*</sup> Consolat. ad Helviam. cap. vi. "Videbis gentes populosque mutasse sedem. Quid sibi volunt in mediis Barbarorum regionibus Græcæ urbes? Quid inter Indos Persasque Macedonicus sermo? &c. Atheniensis in Asia turba est." I have already had occasion to quote these passages in the Preface to the "Oriental Collections."

Rabbi Iehudah the Levite, in honour of the Jewish monarch of that country \*.

From a multiplicity of Eastern traditions concerning the land of Yajouge and Majouge (or Gog and Magog), I collected whatever could illustrate that subject, over which a veil of obscurity still hangs, notwithstanding the endeavours of Bochart † and D'Herbelot ‡ to remove it. It is unnecessary to mention any other European writer, however ingenious, since, if not skilled in the languages of Asia, or not having better sources of information than those eminent Orientalists above named, all that he can offer is mere conjecture.

EBN HAUKAL's account of Spain afforded subject for many observations, and my remarks on the Pyramids of Egypt occupied several pages. The vestiges of Jewish and Christian establishments pointed out by our Author in various parts of the following Work, appeared worthy of being examined with

<sup>\*</sup> This work was published by the learned Buxtorf, with a Latin translation, at Basil, 1660, quarto; and in his Bibliotheca Rabbinica, p. 298 (Basil. duod. 1613), he eelebrates it as Liber multiplicis doctrinæ ac multæ laudis.

<sup>†</sup> Geograph. Sacr. Lib. III. cap. xiii.

<sup>‡</sup> Bibliot. Orient. article Iagiouge.

attention: and I took some trouble in comparing his account of many natural curiosities with the descriptions given us by travellers.

I found, however, that these illustrations, whether to be printed in the form of notes, or as an appendix, would retard considerably the publication of my book, and render it doubly expensive by the addition of so much as another volume of equal size would scarcely contain. I therefore resolved to content myself with offering to the Publick a mere translation of EBN HAUKAL's work, retaining what the Geographer and Critick will probably esteem the most essential part of the original, all names of places in the proper character; and so exactly have I followed the orthography of my manuscript, that in many pages the same word will be found spelt differently, and even erroneously \*. Some of the most obscure, difficult, or doubtful passages, I have remarked in short notes, or endeavoured to illustrate in the Appendix, where many are given in Persian.

<sup>\*</sup> Thus we find; in p. 48, طبرية Tiberiah and طبرية Tiberthah—in several places, Isfahan, Sfahan, Ispahan, &c. The Pyramids of Egypt (properly written اهرام) or اهرام Ahram or Elheraman) are styled, in page 33, هوماري Houman or الهوماري

The chief obscurity, as well as importance, consists in the proper names. From my accuracy, therefore, in observing the original orthography of these, every advantage which could result from a perusal of the manuscript is presented to the reader; for the passages merely descriptive or narrative contain few difficulties, and these few are noticed.

The illustrations and notes above mentioned, as I have reason to hope that the time and labour spent in collecting them were not employed in vain, shall soon be offered to the They will form part of a Work in which I propose to examine the Geographical System of the Asiaticks-to extract, from a multiplicity of Arabick and Persian Authors, their descriptions of Countries and Cities, Rivers, Mountains, Seas, Islands, &c.—to give exact imitations of many original Maps preserved in rare and curious manuscripts; and to inquire how far the Geographers of Asia agree with those of ancient Greece and Rome, and with modern Europeans. I shall collect all the traditions that can illustrate local History and Antiquities; and construct Maps, according to the best authorities, not only of the Asiatick regions, but of Africa and Europe, as described by Eastern writers \*.

<sup>\*</sup> Besides the Geographical Treatises of Abulfeda, Edrisi and others, well known to the

In preparing for publication the Geography of Ebn Hau-Kal, had I solicited, I would most probably have received, assistance from many learned friends; and I should, in this place, with equal pride and pleasure, have followed the example of those writers who appropriate a department of their Prefaces to a publick acknowledgment of their numerous obligations.

But on this subject I shall not long detain the reader; for

publick, I have used, in compiling materials for this Work, a variety of Oriental Manuscripts but little known in Europe. Among these are the هفت اقلبي Heft Aklim, or Seven Climates, by Emir Rauzi; the شبرازنامع Shiraz Nameh, by Sheikh Zarkoub; the نزهت الغاوب Nozhat al Coloub of Hamdallah Mustoufi, so often quoted by D'Herbelot; the عجابب البلداري Ajaieb al Boldan, or "Wonders of Regions; the Tahkik al Irab, a Geographical Dictionary, by Mohammed Saduk Isfahani; the تحفت العراقبي Tohfut al Irakein, or Poetical Description of the two Iraks, Arabian and Persian provinces, by the celebrated Khakani; the ججابب الغرايب Ajaieb al Gheraieb; the صور الاقالبم Sour al A-عجايب المخلوقات Sour al Akalim; the سبرالبلاد Seir al Belad; the Geographical Index at the end of Mirkhond's Rozet al Sefa, &c. These, with the assistance of EBN HAUKAL'S work, have enabled me to construct a Map of Persia and the adjacent provinces, on so large a scale as to admit a multiplicity of names not found in any other. It comprehends (on a sheet measuring six feet by five) nearly the same extent as Mr. Wahl's celebrated Map, prefixed to his: " Altes und Neues Vorder und Middel Asien;" and the names of places are written, noti only in European characters, but respectively in Arabick, Persian, Armenian, &c.

my debt of gratitude is single. To the Provost and Fellows of Eton College I am indebted, not only for frequent opportunities of collating their manuscript with my own, but for the most liberal hospitality and the most polite attention. Through their indulgence I have been enabled to supply some deficiencies, and correct several errors, which must otherwise have disfigured this translation: whatever imperfections still remain, would probably have been removed by the collation of a third copy with the two which I have used. A third copy, however, I sought in vain; although, from information, communicated by an ingenious friend, I have reason to believe that Ebn HAUKAL's work is among the manuscripts belonging to a certain learned Society: but I must regret that it is not found in any other library of this metropolis to which I have been admitted. Such as it is, I am not without hopes that this work will prove acceptable to the Orientalist, the Antiquary, and the Geographer. If their approbation be withheld, I shall acknowledge that I have toiled in vain; for the result of my former labours has taught me to expect no other recompense than praise, and the hopes of substantial profit have been extinguished by successive disappointments.

### CONTENTS.

								P	age
Introduction	-	-	-	-	-	-	-	_	1
The Author's Design, and the P	lan c	of his	$\mathbf{w}_{0}$	rk	-	-	-	-	2
General Outlines of the Countri	es he	e pro	pose	s to	desc	ribe		-	5
Description of the Seas	-	-	-	-	-	-	-	-	6
Of the Sea of Roum, or the Med	iterr	anea	n, aı	id of	ther	matt	ers	-	7
Yajouge and Majouge, Cheen,	Afric	ca, (	Caspi	an S	ea,	Fran	ks	-	8
Cheen, Maweralnahr, Nubians,	Con	stan	tino	ple,	Can	ouje,	Sik	<b>:-</b>	
lab, Yajouge	-	-	-	-	-	-	-	-	9
Tibet, Rous, Jews turned into N	Ionk	ies	-	-	-	-	-	-	10
Dejleh, or Tigris, Yemen, Oma	n	-	-	-	-	-	-	-	11
Of Bajeh, Abyssinia, and Nubia	ι -	-	-	-	-	-	-	-	13
Of Magreb (or the West) Par	t of	Afr	ica,	its :	Dista	ance	s an	d	
Stages	~	<b>-</b> ·	-	-	-	-	-	-	16
Andalus, or Part of Spain -	-	-	-	-	-	-	-	-	18
Account of Egypt	-	-	-	-	-	-	-	-	29
Sham or Syria	-	-	-	-	-	-	-	-	37
Distances of Places in Sham and	l Jez	ireh		-	- ,	-	-	-	47
Mediterranean Sea	-	-		-	-	-	-	-	51
Jezireh, or Mesopotamia -	-	-	-	-	-	-	-	-	54
Distances of Places in Jezireh	-	-	-	-	-	-	-	-	<b>55</b>
Towns and Districts of Jezireh	-	-	-	-	4	-	-	-	55
Description of Diar Modhar	-	-	-	-	-	-	-	-	58
Irak Arabi	-	-	-	-	-	-	-	-	61
Cities and Towns of Irak Arabi		-	-	-	-	-	-	-	63
Province of Khuzistan -	-	-	-	-	-	-	-	-	72
	_								

### CONTENTS.

	F	Page
Description of Pars, or Farsistan	-	81
The Kourehs of Pars	-	82
Joums of the Curds	-	83
Rivers of Pars	-	84
Lakes of Pars	-	84
Fire-temples	-	85
Districts of the Koureh of Istakhar	-	86
Ardeshir Koureh	-	87
Ardeshir Khereh	-	88
Account of the Territories of Darabgird	-	89
Koureh Shapour	-	89
Koureh Arghan	-	90
Account of the Zems	-	92
Of the Fortresses and Castles of Pars, and Fire-temples of Pa	rs	95
Rivers of Pars	- `	96
Lakes of Pars	-	98
Great Cities and remarkable Edifices	-	100
Koureh of Shapour	-	103
Koureh of Darabjird	-	104
Distances of Places in Pars	- '	105
Road from Shiraz to Jenabah	-	106
Road from Shiraz to Sirgan	-	107
Road from Shiraz to Kattah	-	108
Road from Shiraz to Isfahan	-	109
Road from Shiraz to Arjan	-	110
Stages and Distances between the principal Towns of Pars	-	111
Of the Water, Climate, and Soil of Pars '	-	112
Of the Persons, Manners, Languages, Religions, and chi	ief	
Families of the People of Pars	-	114
Account of the most extraordinary Edifices in Pars, and oth	er	
Curiosities	-	128
Commodities and Productions of Pars	-	132
Money, Weights, and Measures of the People of Pars -	-	134
The Gates of Wealth, or the Manner of raising the Revenue	-	136
Of the Province of Kirman	-	138

CONTENTS	S.					X	XXV
	/					I	Page
Mountains, Inhabitants, aud chief Citie	s of	Ki	rman		-	-1	140
Distances of Places in Kirman	-	_	_	-	-	- 1	144
Of the Country of Sind, and Part of Hi	ind	-	-	-	-	_	146
The Cities and Towns	-	-	-	-	-	-	147
Distances of Places in Sind	-	-	_	-	_	_	153
Rivers of Sind	-	-	-	-	-	-	155
Description of Armenia, Aran, and Azer	baija	an	_	-	1-1	-	156
Rivers and Lakes of those Countries, an	d ot	her	matte	ers	-	-	161
Distances of Places	-	-	-	-	- <b>-</b>	- 1	163
Description of Kouhestan, or Irak Ajem	i	-	-'	-	-	-	165
Road from Hamadan to Deinour -	-	-	. '-	-	-	- 1	167
Cities and Towns in Irak Ajemi -	-17	-	-	-		-	168
Provinces of Deilman and Taberistan	^ <b>-</b>	-	-	-	-	-	174
Stages and Distances	-	_	-	1-	-	-	180
Road from Rey to Khorasan	-	-	-	-	-	-	181
From Taberistan to Gurkan	-	_	_ 0	-	-	-	182
From Amol to Deilem	-	-	_	-	-	-	183
Of the Sea of Khozr, or the Caspian	-	-	-	-	-	-	183
Roads and Stages of Khozr	-	_	_	-	_	-	191
Deserts between Pars and Khorasan -	-	-	- ,	-	-	_	192
Route from Rey to Isfahan	-	_	_	_	-	_	195
From Mabein to Khorasan	-	-	-	_	_	-	196
Road of Shour	-	<u>-</u>	-	-	-	_	197
Road of Ravan '	_	_	-	-	_	_	198
Road of Khebeis	-		-	-	-	-	199
Stages and Distances from Yezd to Kho	rasaı	n.	-	-	_	-	200
The New Road	-	-	-	-	-	-	202
Account of Seiestan, or Sejestan -	-	_	-	-	-	_	203
Rivers of Sejestan	-	-	-	-	-	-	205
Distances and Stages	-	-	-	-	-	-	209
Road from Sejestan to Bost	-	_	-	-		_	209
From Bost to Ghizni	-			_	_	_	210
From Sejestan, by the Desert	-	-	-	-	-	-	211
Road from Sejestan to Kirman and Fars	-	`	-	-	_	_	211
Account of the Province of Khorasan	-	•	-	-	-	-	219

, the

#### xxxvi

#### CONTENTS.


	Page
Roads and Stages of Khorasan	- 227
	- 230
	- 230
Distances and Roads of the Towns in Kuhestan	- 231
Account of Maweralnahr, or Transoxania	- 239
City of Kash	- 259
City of Naksheb	- 260
Setroushteh	- 26
Road from the River Jihoun to Ferghaneh	- 273
Distances of Stages on the Road of Chaje	- 274
Road from Samarcand to Balkh	- 273
Distances and Routes of the principal Cities of Maweralnahr,	27
Distances and Stages of Termed and Cheghanian	- 27
Distances and Routes of the Towns of Bokhara	- 27
Distances and Stages of the Towns of Soghd and Samarcand	- 27

# كتاب مسالك و مهالك تصنيف ابن حوثل

## THE ORIENTAL GEOGRAPHY

OF

### EBN HAUKAL.



In the name of God, the Clement, the Merciful!

Praise be to God, the origin of all good! and may the blessing of God be on Mohammed, the Prince of Prophets! Thus says the author of the work: "My design, in the composition of this book, is to describe the various climates and regions of the face of the earth, comprised within the circle of *Islam*, or Mohammedanism, and their several divisions, in such a manner that every remarkable place belonging to each region shall be noticed, and all the boundaries and territories depending on them, their districts, cities, mountains, rivers, lakes, and deserts."

But as the particular details of all these seemed unnecessarily prolix, they are here compressed within a small compass; and in the present volume, which is entitled *Mesalek u Memalek*, our plan is to describe, and to delineate on maps, the various seas or oceans which surround the land, the inhabited and the desert islands, and every climate and region of the earth; affixing the name of each, so that it may be known in the maps; and confining ourselves to those countries which are the seat of *Islam*, and the residence of true believers.

We begin with Arabia, because the Temple of the Lord is situated there, and the holy Kaaba\* is the Navel of the World; and Mecca is styled, in the sacred writings, "the Parent City," or "the Mother of Towns†. Then we proceed to describe the مرياي پارس Deryai-Pars, or Persian Sea, which bounds a portion of Arabia: then we speak of the western countries, or Zemeen-i-Magreb (part of Africa); then we describe the land of Egypt, معنى Misr; then Syria, أهما Sham; then the province of مرياي Deryai Roum, or Mediterranean Ocean; then the province of عرات عرب Jezireh, Mesopotamia; then عرات عرب Arabi; then خوزستان Khuzistan, Susiana; then بالمعنى المعنى المعنى

<sup>\*</sup> The square Temple at Mecca; built, according to Mohammedan tradition, by Abraham.

t Omm'al kura. الم الغري

Hindoostan, and such towns of these as contain Mussulman inhabitants: then we describe افر باینان Azerbaigan, and its territories; then کوهستان Deilman; then the دیای خزر Deryai Khozr, or Caspian Sea, and the various nations surrounding it; then the deserts between خراسان Seiestan; then Khorasan and Fars; then the province of سیستان Seiestan; then Khorasan and صاورالنه Maweralnahr, or Transoxania.

(Here, in the original manuscript, a blank page occurs, on which was to have been delineated a general Map of the World, or the Eastern Hemisphere.)

The author of this work informs us, that such is the form of the earth, its various parts, inhabited and uninhabited. We have divided it into empires or states, سلم memalek: and the signification of this word is بالد kingdoms; in the singular, memleket, one kingdom or state. Of all the regions of this earth, none is more populous, cultivated, or flourishing, than the empire of الراب Iran, or Persia; the chief glory of which, in former times, was بالد Babel (Babylon.) This is the country of بالرس Pars: and the extent of this empire, in the time of the ancient Persians, is well known; but the Mussulmans have since

possessed themselves of the countries above enumerated; such as Misr, مصر Misr, Sham, Syria; and شام Misr, Egypt; and اندلس Andalus, Andalusia or Spain; and Magreb, the west (part of Africa), and part of Hindoostan; - and the territories of منصوره Mansoureh, as far as ملتان Multan ; and کابلستان Kabulistan; and the borders of کابلستان Tokharestan; and of چين Cheen, China or Tartary; and Maweralnahr, or Transoxania. The author says, that he reckons, as belonging to روم Roum, the borders of سفالاب Siklab, Sclavonia; of سرير Rous, Russia, الان Serir, and الان Allan, and Armen, Armenia, where the Christian religion is professed; and he places, as belonging to Hindoostan, سند Sind, and Cashmere, and part of تبت Tibet. "As for the land of blacks, in the west (Africa), and the زنگيان Zingians, Æthiopians, and such tribes (says the author), I make but slight mention of them in this book; because, naturally loving wisdom, ingenuity, religion, justice, and regular government, how could I notice such people as those, or exalt them by inserting an account of their countries? Yet one race of them has some degree of civilization and religious observance, the نوبيان Nubians, and حبشيان Habbeshians, Abbyssinians: the reason of this is, their vicinity to the other more polished countries; thus نوبه Nubia and حبشه Habbesheh, Abyssinia, are situated on the borders of the درياي قلزم Deryai Kolzum, the Sea of Kolzum, or Red Sea. Nothing farther can be said in their favour,"

The region of *Islam* is superior to the others, because it is more extensive; from south to north, and from the western bay or gulph, connected with the ocean, to the borders of جين ماجين المحين ا

On the east of the land of Islam are the regions of Hindoostan and the دوم Persian Sea; to the west lie دوم Persian Sea; to the west lie دوم Serir, and العن Serir, and العن Serir, and سنالاب Rous, and الغن Bulgar, and بنغال Bulgar, and بنغال Turkestan. The land of Islam has to the north the empire of بنا Cheen, and its various territories from the borders of Turkestan; and to the south the Persian Sea, and the region of سند Sind. The Ocean bounds it to the west and to the south.

### ذكر درياها

#### Description of the Seas.

The chief Seas are the درياي پارس Persian, and the Sea of Roum, or the Mediterranean, which are nearly opposite: both join the great ocean. The Persian Sea is more extensive in length and breadth, reaching to the land of يا Cheen, and to the عنان Sea of Kolzum. From Kolzum to Cheen, in a streight line, is a distance of about two hundred menzil\*; and from Kolzum to عانات Irak, by the way of the desert, is a journey of two months. From the فرغانه Jihoun, or Oxus, to the extreme boundary of Islam, on the borders of فرغانه Ferghanah, is above twenty merhileh\*; and, from those places to the coast of Cheen, is a very tedious way, because in these seas are various windings and turnings.

\* See the Preface.

# ذكر دريا روم وغيرة

Of the Sea of Roum, or the Mediterranean, and other matters.

This sea comes from the ocean, and extends from that narrow bay, or pass, between the west (Africa), and the land of live and alus, Spain, to the coast of sham, Syria, a distance of seven months journey. This sea is of a more regular and even outline than the Persian; for, after you pass the mouth of that bay before mentioned (Gibraltar), it is protracted in one line to the end.

Egypt to the extremity of the west مغرب Magreb, is a distance of an hundred and eighty merhileh. From the extremity of the east to that of the west, is near four hundred merhileh. From Roum, one comes to شاه Sham (Syria) in the course of sixty merhileh. From Sham to معرب Egypt is thirty merhileh. The distance of the journey between the land of will sixty. Yajouge and باجوب Bulgar, and the country of باجوب Siklab, is about four hundred merhileh; and from Siklab to Roum, to the borders of Sham, sixty merhileh. From Roum to the extreme boundary of the نصيب نوبيان land of the Nubians, about eighty merhileh.

Between Lagiouge and Majouge, and the northern ocean, and between the deserts of the Blacks and the other limits of the ocean, all is desolate and waste, without any buildings. I know not what are the roads or stages of those two deserts which are on the coasts of the ocean, because it is impossible to travel in them on account of the excessive heat, which hinders the building of houses, or the residing there. Thus, also, in the south, no animal can exist, so excessive is the heat, nor any person dwell there. But between and the west with all is inhabited, and the ground cultivated, and the ocean surrounds the land like a collar or necklace.

From this ocean proceed the درياي فارس Deryai Fars, Persian Sea or Gulph, and كرياي فارس Deryai Roum, Mediterranean, but not the كرياي خزر Deryai Khozr, or Caspian Sea. If any person wish to make a circuit round this sea, he must set out from Khozr, and proceed through the land of كرياي Deilman, and كرياي خور Deilman, and خريات Baristan, and خريات Siah Kouh, or the Black Mountain, thus come back to the place from which he had set out, as nothing would impede him but the river which falls into the Caspian Sea.

The Franks, in general, we speak of as belonging to Roum (Europe), because they have the same religion and king, though speaking various dialects.

The empire of cheen extends, in length, a distance of four months journey; and in breadth, three. And when one comes from the mouth of the bay or gulph to the land of Mussulmans, the borders of ماورا لنهر Mauweralnahr, Transoxania, it is a journey of three months. And when one comes from the east, and wishes to proceed to the west, by the land of the غرغز Nubians, and the land of خرخيز Khurkhiz, and of Ghurghez, and by کیباک Kaimak to the sea, it is a journey of about four months. In the regions of Cheen there are various dialects: but all تركستان Turkestan, and غرغز Ghurghez, and Kaimak, and خرخين Kaimak, and کيباک Kaimak خرنه Ghurneh, and غرنه Khurnjiah; the people of all these have the same language, and are of one kind. The chief place of the empire of Cheen is called حيدان Humdan, as Costantineh, Constantinople, is of Europe, or يغداد Bagdad, of the land of Islam, or zie Canouge, of Hindoostan; but the land of Turk, زمین ترک is separately situated. خخ Ghuz is the boundary of it from خبر Khozr to کیباک Kaimak, and to Bulgar, and the borders of the خرجيه land of Mussulmans from المالي Gurkan to باراب Barab, and to سنجاب Senjab.

When you pass from the territories of Kaimak, then it is the land of خدر Khederje, lying to the north, between خدر and and خدن Khurkhiz, and behind سفلاب Siklab; and the land of ياجوج Yajouge is situated in the north, when you turn from

Siklab, and pass the bounds of Kaimak; but the extent of Yajouge, and the number of its inhabitants, are known to God Almighty alone. There is a place of Khurkhiz, situated between Ghuz, and Kaimak, and the ocean, and the land of Khederje. The country of Tibet is situated between Khurkhiz and the empire of Cheen. Cheen lies between the sea and the land of Ghuz and Tibet; and Cheen itself constitutes this climate (or division); but the other parts of Tibet were annexed to it, as in Europe the lesser places depend on Constantinople, and in the region of Islam on Iran, which is the land of Babel.

Of بانغار Siklab, the extent is about two months journey; Bulgar is a small town, which has not many territories, and for that reason the places belonging to it have been well known. The Rous are a people between whom and Bulgar is a tribe of تركان Turks; in one place here some fishermen reside, and there are a few date trees, as far as تاران Saran, and الله Cheilak, and opposite the mountains to الله Ableh is a small town, well inhabited, with a little tilled and cultivated land. "In that place were some Jews; those to "whom it was forbidden to hunt on the Sabbath (or Sunday): "and God transformed them, and caused them to become "monkies\*.

<sup>\*</sup> و انجأ جهودان باشند انان که صبد روز شنبه برایشان حرام شد و خدایه ایشان مسخ کرد و بوزینه کردانید

As for مداین Madaein, and its territories, as far as يبرن Yemen (Arabia Felix), and to عبان Oman, and ابتحرین Bahrein, (islands in the Persian Gulph), as far as عبادان Abadan; of all these we describe the roads as belonging to Arabia: but Abadan is a small fort or castle, inhabited, on the sea-coast, and the waters of the dead Dejleh (or Tigris) come up there. This is a rebat, or station, where sentinels used to be placed, that they might watch the נכוי טני robbers of the sea, or pirates. The river open Dejleh, or Tigris, passes here; and thence we come by the sea-shore to ماهي رويان Mahi-rouian, on the borders of Pars, or Persia. On this journey it is necessary in most of the places to go by water; because the river of خوزستان Khuzistan winds about دورف Daurak, and flows to Hysn Mohdi, and clowing Ramnan, and then falls into the sea at ماهى رويان Mahi-rouian; and this Mahi-rouian is a small town, well-inhabited, and pleasant, the port for ارغان Arghan, or the pass to it. Then we come to winir, which is larger than Mahi-rouian; and this Sinir is the port of all Pars or Farsistan. From thence the sea-shore winds on to Bijerm. Between Jenabeh and Bijerm, there are groves, and meadows, and villages; and the air becomes very warm here. From this you proceed to سيراف Siraf, one of the most ample harbours in all one of the از اعیان شهرهای فارس siraf is a large town eyes of the towns of Fars. Here there is not any husbandry or cultivation of ground; and they bring water from a distance.

Passing from this along the shore, by places where there are hills and deserts, you come to the Alysn ebn omarreh. This is a very strong castle: in all Pars there is not any fort more strong, or in better condition; and it is thought that there is an allusion to the lords of this castle in that passage of the Koran, where it is said,

"And there was, behind them, a king who forcibly seized on every (sound) ship\*.

From this place you proceed to هرصوز Hormuz, which is the port of المان Kirman. Hormuz is a well-inhabited and flourishing city: it abounds in dates, and the air is exceedingly warm. From this you go to المين Daibul, where there are merchants, who trade in all places. This is the port of the land of المن Sind: and Sind is the same as المنان Mansureh; and the region of المين Lattian, as far as المين المان المنان المنان

<sup>\*</sup> Koran, مرت الكهن Chapter of the Cavern. This king, according to some Mohammedan commentators, reigned in Oman. See Sale's Koran, Chap. xviii.—Pococke's Specim. Histor. Arab. p. 42. &c.

### ذكر بجه و حبش و نوبه

Of Bajeh, and Abyssinia, and Nubia.

Kolzum, on the west of the sea (the Red Sea), the dry deserts stretch very far, to the land of عجن Bajeh. The inhabitants of Bajeh are blacker than the Abbyssinians, like the Arabs\*; and they have not either cities, villages, nor cultivated land---nothing but what they bring from Yemen, Abbyssinia, Egypt, or the land of the Greeks

This country (Bajeh) is situated between Abbyssinia, the land of in the sea-coast, which they call in the land of about ten merhileh. Among these mines is a place called allami, situated on a level ground. There are not in any quarter of the world such gold mines as these. In Bajeh they worship idols, or any thing that seems pleasing to their eyes. Those who immediately border on the land of Abbyssinia are Christians, and of the same complexion as Arabians.

<sup>\*</sup> Probably it should have been "Blacker than the Arabs, and like the Abbyssinians."

<sup>†</sup> This word is so equivocally written in the MSS. that it may be Assab, &c.

On the sea-coast there is a place called Zeilaa, which is the port for those who go to Yemen and Hejaz. Then begin the deserts of Nubia. The Nubians are Christians; and their country is wider than that of the Abyssinians; and "the Ægyptian Nile passes through their territories, and goes on to the land of the Zingians (Æthiopia); and one cannot proceed beyond that \*."

The sea continues to the land of its Zingbar, Æthiopia, opposite where it departs from the regions of Islam. Æthiopia is a dry country, with few buildings, and very little cultivated ground. The leopard skins, and other spotted skins which are brought into Yemen, come from this place. The inhabitants are at war with the Mussulmans. There is in Zingbar a race of white people, who bring from other places articles of food and clothing. This country produces little: the inhabitants are not much inclined to the cultivation of arts or sciences.

So far we have spoken of those countries bordering on the Persian Sea: Now we proceed to describe the regions of the West.

<sup>\*</sup> نبل مصربان بناحبت ایشان کذرد و بزنکبان رسد و بعد از لن نتوان رفتن \*
The last sentence (which seems obscure) is literally, "and after that it is impossible to go on."

### ذكر ديار مغرب

Of Magreb (the West), or part of Africa.

This western region is situated along the دریاي روم Mediterranean Sea, and is divided into two parts---one, the eastern ---the other, western. To the eastern division belong برقه Bar-kah, and برقه Tahouth, and ملنجه Tahouth, and تاهوث Sus, and تاهوث Zouilah; and all on the sea. The western division extends to اندلس Andalus.

The sea, to the east, reaches as far as Egypt. From Egypt we proceed to مهم Mohediah, and جزيره بني ربهي Jezireh Beni Rebehi (or جزيره بني Basireh, and اربله Sus, where are deserts without any sort of habitations. To the south of these places is sand.

(Map of the West.)

Alhakem ben Hesham ben Abdarrahman ben Moawiyah ben Hesham ben Abdalmulk ben Merwan ben Alhakm\*. The first of those who passed over to Indalus was Abdarrahman ben Moawiyah; he conquered it in the beginning of the reign of the sons of Abbas (Abbasides); and the government of it remains still in his family.

Magreb (the west) or Africa, is chiefly remarkable for the black slaves: it is the land of blacks. The white slaves come from the quarter of Andalus; and damsels of great value, such as are sold for one thousand dinars or more; and mules fit for the saddle; and the coarse woollen stuff, called نبخ مغربي Nemed Magrebi; and coral, and ambergris, and gold, and honey, and silk, and seal-skins.

## ذكر مسافات ديار مغرب

The Distances and Stages of Magreb, or part of Africa.

FROM برقه Misr to برقه Barkah, twenty merhileh; from Barkah to طرابلس Trablis (Tripoli), twenty merhileh; from Trablis to شطيف Kirouan and شطيف Shatif, sixteen merhileh;

<sup>\*</sup> الحاكم بن هشام بن عبد الرحمن بن معاوية بن هشام بن عبد الملك بن مروان بن الحكم

from Shatif to تاهوت Tahouth, twenty merhileh; from Tahouth to منوس اقصى Fas (Fez), fifty merhileh; from Fas to منوس اقصى Sus-aksi, or Sus the boundary, near thirty merhileh; from Kirouan to Sus-aksi, about one hundred and sixteen merhileh. The whole distance from Misr to the boundary of the eastern division of the west, on the Mediterranean Sea, is about six months journey.

From Kirouan to فريك Zouilah, is a journey of one month; from Kirouan to Mohadieh, two days journey; from Kirouan to the town of مراه المعالى المعالى

<sup>\*</sup> This name is so equivocally written in the MSS. that it may be Lules, Tules, Boules, Nules, &c. or Boutes, Nubes, Tunis, &c.

## ذكر ديار اندلس

### Of Andalus, or part of Spain.

From قرطبه Cortubah (which is the chief town of Andalus) to سبليه Sebiliah, is a journey of three merhileh; from Cortubah to سرفصه Sarfassah or Sarkassah, five days journey; and to بطيله Batilah, thirteen days journey; from Batilah to ارده Ardah, four merhileh; from Cortubah to www. Mekiah, three or four days journey; from Cortubah to قوريه Kourieh, twelve days journey; from Kourieh to ماركه Mardah, four days journey; from Kourieh to ماركه Nahiah, six days journey; from Cortubah to طليطية Toletiah, six days journey; from Toletiah to وادي الحيار Wadi al hejar, two days journey; from ماجيه Mahiah, or ماجه Majeh, to سيرين Sirin, twelve days journey; and to the extremity of the district of Sirin, کوره سیږین five days: from Cortubah to Fahas-alilout, or Kahas-alilout, to the town called غانق Ghafek, one day's journey; from Fahas-alilout to خرنوبه Bilbilah, four days journey; from Cortubah to فرنوبه Fernouiah (or قزنویغه Kornouifah), in the west, four days journey. ارده Sebiliah, on the road to سبلیه Sebiliah, on the road to Mardah; from Farmouiah (or قرمو ره Carmourah), to Sebiliah,

twelve days journey; from مالقه Asijeh\* to مالقه Malaca, near ten days journey; and from Malaca to the Jezireh, الجزيره Aljezireh, of the كوه طارق Mount-Tarek (Gibraltar), four days journey; from Cortubah to ماسه Melisah, twelve days; from طرسوسته Tarsousah to Melisah, twelve days journey.

(Here is a sudden transition to the African coast, not marked in the original Manuscript by any Division, or Head of a new Section.)

Barkah is a town of a middling size, neither great nor small, with an improved and well-inhabited neighbourhood, all about which, on every side, is the desert wherein the بربريان Barbarians reside. A Collector of Revenues, or Tax-gatherer, used to come here annually from Egypt, until the time that Abdallah assumed the government of the West.

افریقیه Trabolis belongs to the region of طرابلس Africa.' It is a town built of stone, on the coast of the Mediterranean Sea, and a very strong place.

مركيه Mahadiah is a small town, which was built by Abdallah

<sup>\*</sup> Probably for Institute, as the name of Seville is sometimes written.

when he conquered the West: he gave it this name after him-self\*. It is situated on the sea coast. From قيروان Kirouan to this place is a journey of two days.

derical is a small town, which produces deadly scorpions, like those of Leshkur†; and here, out in the sea, coral is found, such as no other part of the world affords.

The جزيره بني ربي Jezireh Beni Rebehi is a populous and well-supplied town, inhabited by the بربر Berbers. Bakour is a considerable town on the sea-coast, well-inhabited and strong. Basireh is also a large town, and well-supplied, situated opposite جنال طارف Jezireh, or the place which they call جبال طارف Jebal-tarek, Gibraltar. Between this place (Basireh) and Jezireh, the breadth of the sea is twelve farsang ‡.

اربله Arbilah is a large town on the sea-side: Arbilah and Basireh belong to the district of علنجه Tanjiah, Tangiers.--- سوس اقصي Sus-aski is a considerable and fertile district, inhabited by بربریان Berbers. طنجه Tanjiah is an extensive district,

<sup>\*</sup> This founder of the Fatemite Dynasty assumed the title of *Mehedi*, or Director of the Faithful; and began to reign Anno Hegiræ 296, (Anno Domini 908.)

<sup>†</sup> شهر لشكر The town of Leshkur, or Asker Mokrem, in the province of Khuzistan, in Persia;—a considerable city of the third climate—according to the Nozhat al Coloub, از همه ولابت خوزستاری خوشهواتر و اما در او عقارب بسبار است

<sup>&</sup>quot;Of more salubrious air than any other place in Khuzistan, but abounding in scorpions."

<sup>‡</sup> On the subject of this, and other measures, see the Preface.

in which are cities, villages, and deserts on the borders of بربر Berber, Barbary. The capital of this country is فاس Fas, Fez, in which resides ياليحي فاطبي Iahia the Fatemite; for عبدالله فاطبي Abdallah the Fatemite has not yet conquered that place\*.

Bakour, and Jezireh Beni Rebehi, which we have before mentioned, and about ten other towns in the vicinity of Tahouth, are considerable. تاهوت Tahouth is the chief: it is a large town, well inhabited and supplied. The inhabitants practise agriculture:---they have been conquered by a people called باصنا Basna.

to the territories of Tahouth. One cannot enter Sejelmasah but by the way of the desert, which the sand renders difficult. This town is situated near the gold mines, between them and the land of the Blacks, and the land of the Blacks, and the land of the most pure and excellent gold; but it is difficult to work them, and the way to them is dangerous and troublesome. They say that the district of Tahouth is reckoned as belonging to liquid.

<sup>\*</sup> The Fatemite Dynasty commenced in the year of the Hegira 296, (A. D. 908,) and lasted 172 years.---See D'HERBELOT, Art. Fathemiah.

Shateif, is a considerable town, and well-inhabited, between Tahouth and تيروان Kirouan. The inhabitants are a tribe of Berbers, and called كناهه Kenamah. Abdallah has subdued them; and Abu-Abdallah, who was a servant of Abdallah, resides among them, and governs them.

Eirouan is the largest of all the towns. The tribes of Magreb all resided there; and it was their chief place until the decline of their government, when Abu-Abdallah came forth, and conquered them; since which time Abdallah dwelt at Kirouan, until he built the town of مركب Mohediah on the seacoast, and removed to that place.

belonging to it: it is situated near the country of the Blacks. This land of the Blacks is a very extensive region, but extremely dry. In the mountains of it are to be found all the fruits which the Mohammedan world produces; but they do not eat of them; they have other fruits and natural productions for their food. Their skins are of a finer and deeper blackness than that of any other blacks, whither Abeshis, Abyssinians, or Lingians, Ethiopians. And their country is more extensive than that of any other nation of Blacks: it is situated on the coast of the ocean to the south: to the north they have deserts which extend towards the deserts of Egypt: from behind

reaches to near the Nubians; then to the desert in the vicinity of Zingbar. Whatsoever they get, comes to them from the western side, because of the difficulty of entering their country from any other quarter.

Now we proceed to speak of the West, and begin with an account of اندلس Andalus, or Spain. Andalus is an extensive and considerable country, with many large and flourishing cities, the chief of which is called قرطبه Cortubah (Cordova), situated in the midst of the country. The ocean is on one side of Andalus, and the درياي روم Sea of Roum (the Mediterranean) on the other, as far as the زمين فونک Land of the Franks (France.) The first of the cities is سريين Serin; then حسينيه Husiniah, Medounah, Sido- سدونه Asebiliah (or Sebilah, Seville), سدونه Sedounah, Sidonia, مولسه Malaca, to the country of مولسه Moulsah, and to باریس Tartousah; where there is طرطوسه Tolsah, and طلسه Baris, a town on the sea-side. Thence along the sea, belongs to the land of the Franks; and on the dry side belongs to the country of علجكس Aljekes. This country is inhabited by a race of Christians, and as far as the land of miscounes belongs to the Christians, as likewise the territories of والقاري Jalekan. There are two boundaries to Andalus; one, the land of the Infidels (or Christians); the other, the sea: and all those towns which we have spoken of, as being situated on the sea-coast, are considerable places, and well-inhabited.

Andalus is now in the hands of the بني اميد Beni Ommiah, the Ommiades\*; and the عباسيان Abbassians, the Abbassides, have not yet snatched it from them; nor has Abdallah yet obtained the superiority over them. At the time that the glory of the Beni Ommiah was declining, one of that family, who was at ابله Abilah, passed over to the جزيره جبل طارق Jezireh Jibel-tarek, Gibraltar, and subdued Andalus, which still remains in the possession of the Ommiah race.

These are the most remarkable cities of Andalus:---طليطاله حسان Toleitlah, الرده Sedounah, الرده Lardah, وادي الحجاره Bournah الرده Bournah بورنه Bournah بورنه Bournah برخاله Ghafek, عانق Ghafek عانق Mahou, غانق Karmouiah فرمویه Leilah, موروده Fermouiah (or قرمویه Karmouiah), موروده Mouroudah, اسبیلیه Asebiliah. These are all considerable towns, and for the greater part their buildings are of stone.

Behaneh is situated in the vicinity of deserts. Sirin †, on the coast of the ocean: there ambergris is found, but not in any place on the Mediterranean Sea. The author of this book says, "At the time when I was in شام on the coast of the

<sup>\*</sup> The Ommiades retained their empire in Spain long after they had ceased to govern the other regions of Islam; where the Abbassides began to reign A. H. 132, (A. D. 748.) The Ommiades possessed Spain until the year of the Hegira 424, (A. D. 1032.)---Ebn Shonah in D'HERBELOT, Art. Ommiah.

<sup>†</sup> سربی Sometimes written نسرین Nesrin and بسربی Basrin.

" and I afterwards heard that at Sirin such was every year "thrown on the shore: this is a certain thing which they call "mouhi, resembling fine beaver, or raw silk; it rubs "itself against the stones on the sea-shore, and its plumage, or "down, comes off\*, which the people come and gather, and "weave into garments." The kings of Andalus are very fond of this stuff, and will not allow it to be exported; and they have garments of it which cost above a thousand dinars.

مانند Malaca produces the مانند sanfart, of whose skin they make the handles of swords.

ارت العنادة Jezireh Tarek, Aljezireh, was the first seat of Islam in this country. The جبل طارق Jebel-Tarek, Gibraltar, is a well-inhabited mountain, with villages or small towns on it: it is the extreme point and last pass of Andalus.

dluddings are of marble, or hard stones, fastened with lead. About this city there are seven hills, all cultivated and inhabited; and

<sup>\*</sup> This thing چېزي feems here to be an animal. The original is as follows:

<sup>†</sup> I must acknowledge my ignorance of this creature, and my suspicion that there is an error in the writing of the word.

likewise a river equal to the مجله Dejleh, or Tigris: the name of that river is ناحیه Nahiah; it proceeds from the town called سره Sarrah, and they call that district سره Meden beni Salem.

تان Kedah is a considerable district, the chief town of which is called احدوه Arhadouh: from this place came عبروبن حفص المعلم Fahas-alilout is a flourishing and considerable district, the capital of which is called خافف Ghafek. بورم Bourmah was a large city, but has been ruined during a contest between two tribes or parties who were in the town, one of which called to their aid the جالتيان Jalékians, who came and plundered and destroyed the place.

In Andalus the Beni Ommiah, or family of the Ommiah sovereigns, are pre-eminent. The Khutbah\* is read in their name.

The cities of the Jalékians are, مارده Mardah, هارده Herah, مارده Mardah, هارده Herah, مارده Wadi al hejar, طليطله Toletlah. There is a country of the Jalékians bordering on Andalus, which they call Astourah; and the king of the Jalékians resides in a city called ابنظ Abnez, which is far from the land of the Mussulmans.

But of all the tribes of Infidels (Christians) who border on An-

<sup>\*</sup> خطيع A prayer for the reigning king, read every Friday in the principal mosques.

dalus, the most numerous are the غزنک Franks. Their king is called خاره Farah\*. The Jalekians, though a considerable people, are not so numerous as these. The smallest tribe of all these Infidels are those whom they call اسکونس Askounes; but they are said to be one of the most brave and manly. There is a race also called Ajilsekes, a tribe of very bad people, who live between Askounes and Frank.

Of the بربر Berbers, who inhabit Andalus and Magreb (Spain and Africa), there are two kinds; one called Berber, the other mand and since the Berbers in the Berbers in Andalus; and مديونه Mediounah, are of the Berbers in Andalus; and مديونه Mediounah, and مديونه Mediounah, and هماه المعالم Mediounah, and محيوله Tehiahiah, are of the Beranes. The Rebaiah dwell in the districts of شطيف Tahouth; and the Kenamah in the vicinity of شطيف Shateif. In Andalus are several mines of gold and silver. In the district of مرسفه Amrsafah, near شطيع Cortubah, there is a place called ماليولي Koules. Here, and at ماليولي Tolitelah, are many sables or martins (سبور).

زوياله Zouialah† is a place which abounds in black slaves; but the inhabitants are of a brown complexion, though at a dis-

<sup>\*</sup> Or قاره Karah.

<sup>†</sup> Here feems a fudden transition (not unfrequent in Oriental writings) from Spain to Africa.—This place is, probably, the زوبله Zouileh before mentioned.

tance from the south. In the eastern parts they are darker, and have light-coloured eyes---some more remote, have fair comlexions, with blue eyes, and reddish hair: one race of them has black eyes, and black hair---these are said to be descended from the Arabs of the tribe of بني غساز Ghusaz. Between Magreb and the country of the Blacks, there are deserts, of which but a few places are accessible by any road. Between high hair and تاهوت Tahouth, there is a small tribe, called شراه Sherah.

The kings of Andalus are of the Beni Ommiah family, and the Abbassides have not yet had the Khutbah\* in their name. These kings of Andalus are descended from with their name. Hesham ben Abdalmolk, and still have the Khutbah in their own name. Their kings, at this time, are Abdarrahman Mohammed ben Abdallah ben Mohammed Abdarrahman †...

See Note, p. 26.

the original has عبد الرحمى محمدين عبد الله بن محمد الرحمى الرحمى الرحمى الرحمى الرحمى الرحمى المراكة The original has the third of that name, who (according to D'Herbelot, art. Abdalrahman) reigned 60 years in Spain, and died in the year of the Hegira 350, (A. D. 961), after violent contests about the right of succession between the Ommiades and Abbassides.

### فكر ديارمصر

#### Account of Egypt.

One of the boundaries of Egypt begins from the Sea of Roum, between اسكندريه Iskanderiah (Alexandria) and Barkah, at the deserts behind والله Wahh; proceeding to the land of the Nubians, and to the land of جوته Bajeh, and back from اسوان Asouan to the Sea of Roum; and from Bajeh, to the اسوان Sea of Kolzum (the Red Sea), till it comes to the كارياي قاد Tour Sina (Mount Sinai), in the territories of the Children of Israel.

From the coast of the Sea of Roum to the land of the Nubians behind وال Wahh, is twenty-five merhileh. From the borders of Nubia you must go eight merhileh to the south; from قلزم Kolzum, on the coast of the Red Sea, to the تيه بني اسرايل Tiah beni Israel, or Desert of the Israelites, six merhileh; and from the sea to the borders of that Desert, or Tiah, where it is bounded by the Sea of Roum, eight merhileh; from اسوان Asouan to the Sea of Roum, twenty-five merhileh.

Now we present a map of this country.

The chief city of Egypt is called included included included to the hank of the River included include

Hamra is a town situated on the bank of the river Nile. It has two principal mosques; one in the middle of the town, built by عبرو بن عاص Amru ben Aas; and the other in the place called موقف Mouekaf, erected by موقف Laaher ben Touloun. Without the town is a certain place of above a mile in extent, which that Laaher Touloun caused to be built for his troops: this they call خطابع Fetaia or Ketaia. In like manner were the dwellings, called خطابع Afadeh, of the قبروان Afadeh, of the تنبروان Afadeh, of the تنبروان Kirouan. In this place agriculture is much practised.

<sup>\*</sup> Fostat is now, according to Mr. Browne (Travels, p. 80), "A long street, running parallel to the river, and occupying part of the space between Kahira (Cairo) and its bank." Of modern Cairo the foundation was laid A. D. 968.

There are great quantities of dates, and many corn fields, along the banks of the Nile, from that to near Asouan, and to the borders of Eskanderiah. When the weather becomes very warm, the water increases; and when it sinks, they sow their grain; after that, there is no necessity for water. In the land of Egypt there falls not either rain nor snow; nor is there in the whole country any running stream beside the river Nile.

Fioum is not a very considerable town. It is said that the prophet Joseph, on whom be the blessing of God! brought the water to that place, and called it Lahout: And there is not any person who knows the fountains or source of the river Nile; on this account, because it issues from a cavern in the territories of زنگبار Zingbar, from a certain spot, which a man may very nearly approach, yet never can arrive at: after this, it runs through the inhabited and desert parts of the land of the Nubians to مصر Misr (Egypt); and there where it first becomes a river, it is equal to the خوات Deljeh and Frat (Tigris and Euphrates.) And the water of the River Nile is the most pure and delicious of all the waters on the face of the earth.

The Nile produces نهنت crocodiles, and the fish ماهي ستنتور sekenkour: and there is also a species of fish, called علم raadah, which if any person take in his hand while it is alive, that

person will be affected by a trembling of his body\*; when dead, this fish resembles other fishes. The crocodile's head is very long, so long as to be one half of his whole form; and he has such teeth, that, if a lion were to come within their hold, he would be destroyed. It sometimes happens that the crocodile comes out of the water on the dry ground; but he has not then the same powers as when in the water. His skin is so hard that it resists the blows of all weapons when stricken on the back: they therefore wound him where the fore legs join the body (literally, under the arm pits), and between the thighs. The weekenkour is a species of that fish (the crocodile), but the crocodile has hands and feet; and they use the sekenkour in medicinal and culinary preparations. This creature is not found any where but in the river Nile.

From Asouan, along the banks of the Nile, as far as the sea, the country is all inhabited and cultivated. On the southern side of the Nile there is a place called where are mines of it zeberjed\*, and emeralds (it zem-rud) far in the desert; and beside these there are not any mines of those precious stones. On the northern side of the river Nile,

<sup>\*</sup> The original is very obscure: it may signify that the fish's body is affected by an extraordinary tremulous motion while life remains.

<sup>†</sup> Chrysolite, kind of emerald, topaze, beryl, &c.

near Fostat, there is a certain hill, called معظم Moazem, in the vicinity of which is found the stone نجاهن khemahen; and this hill extends to the land of the يونان Iounans (Greeks): And near that hill, in the district of Fostat, is a burying-place, wherethe tomb of Shafæi\* is situated;---the Lord be merciful to him!

Eskanderia, Alexandria, is a considerable town, built on the sea-side: the houses, and other edifices, are of marble. And out in the sea there is a مناره minareh, or watch-tower, of hard stone, and very lofty; it contains about three hundred houses: No one without a guide can arrive there.

Of the buildings at Fostat, on the bank of the Nile, all that are above the city are called معيد Saied, and all that are below the city are called ين Zeif. At the distance of two farsang from Fostat, there are some ancient structures, called اهوا Ahouam; of which two are very lofty piles, and called الموات Houman: these are each, in height, four hundred guz: And on the walls thereof are inscriptions written in the Greek language (يوناني); and this writing is said to signify, "the building of "Houman and Sertaier (was) in the sign Cancer." These

<sup>\*</sup> شافعي One of the chief Doctors of the Mussulmans, who was born at Gaza, A. H. 150, (A. D. 767,) and died A. H. 204, (A. D. 819.)

<sup>†</sup> See the Preface.

بني الهومان و السرطاير في السرطان !

edifices are quadrangular, and gradually diminish towards the summits, which are about large enough for a camel to stand on; within them there are passages in which a man cannot go without some difficulty. And in Houman is a cleft, or excavation, under the ground, supposed to have been, with some appearance of probability, the burial-place of the ancient sovereigns of this country.

The land of Mahat was a pleasant and cultivated district, with trees, and water, and many inhabitants; but none at present remain. It abounded also in fruits. From the Egyptian Saied Saied Misr, to the land of Wahh, in the south, is a journey of three days; and from that a small desert extends towards the land of the Blacks.

The sea which borders Egypt is bitter; but where the river Nile pours into it, and overcomes it, the waters of the sea are rendered sweet. Farther out, when the waters of the Nile are confounded with the sea, the bitterness again predominates. In this sea there are islands, to which one may pass over in boats or vessels. Of these islands are تنيس Teneis (or تنيس Teines), and مرابط Damiat. In each of these agriculture is practised, and cattle are kept; and the kind of clothes called رفيع refia, (or

The waters of this sea are not very considerable, and vessels

move on it by help of men\*. It produces a certain fish مانند مشک like meshk †, which is called د delfin (dolphin); and this is a fish of which if any person eat, he will be troubled with horrible dreams. From the borders of this sea, to those of the sea of شام Syria, it is all sand.

The town of اشهویین Ashmouein is small, but well-inhabited, and improved by agriculture; it produces dates: and opposite and improved by agriculture; it produces dates: and opposite اشهویین Ashmouein, on the north of the river Nile, there is a little town called بوصیر Bouseir, where Merwan ben Mohammed was slain. It is said that the magicians of Pharaoh were from this بوصیر Beseir, (or بوصیر Bouseir, as before written.)

اسوان Asouan is a place which produces dates. Agriculture is there much practised.

اخيي Akhmim is situated amid the sands of the desert; but it is inhabited, and affords dates. It is said that Dhu'l' Noun ‡, the Egyptian, was of this place.

Ferma is situated on the sea-shore. It is a pleasant and cultivated spot. In it is the burial-place of جالينوس Jalinous

وکشتی در و بمردي رود \*

<sup>†</sup> Meshk, or mishk, signifies musk.

<sup>‡</sup> فو النورى Much celebrated among the Mussulmans for his picty, and founder of the religious sect called Soufi, died in Egypt. A. H. 245 (A. D. 859.)

(Galen) the Grecian. From Ferma to "Teneis is a distance of two farsang by this sea.

Teneis is a vast pile or heap erected over the bodies of the dead, which were placed one above another until they formed a pile; which pile was called "Terkoum: and this must have been done before the time of Moses, on whom be the peace and blessing of God!---for, in the time of Moses, according to the religion of the Egyptians, the dead were interred---a custom which was continued afterwards by the Christians, and is still practised by the Mussulmans. The author of this book says, that he himself had seen some of those bodies in their shrouds, or winding-sheets, with bones and skeletons of immense size.

There are some places on the river Nile which the crocodiles do not infest, near Fostat and Bouseir; and the عين الشبس Aien-al-shems, or Fountain of the Sun, lies to the south of Fostat. These two places are said to have been villas or pleasure-houses of Pharaoh. On the top of Mount معظم Moazem there is a place which they call the stove or furnace (تنور) of Pharaoh.

In the vicinity of Fostat, there grows a plant, called valsam, from which the oil is extracted. This is not to be found in any other part of the world.

 sion are situated قاتور Kiasah, and جريب Jerjeir, and المعناسة Kakour. The opposite division, on the right side of the river Nile, they call عنان Zeif. These two places contain the chief villages of Egypt. The gold mines are in the land of عنان Asouan to that place is a journey of fifteen farsang. The country where those mines are situated is sandy, and without any hills, fields, or tilled land: it furnishes slaves for Egypt. There are asses and mules, of considerable value, in Egypt: no other country produces such. The district of Asouan affords asses not larger than sheep, which will not live when brought out of that country; and in the land of wall in the land of wall in the Egyptians say that the land of Khefa, or خاتا Khefakar, was inhabited and cultivated in the time of Pharaoh.

### ذكر ديار شام

#### Description of Sham, or Syria.

THE western side of Syria is bounded by Roum\*; the eastern, by the desert from Aileh to the Forat (river Euphrates), and from the Euphrates to the borders of Roum. To

<sup>\*</sup> Perhaps the word دريا (Sea) has been here omitted: The Sea of Roum, or Me-diterranean.

the north of Syria lies the land of Roum; and to the south are the borders of Egypt, and the تيم بذي اسرايل Tiah beni Israel, or Desert of the Children of Israel.

### (Map of Syria.)

Of the cities and towns which are situated on the east and west of Syria, it is unnecessary here to make any mention, as we have already pointed them out in the map. Some places are called تغور شام Seghur Sham, or frontiers of Syria: others are called عزيره Seghur Jezireh, or frontiers of Arabian Irak, or Mesopotamia, because all bordering on one half of the Euphrates belongs to Syria; and from ملطبه Meltiah to معشف Meraash is called the Seghur of Jezireh, because people of Jezireh reside there, and it belongs to Syria.

The hills of کوه لکام Lekam extend for two hundred farsang into Roum; and the عار اسلام Dar al'salam (the mansion of salvation or peace) is between Meraash and هارونيده Harouniah; and the عين اربه Aein Arbah, or Fountain of Arbah. After having passed عين الربه Mount Lekam. From that, the continuation of this mountain is called سوخ Soukh, as far as

it is called لبنان Libnan (Lebanon), till it comes near the Sea of Kolzum (Red Sea.) The borders of نلسطين Palestine are two days journey to the west, from the place called Remaa to the borders of Behour; and the breadth of the borders of Palestine, on the western side, is also, from that place to UU Bilka, two days journey; and the land of the tribe of Lot, (Sodom, &c.) and الحره Baherah, and Taberah, all that is situated between the two mountains, they call غور Ghour. It is lower down than the land of Syria; and part of it is reckoned as belonging to اردن Arden, and part to Palestine. The water of Palestine is rain water. Palestine is about one half of Syria; and the chief cities of it are alo, Ramleh, and the Beit-almokeds, Holy House, or Jerusalem, which is situated on a hill. Here is a mosque (مجسم), or temple, than which there is not, in all the land of the Mussulmans, one more large. Here also is the Mehrab, the chief altar of David, on whom be peace!---a building of about fifty guz high, and thirty broad, of stone. On the top of this is the Mehrab of David; and this is the first object that presents itself as one comes from Ramleh.

At a distance of six miles from Jerusalem is a village called.

Beit Allehem (Bethlehem or Bethlem.) Here Jesus, on whom be peace! was born of his mother; and it is said that the date or palm tree, of whose fruit Mary ate,

and which is celebrated by mention in the Koran\*, has been placed in the dome or vault which is here, and held in high veneration and respect.

From Bethlehem, on the southern side, there is a small town, called the Mesjed Ibrahim, or Temple of Abraham: and in the mosque where they pray on the high feasts, are the burial places of Abraham, Isaac, and Jacob, (may peace be on them!) and those of their wives are opposite. Here are many hills and trees: all the hills of Palestine are covered with trees; and there is much fruit, olives, and figs.

نابلس Nabolis is a town of which the inhabitants are called سامريان Samarian; a people who have not any other residence.

In the extreme borders of Palestine, in the vicinity of Egypt, there is a city, called غزه Ghazah, which هاشم بن عبدالله Hashem ben Abdallah conquered, and in which شانعي Shafæi † was born.

Sherah, are two well inhabited and pleasant districts. The chief town of Jebal is called ادره Ade-

<sup>\*</sup> Koran, chapter 19, سورت صربم Chapter of Mary.

<sup>†</sup> See Note, p. 33.

rah; of Sherah, Rouad. These have been conquered by the Arabians.

Tiberthah, or Tiberiah, on the banks of the درياي خوچک Small Sea, or lake, whose waters are sweet, and its length twelve miles, and its breadth two or three farsang.---Here is a running stream of water, very warm, which goes on for about two farsang, and, when it reaches the town, is exceedingly hot.

In the district of غور Ghour, snow is almost unknown; but dates, and streams, and fountains, abound. It commences at the borders of اردن Arden; and when it passes them, it extends to the boundary of Palestine, and in like manner reaches to ايله Aileh.

Sour (Tyre) is a very strong town, situated on the seashore. It is the most ancient of all the cities on the coast; and all the Grecian philosophers حكيان يونان came from this place. اردن Arden was the dwelling-place of Jacob, to whom be peace!

of the cities of Syria.\* It has ample territories among the

شهري بزركوار است يمبن شهرهاي شام \*

mountains; and is well watered by streams which flow around. The land about it produces trees, and is well cultivated by husbandmen. This tract is called غوطه Ghouteh. It extends about one merhileh by two. There is not, in all Syria, a more delightful place. There is a bridge in the midst of the city of Demeshk, by which a horseman may pass over the water, which goes on to the villages of Ghouteh, and runs amongst their inns, and hot-baths, and shops.

Here is one of the largest mosques in all the land of the Mussulmans, part of which was built in ancient times by the صابيان Sabians. Then it fell into the possession of the Greeks, and became a place of religious worship to them. After that, it fell into the hands of the Jews, and of certain princes who adored idols; and at that time they put to death Yahiah, the son of Zato whom be peace! and fixed his head ایستن ذکریا upon a pole, before the gate of this temple, at the place whichthey call باب جرود Bab Jeroud (probably جرود Jews'-gate.) It then passed into the hands of the Christians, who performed in it, likewise, their religious ceremonies, until, at length, it came into the possession of the True Believers (the Mussulmans), to whom it serves as a mosque. At the same spot where the head of Yahia ben Zachariah had been fixed, the head of Hosein, the son of Ali, to whom be peace! was also exposed. Walid ben Abd-al-Molk, in his time, caused this building to be repaired, and beautified with pavements of marble, and also pillars of variegated marble, the tops of which were ornamented with gold, and studded with precious stones, and all the ceiling he caused to be covered with gold; and it is said that he expended the revenues of all Syria on this work.

Beyond the borders of Demeshk is Baalbek, situated on an eminence. Here are the gates of palaces, sculptured in marble; and lofty columns, also of marble. In the whole region of Syria, there is not a more stupendous or considerable edifice than this.

Trabolis (Tripolis) is a town on the shore of the Sea of Roum, well-inhabited, and abounding in dates. The chief town of this district is المحمد Hemes (Emessa), a place well-supplied with provisions, and of excellent air. The inhabitants are celebrated as being handsome. Neither scorpions nor serpents are found here. It is copiously watered; the lands are cultivated, and there are many trees. There is also a church a Christian church, Ecclesia), to which there is not, in size, any church of Syria equal: one half of this building is a church; the other, a mosque. The streets here are paved with stone.

ازطرسوس Aztarsous\* is a castle or fortress, situated on the coast of the Sea of Roum. سلیسه Selmisa is a town on the

<sup>\*</sup> The syllable is Az seems to have been prefixed through mistake or carelessness.

borders of the desert: most of the inhabitants are فاشبى Hashemites. The district of Kanserin نوه قنسيى is the pass between Irak and Syria. شبرز Shebirz and — Hema are two small towns, agreeably situated, with good water, and many trees, and much cultivated land. مصرس Mesres is a town and district supplied with rain water. مصرس Khenaserah is a small town on the borders of the desert.

خراصان Gherahelm is a district, of which the chief town is Antakiah. After Demeshk, there is not any place more delightful. It has a fortification of stone, and abounds in plantations of palm and other trees, cultivated fields, water, and mills. Round the territories a horseman may go for two days. The water flows through the streets, and amidst the chief buildings. There is a place which they call the معنوه موسى Sekhreh Mousi, or Rock of Moses, to whom be peace!

Balis is a town on the banks of the river Euphrates. Menje is situated in the desert: rain-water is made use of there. Saiheh is a small town, where there is a bridge of stone, called the تنطره منتحة Kentereh Saiheh, than which, in all the land of Islam, there is not a more extraordinary bridge. Samisat is a town situated on the river Euphrates. Mensour is a small fortress, the land about which is watered with rain-water: here are oratories and mosques. Hedeth and معنف Meraash are two small towns, plea-

santly situated, with trees and cultivated lands. ويطرع Zeitrah is a considerable fortress in the vicinity of Roum (Natolia), and the Roumians have sacked and plundered it. هارونيه Harouniah is situated to the west of the مولاكام Mount Lekam: it is a small castle, erected by order of Haroun Arrasheid.

اسكندرويد Eskanderouiah is a fortress situated on the coast of the Sea of Roum: it is small, but has some plantations of date trees. نثينان Nethinan is a fortress on the sea-coast: from this place they send into Egypt and Syria the wood of the fir-tree, (صنوبر). نبية Keisah is also a castle or fortress on the sea-shore. عين زريه Aien-Zariah is a place which produces dates and other fruits, and much corn.

Seihan. Between these two towns is so high, that if a person should look from the top of the mosque, he would see almost as far as the ocean. الانتاء Adneh is a little town, about half the size of Masisah, on the banks of a small river called بالمناه Seihan. The town is pleasant, and well-supplied. The river Seihan is less than the river Jihan: over it there is a very lofty bridge of stone. Both the Seihan and Jihan come from Roum.

Tarsous is a considerable town, with a double wall of

stone. The inhabitants are valiant men, horsemen, and fond of warlike achievements. It is a strong and pleasant place. From it to the borders of Roum are many hills and mountains of difficult ascent. They say that in Tarsous there are above a thousand horsemen; and in all the chief cities of Islam, such as Seiestan, and Kirman, and Pars, and Khuzistan, and Irak, and Hejaz, and Egypt, there are inns, or public places, appointed for the people of this town.

Awlas is a fortress situated on the sea-shore: the inhabitants are a people who worship God\*; and it is the extreme boundary of the Mussulman territories on the coast of the Sea of Roum. دقرا Rekem is a town situated near عنا Bilka: all the walls and houses are of stone, in such a manner that one would imagine they were all of one piece.

The land of the tribe of Lot (قوم لوط) is called ارض البقلوبة) is called Aredz Almokloubah; that is, the land turned upside-down. Neither corn, nor herbage, nor cattle, are found here: the ground is black; and stones are seen scattered about, which one would imagine to be the stones showered down on that wicked race †.

قومي خدا پرست \*

<sup>†</sup> See Koran, سورت الحجر chapter of Hejr, (so called from a district in the province of Hejaz.)

فاحذتهم الصبحت مشرقبي فجعلنا عالبها سا فلهاو امطرنا علبهم حجارت من سجبل Wherefore a terrible storm from Heaven assailed them at sun-rise, and we turned

Ommiades. بغراس Bagheras is a town in which there are publick inns, erected by زيبك Zeibdeh, or Zebideh; and in all Syria there are not any besides. سروت Serout is a pleasant town, in the district of Demeshk, on the borders of the Sea of Roum. Auzai, the author of the Chronicles, dwelt there\*.

# مسافات شام و جزیره

Distances of Places in Sham and Jezireh.

The length of the roads of Sham is taken from مليطيه Melitiah to مني Remah. From Melitiah to مني Menje is four days journey; from Menje to حالب Haleb, Aleppo, two days journey; from Haleb to جالب Hemess, five days journey; and from Hemess to مني Demeshk, five days journey; from مني Remah, to مني Remah, two days journey: total, twenty-five days journey. Between ارد المستقاد Arden, and المستقاد Demeshk, the extent is not more than a journey of

the city (Sodom) upside down, and rained on them stones of baked clay." The first passage is translated by Maracci, (Alcor. Vol. II. p. 383,) "Sustulit ergo eos clamor (Gabrielis) ad ortum solis pervenientes." I have offered some remarks on this passage in the Oriental Collections, Vol. II. p. 131.

اوزاعي صاحب اخبار انجا مقام داشتى \*

three days; because that from Demeshk to طرابلس Trabolis is a journey of two days along the sea towards the west; from the extremity of غوطه Ghoutah, to that place where it joins the desert towards the east, is a journey of one day; from Hemess to سليبيه Selimiah, in the desert, one day's journey to the east; from day's journey; from that to the borders of طبريه Feik, in the territories of the بنبي فراره Beni Farareh, to the east, about the same distance.

Such are the length and breadth of Syria; and the distances from one place to another are these, beginning from Palestine, which is the chief part of Syria to the south, and its capital رمله Ramlah, from which to the town of بارماله Barmah is half a merhileh; from Palestine to عنت Ascalon, is one merhileh, to عن Azzah, one merhileh; from Ramlah to the بيت البقدس Beit Almokeds, or Holy House (Jerusalem), one day's journey; from Ramlah to تابلس Kabolis, one day's journey; from that to نابلس Nabolis, one day's journey; from that to the نابلس Sherah, one day's journey; and from the Mount to the extremity of the country, three days journey.

The chief town of آرکن Arden (or Orden) is طبر ته Tibertheh, or Tiberiah; from which to صور Sour is a journey of two

. 46

farsang; from that to بانياس Banias, two days easy journey; from that to عكبسه Akebseh, one day's journey. آردن Arden is the smallest district of Syria.

Demeshk is the chief town of the district of that name. From that to بعلبك Baalbek is a journey of two days; and to Trabolis, two days; and to Seida, two days; and to Aderaa, four days journey; and to the extreme boundary of Ghouteh, one day's journey; to هوران Houran and بنيد Beniah, two days journey.

The chief town of the district of تنسريين Kanserin bears the same name; but the governor's palace, the markets, great mosques, and public buildings, are at خلب Haleb. From Haleb to تارب Kous, also one day's journey; from Haleb to قوس Menje, two days journey.

غراصه Antakiah is the chief town of the district of انطاکید Gherasem. From that to الدقیده Ladikiah is a journey of three days: from that to بغراس Bagheras is one day's journey, and to تارب Thareb, two days journey; and to Hemess, five merhileh: from that to سرعش Meraash, two days journey; and to المحافث Hedeth, three days journey. This frontier has not any common capital; but each town is independent in itself.

Menje is situated near this frontier. From Menje to the

Euphrates is one easy merhileh: from Menje to قوس Kous, two merhileh; and from Menje to ملطيه Melitiah, four days journey; and from Menje to مرعس Samisat, two days journey; and from Samisat to المعنوب Hysn Mansour, one day's journey; from Hysn Mansour to Melitiah, two days journey; and from Hysn Mansour to Melitiah, one day's journey; and from Hysn Mansour to hedeth, one day's journey; and from Hysn Mansour to hedeth, one day's journey; and from Hedeth to مرعش Meraash, a journey also of one day.

Those are the distances of the تغور جزيره Seghur Jezirah.

Now we proceed to the distances of places in the تغور شام Seghur Sham. From المكندروية Eskanderouiah to الباس Anbas, is one merhileh; from Anbas to مصيصه Masisah, as far as على Aditheh, one day's journey; from Aditheh to المنافلة Tarsous, one day's journey; from Tarsous to المنافلة Houran, two days journey; and from Tarsous to المنافلة المناف

<sup>\*</sup> انباس Anbas, undoubtedly the same that was before written الباس Aulas.

### ذكر بحر روم

Description of the Sea of Roum, or Mediterranean.

THE Sea of Roum is a bay or gulph, proceeding from the great ocean at اندلس Andalus. Between بصبرة Basireh, and between the land of طنجه Tanjeh and جزيره Jezireh, there is a certain mountain, which they call جبال الطارف Jebal al Tarek, situated on the point of the borders of Andalus. At that place the breadth of this sea is twelve farsang; and it becomes broader, and more considerable, as it extends to the coast of مغرب Magreb, on the eastern side (of Gibraltar), till it approaches the land of Egypt, and from that proceeds towards Syria, along those places which we have above described: it turns, and passes by the cities of Roum, as far as انطاكيد Antakiah; then it joins the sea which forms the bay of قسطنطنيه Costantiniah, Constantinople; then it proceeds along the coast of [ linas\*; then along the coast of روميد Roumiah; and then to فرنك Frank, France, along the shore to طرسوسه Tarsousah, on the sea of Andalus; and then, continuing along the coast of Andalus, it at last joins the ocean at Jebel al Tarek, opposite Basireh, and proceeds as far as بسرين Besirin, which is the extreme point of the land of Islam.

قليمه Kelimah, or قليمه Kelmiah, is a town which belonged to the طرسوس Roumians; and there is a gate at طرسوس Bab Kelimah, or the Gate of Kelimah. Kelimah is at a distance from the sea. About a merhileh's distance from that, there is a village on the sea-shore, called کیس Lames; from that village the country is Roum.

انطاکید Antakiah is a very strong fortress, belonging to the Roumians, situated on the sea-shore. It is well-inhabited, and has many villages depending on it. The bay on which it is situated is of bitter or salt water; and they call it the Bay or Gulph of Costantinah خصاصتان "A chain is (or may be) drawn across this gulph, to hinder any one from passing there from the sea or elsewhere;"\* and this gulph falls into the Sea of Roum.

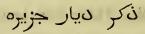
On the side of Roum there are shores which they call the coasts of Asas مواحل اساس and Roumiah These are two well-inhabited and considerable towns, with villages and tilled lands: they belong to the Christians, and are situated near the sea. Asas is the place from which came the محكيان يونان Grecian Philosophers. Roumiah is one of the props of the kingdom of the Christians; they have one throne (حرسي) at Antakiah, one at اسكندريه Eskanderouiah, and one at Roumiah; and the throne which they have at

برين خلج سلسله كشېده باشد تاهېچكس انجا بكذرد از دربا وغېره \*

(Jerusalem) did not exist in the time of the Apostles (حواريان), but has been introduced for the greater honour and aggrandisement of that city. From those places the sea proceeds towards the coast of خونک Frank, and, passing by عناليد Sikaliah (Sicily), goes on to طرسوسه Tarsousah, belonging to the land of اندلس Andalus.

We have already spoken of the cities, towns, and coasts, of Magreb, and Egypt, and Syria, to the extremity of Islam: it is not necessary to say more on those subjects. In this Sea of Roum there are islands, great and small. سقاليد Sikaliah is the most considerable of them all. There are, besides, قبرس Kibres, and the mount called قبرس Jebel al Kellal.

Sikaliah is near Frank: it is an island of near nine merhileh in extent; and produces more corn and provisions, male slaves and female attendants, and cattle, than any other island belonging to the Mussulmans, in this sea. Akrites is a smaller island than Sikaliah: it is inhabited by the Mussulmans and is a smaller island. Ghazians; and amongst them there is a tribe of Christians. The inhabitants of Kibres are all Christians. Akrites is a very strong island: at present the inhabitants are on terms of peace with the Mussulmans. They bring and mastiky from Kibres to the countries of Islam.



Description of Jezireh, or Mesopotamia.

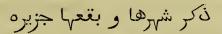
The tract of country called Jezireh is that which lies between the rivers Dejleh (Tigris) and Forat (Euphrates.) The Forat rises in Roum, at a distance of two days journey from Melitiah, and then proceeds to Samisat. On the eastern side of the river Dejleh, and on the western side of the Forat, are various cities and towns, which are reckoned, on account of their vicinity, as belonging to Jezireh, although in fact not so.

Now we shall lay before the reader a map of this country, with the names of its several cities.

### فكر مسافات ديار جزيره

#### Distances of Places in Jezireh.

FROM the source of the Euphrates (قرات Forat) to the borders of Melitiah, to Samisat, two days journey: from Samisat to Mesermenje, four days journey; to Raccah, two days journey: from Racca to انبار Anbar, twenty merhileh; from تريث Tacrith to Anbar, two days journey; from Tacrith to Mousul, six days journey; from Mousul to موصل Mousul, six days journey; from Mousul to موصل Amid, four days journey; from Amid to Samisat, three days journey; from Samisat to Melitiah, three days journey; from Mousul to Deled, one merhileh; and from Beled to بلد Misibin, three merhileh; from Nisibin to المعادية Racca, a journey of four days.



Of the Towns and Districts of Jezireh.

isibin is rendered, by its river and delightful verdure, one of the pleasantest places of Jezireh. It is a considerable town, situated on a level ground, watered by a stream which

issues from a mountain called بالوصا Balousa, and thence proceeds among the gardens and corn-fields. Curdan is a place inhabited by Christians. It produces deadly scorpions: And there is a very strong castle or fortress, which cannot be taken by force of arms; and the hill on which it is situated abounds in serpents, whose stings occasion death. In the vicinity of Nisibin there is a mountain called ماردين Mardein, which, from the bottom to the summit, measures two farsang; and on it is another impregnable castle. This mountain produces chrystal (بلور).

mousul is a city, the buildings of which are all of stone and mortar: it is a considerable place. Beled is a small town on the banks of the river Dejleh (Tigris) to the west; and there is a stream running out of the Dejleh: it is planted with trees, and has some cultivated lands. Senjar is a town situated near a mountain, which produces date trees in great number; and in all the land of Jezireh there is not any other place that produces dates, except ميك Meileth, on the banks of the Euphrates.

livated lands. انبار دارا Kufertouma is situated on a plain: it is larger than Dara (the Anbar Dara before mentioned); it has streams, and trees, and cultivated fields. راس العبن Ras-alaien is likewise situated on a level ground. Cotton grows here in great abundance. Near three hundred streams proceed from

this spot: the water is so clear, that one may see whatever is at the bottom. Those streams are collected together, and are the source of the river قرقسيا Khabouran, on which, as far as قرقسيا Karkesia, there are about twenty hamlets and villages. Ras-alaien is larger than Kufertouma, and has many trees, and much cultivated land.

and has strong walls, trees, and cultivated lands. جزيره ابن عبر Jezireh Ebn Omar is a small town, with some trees, on the western side of the river Dejleh. Samisat is the last town of Jezireh, situated on the east of the Dejleh and Forat. ملطبه Melitiah, and the تغور شاء Seghour Sham, or frontiers of Syria, as we before mentioned, are reckoned as belonging to Jezireh, because the people of that province occasionally reside in those places. خرینه Haditha is situated on the banks of the Dejleh, to the east; it has many corn-fields, trees, and gardens. The river Dejleh runs by the skirts of the کومنه Mount Barma; and "on these hills there are springs or fountains that yield gold dust and bitumen\*;" and these mountains extend through Jezireh towards the west; till they come to the borders

و درين کُولا چشمهاي لغط و قبر باشد \*

towards the east. سوي شرقي It certainly should be سوي مغرب

of Sirman: and it is said that these are the mountains of Masindan\*.

# ذكر ديار مضر

#### Description of Diar Modhar.

Rakka and Rafika are two towns of this province, situated on the eastern side of the river Forat; they both have mosques, and are planted with trees: and on the western side of the Forat, between Rakka and بالس Bales, is the burial-place of عبروبن ياس Omru-ben-Yaser.

people whom they call صابي Sabians. Their place of religious worship is on a lofty pile or heap (بر تلي بلند), which they ascribe to Abraham, on whom be the blessing of God! This place they hold in high veneration; esteeming it holy, and making pilgrimages to it from other quarters. There are but few trees and little water at Jedan.

زها Zoha is a place of nearly the same size. The Christians are

<sup>\*</sup> Unit or Nasedan Unit But the word is so badly written, that the true reading may be quite different.

here predominant. In this town there are above three hundred churches or monasteries (سیصد دیر زیادت). The land is well watered and cultivated; and there is here a Christian church (کلیساکی), than which in all Islam there is not any greater.

Jasir Menje and Lunion Samisat, are two towns, with gardens and cultivated lands, well-watered; both situated on the western side of the river Forat. قرقيسا Karkisa is on the banks of the river خابور Khabour: it abounds in fine prospects, cultivated lands, and gardens. رحبه مالک بن طوق Rahabah Malek ben Tawk is a town, well-watered, and planted with trees, situated on the eastern side of the river Forat. فيث Heith is on the western side of the Forat: it has a strong castle, and is opposite تكريث Tacrith. Tacrith is situated on the western side of the river Dejleh. انبار Anbar is a town of middling size. Abou al Abbas al Kaiem Billah resided ابو العباس الغايم بالله there, and the remains of his palace are still visible. It is a pleasant place, producing excellent crops, and good provisions and The territories of this place are extensive; and there is in Jezireh a race of people, from ربعيه Rebaia and مضر Modhar, who possess horses, and mules, and sheep. Some of these people dwell in the desert, and some in the villages on the borders of Jezireh.

زابين Zabein (the two Zabs) are considerable streams; each about half as great as the Dejleh. They rise among the mountains

of الكربايكان Azerbaigan. Of these the larger is that which runs towards كديثه Haditheh. These streams form part of the river Dejleh, and water the district of ماهره Samerah.

تل بني سيار Tel beni Seiar (the heap or pile of the sons of Seiar) is a small town, inhabited by a tribe of Arabs of the بني غني Beni Ghunni.

Joudi is a mountain near Nisibin. It is said that the Ark of Noah (to whom be peace!) rested on the summit of this mountain. At the foot of it there is a village called تبایین The-mabin; and they say that the companions of Noah descended here from the ark, and built this village.

Seruje is a large town, abounding in fruit, at the distance of one merhileh from the town of جران Jeran.

### ذكر عراف عرب

#### Description of Irak Arabi.

The length of Irak is taken from تكريت Tacrith to كوند Abadan; and the breadth, from بغداه Baghdad to كوند Cufa, to السط Cadesiah, to السط Holwan; and from المراو الله Kelb, and الله Kelb, and تروب Karkoub; and from تكريب Basrah to the borders of الله كالله كالله

<sup>\*</sup> The villages and small towns of Irak are, in general, called sound.

### مسافات عراف

#### Distances of Places in Irak.

FROM Tacrith to the sea-shore, by the winding line on the eastern side, is a journey of one month; and from the sea to Tacrith, by the outline on the western side, is likewise a journey of one month. From Baghdad to whom Samereh is a distance of three merhileh; and from Samereh to Tacrith, two merhileh: from Baghdad to Cufa, four merhileh; from Cufa to قال سنة Cadesiah, one merhileh: from Baghdad to اسط Waset, eight merhileh; and from Baghdad to Holwan, six merhileh: from the borders of our Seimereh and our Seirwan, the same distance. From Waset to بعره Basrah is a distance of eight merhileh; from Cufa to Waset, six merhileh; from Basrah to the sea, two merhileh; from Holwan to Cadesiah, eleven merhileh. The breadth, from www Samereh, on the banks of the river Dejleh, to the borders of شررور Shehrzour\* and Azerbaijan, is a distance of fifteen merhileh, or perhaps one merhileh more; and the breadth at Waset, four merhileh; and the

<sup>\*</sup> Called, by the modern Turks, Sheherzoul. According to Persian Chronicles, Alexander the Great died at this place.—See the "Epitome of the Ancient History of Persia," page 26.

breadth of Basrah, from the city of Basrah to the borders of Hey, is one merhileh.

Such are the distances of places in Irak Arabi.

Account of the Cities and Towns of Irak Arabi.

Basrah is a considerable city, the foundation of which was laid in the time of عرب الخطاب Omar ebn Alkhitab--(may God reward him!)---and the building performed by attach ebn Ghazouan. On the western side of Basrah the desert approaches, which is without water. "It is "said, that the rivers or streams of Basrah were reckoned in the "time of Belal ben Abi Bordeh, and amounted to the number of one hundred and twenty thousand streams, on which boats were "employed. This anecdote astonished me: I went there, and be"held, within the space of about an arrow's single flight, several "small streams, on which little boats were employed\*."

گوېند که رودهاي بصره بشمردند در روزگار بلال بن ابي برده صد وبېست هزار \* رود برآمد که زورق در آن کا ر کردي و مرا اين سخن شکفت آېد آنجا رسېدم و ديدم که در مقدار ېک تېر پرتاب بسېار رودهاي کوچک بوده که زورقها کوچک در آن کا ر مېکردند

The extent of Basrah comprises about fifty farsang from \*\* Sey, to عبادان Abadan, which is the palm-plantation (نخلستان) At Basrah is the tomb of علاحه بن عبدالله Talhah ben Abdallah; may God reward him! And there are several places, also, to which pilgrimages are made; such as the tomb of Al Hara ben Serir, and other learned men. The river زهای Zohad runs four farsang: it is so thickly interspersed with villas and gardens, that you would imagine the whole place was one garden. Many streams belong to this place, and palmtrees are here in great number. When the water of the sea rises or increases, the waters of those streams go back amongst the gardens, and fields, and orchards; and when the water of the sea sinks or diminishes, the river-waters return to their channels, but are all brackish, or of a bitter taste. Ableh is situated on this river; and there is a dangerous place, called Hawer Ableh, in it, against which vessels from the sea must be well guarded, lest they should be sunk there. Ableh is a small town, but well supplied with provisions, and pleasantly situated, one side being towards the Dejleh. That river (above mentioned) comes from the Dejleh, in a direct line to عبادان Abadan. or earth of Basrah is white. The towns of this district are, Ableh, منتم Mentah, and مدار Medar; all small towns, situated on the river Dejleh. The chief of these is Ableh.

In the territories of Basrah are Ahma and Betaiah. Boats or vessels are moved here by the strength of men. Near this place are great gulphs or abysses: one would imagine that the land had been dry at some former time; and it is possible that the water, making its way from the rivers of Basrah, had settled wherever it found a deep furrow or pit.

Waset is situated on the two banks of the Dejleh. It has been built since the introduction of Islam. The foundation was laid by جاح الموسف Hejaje Yusuf. It is strongly built; and the castle of Hejaje is there, on the western side, with a few fields belonging to it. Waset is a populous town, and well supplied with provisions---of a purer air than Basrah: the vicinity of it is planted with gardens, and well cultivated.

Cufa is smaller than Basrah, but resembles it in some respects. The air and water of Cufa are better than those of Basrah. It is situated near the river Forat. The suburbs of Cufa were built by سعد بن وقاص Saad ben Wakas.

mak, are situated on the skirts of the desert, towards the west; the river (Euphrates) running by them on the east: they afford dates, and have some cultivated lands. From Cufa to these places is a distance of one merhileh. Heirah is an ancient city, and large; but when Cufa was built, Heirah was drained of its inhabitants.

Heirah enjoys a pure air, and is one farsang distant from Cufa. At Cufa is situated the tomb or meshed of the Commander of the Faithful, علي طالب Ali ben Abi Taleb, on whom be peace! Some say it is in the cloister at the entrance of the chief mosque; and others say it is at a distance of two farsang. تاكسيد Cadesiah is situated on the border of the desert: it has running water, and cultivated lands. From Cadesiah, on the confines of Irak, until you come to Medinah (مدينة اللسلام). Medinah Alssalam, the city of Islam), there is not any running water.

Baghdad is a celebrated city, erected since the introduction of Islam. It was built by ابو جعنو منصور Abou Jaffer Mansour\*. At first the western quarter was built, and every one settled himself there in any manner he thought fit. Afterwards it became populous; and when مردي Mohdi succeeded to the khalifat†, he encamped his troops on the eastern side. Buildings were then erected, and that quarter also became thickly inhabited. The villas and palaces extended for near two farsang from Baghdad to the river, and this city became the residence of the khalifs. The buildings were continued from the river to the district of سام Maset, and from above the Dejleh to شباسيد

<sup>\*</sup> This Khalif (of the House of Abbas) began to reign A. H. 136, (A. D. 754.) The foundation of Baghdad was laid in the year of the Hegira 145.

<sup>†</sup> He began to reign A. H. 158, (A. D. 775.)

Shemasiah, a distance of nearly five farsang. The eastern side they call باب الطاق رصافه Bab al Tauk Resafeh, and also Bab al Tauk is derived from a certain great dome, or cupola, in the principal bazar or market-place, called سوف العظيم Souk al Azim.

Resafeh is a considerable suburb, built by شيك Rashid, near the شيك Mesjed Jamia: the western side is called Korkh. Here are three mosques; one, the Mesjed Jamia al Mansour; another, situated at the Bab al Tauk; and the other, at the buildings continue as far as كاران الخلافة Kelwazi, where there is a mosque. Over the river Dejleh a bridge has been constructed of boats; and from the عام المالية Bab alia Sertheh, the breadth of the city at both sides is about six miles.

Korkh is very well inhabited, and considerable commerce is there carried on; but the trees and streams are on the eastern side. The water they drink is of the river in Nehrwan. On the western side there is a stream, called the invertible in Nehr Isa, or the river of Jesus---a branch of the Forat, which, passing by Baghdad, falls into the Dejleh.

Between Baghdad and كوفه Cufa there are many districts and

villages, through which run streams from the river Forat. Here is situated the town of ضرصر Sarsar, on the stream called Sarsar, at a distance of three farsang from Baghdad. It is a pleasant town, with land well cultivated. After that, at a distance of two farsang, is the Wing's river.) There is a bridge over it; and it is much more considerable than the river of Sarsar. The district of Nehr al Molk is better cultivated, and affords more corn and fruits, than Sarsar. From that one proceeds to قصر ابن هبيره Kesr Ebn Hobeireh, situated on the river Forat, and one of the most considerable places between Cufa and Baghdad. Here are several streams, so that the water is much augmented, and passes on to the town of Soura. The great river Forat has not any branch more considerable than From Soura it proceeds to the souad (سواك) or villages in the neighbourhood of Cufa; and after that falls into the river of Betaiah. بطایح

ربالا Kerbela is situated on the west of the Forat, opposite to or near (برابر) Kesr ebn Hobeireh.

Samereh is altogether situated to the east\*. In this quarter there is not any running water, but the river Al-katoul, that runs at some distance from the town. Buildings, and streams, and trees, are opposite, on the western side, and

سامره جهله در شرقبست \*

extend for near one merhileh. The first founder of this place was Motasem; and it has since fallen into the hands of Motawakel\*, and is all in ruins, so much that within the space of a farsang there is not any building or cultivated land to be seen. The air and fruits of Samareh are better than those of Baghdad.

Baghdad. A considerable stream flows there, and proceeds under the كال الخالف Dar al Khalifah, in the souad of Baghdad, to the place which they call اسكاف بنبي حنيد Askaf beni Haneid, and other districts; and when one comes from Nehrwan to كالم Deskereh, the waters are less, and the dates fewer: and from Deskereh to the borders of حلوان Holwan is a desert, without any buildings or inhabited places between it and Samereh, or between شهرزور Shehrzour and the borders of تكريت Shehrzour and the borders of شهرزور

Madaien is a little town, at the distance of one merhileh from Baghdad. In former times it was a very considerable city, and a favourite dwelling-place of kings. The ايوان كسري Aiwan Kesri† is situated there, built of stone and mortar. The

<sup>\*</sup> Motawakel became Khalif in the year of the Hegira 232, (A. D. 847.) For anecdotes relative to the building of Catoul and Samareh by the Khalif Motassem, see D'HERBELOT'S Bibliot. Orient. Art. MOTASSEM.

t Called also the طاق کسری Tawk-i-Kesri, or palace of the Persian monarchs, styled Khosrus, or Kesris. It was built by Nushirvan, in the middle of the sixth century of the Christian æra.

Kesris had not any edifices greater than this; and Madaien was larger than any place, except Baghdad, which we have before described.

\* بابل Babel is a small village, but the most ancient spot in all Irak. The whole region is denominated Babel, from this place. The kings of منعان Canaan resided there, and ruins of great edifices still remain. I am of opinion, that, in former times, it was a very considerable place. They say that Babel was founded by معال المنابع المنابع

and they reckon it one merhileh from Baghdad to that place. It is said that فرنترن Zhu l'Kernein (Alexander the Great) found at that place the divine mandate, (i. e. died there); but I suspect that this tradition is not true, because he was poisoned at the time of his returning from Cheen, and his coffin was taken to

<sup>\*</sup> Of this passage, as far as the word littleness on the opposite page, I have given the original Persian in the Appendix.

<sup>†</sup> Fifth king of the Peishdadian, or first dynasty of the Persian sovereigns, supposed to have reigned about 780 years before Christ.—See the "Epitome of the Ancient History of Persia," p. 6 and 8.

Alexandria to his mother. It is also said, that there has been a bridge at Madaien, on the river Dejleh; but I did not see any vestiges of it.

العاتول Akbera, and العاتول Berdan, and العاتول Deir-alaakoul, and جرجرايا Dejeil, and العاتول Dejeil, and العاتول Dejeil, and العاتول Fomas'salah, and العاتول Nehr Saies, and other places on the banks of the river Dejleh, which we have mentioned, are situated one near another, and are nearly equal in greatness and littleness.

Holwan is a well-inhabited and pleasant town. After Cufa, and Basrah, and Waset, and Baghdad, and Samereh, and Hobeireh, there is not any city more considerable in Irak. Snow falls there; and on the mountains in its vicinity there is at all times snow.

Some Deskereh is a populous and pleasant place, with a strong castle, and corn fields. It is said that a king from time to time resided there, on which account it was styled مسكره Deskereh al Molk. From Deskereh to above Samereh,

<sup>\*</sup> In the Eton MS. this name is written جرحرانا Jerherana.

<sup>+</sup> According to the Persian manuscript, intituled Leb-al-Towarikh, this castle of Deskereh was built by Hormuz, the son of Shapour, third king of the Sassanian or fourth dynasty, who began to reign A. D. 272. See "Epitome of the Ancient History of Perfia," p. 42.

borders of the district of Waset, from the borders of Irak to the borders of the district of Waset, from the borders of Irak to the borders of  $Kouh^*$ , the buildings are few, and the greater part is pasture land of the Arabs. Thus, to the west of Tacrith, to Anbar, between the rivers Dejleh and Forat, there are not any buildings, unless those opposite (or near) Samereh: almost all the rest is the bare and barren desert.

It were unnecessary to dwell longer on the account of Irak, as it is a country so famous and so well known amongst men.

## ذكر ديار خوزستان

### Description of the Province of Khuzistan.

The eastern boundaries of Khuzistan are the borders of پارس Pars and سیاهای Spahaun†. Between the borders of Pars and of Spahaun, there is a certain river called نهر طاب Nehr Tab, in the vicinity of ماهي رويان Mahi-rooyan: from that, the boundary is between دوت Dourek and Mahi-rooyan towards

<sup>\* 0,</sup> signifies a mountain, in general; but here, perhaps, is the name of a fortress situated on the mountains of Merdin, mentioned by Petis de la Croix, in his Hist. of Timur, Vol. I. ch. 39.

<sup>+</sup> Ispahan, Sfahan, or Isfahan---The name is variously written in the course of this work, as in most other MSS.

the sea-side. On the western side, the boundaries of Khuzistan are the territories of Waset, and that place which they call are the territories of Waset, and that place which they call Durabouasty. On the north it has the borders of ميد Seimereh, and ميد Kurkheh, and لورا Lour, as far as the borders of جال Jebal, adjoining the territories of Spahaun. It is said that Lour was once reckoned as belonging to Khuzistan; but at present it is comprehended within Jebal.

The boundaries of Khuzistan towards Pars and will Sfahan, and the borders of Jebal and Waset, are straight lines on the four sides: But on the southern side, from abadan, to the villages about Waset, the boundary is an irregular line; and from Abadan to the sea, and the borders of Pars: then this southern boundary proceeds along the sea shore; then to the Dejleh, and passes from whence we first set out.

### ضورت دیار خوزستان (Map of Khuzistan.)

Shehr. The other places of Khuzistan are the شهر لشكر Shehr لشكر Shehr. The other places of Khuzistan are the شهر لشكر Shehr Leshkur, which they also call عسكر مكر Asker Mokrem; عسكر مكر Jondi Shapour; سوس Sus; جندي شاپور Ram Hormuz; and بازار Bazar: all these are the

names of cities, but Bazar, which they call سوت Souk, and its town نهر تيري Aidah, ايدر Neher Tiri, المنان Neher Tiri, ايدر Houmah al net حومه الناط Khaizan, خايزان Souk asunbeil, مبادر الكبري Souk asunbeil, سوق اسنبيل مبادر الكبري Mebader al Kebri, مبادر الصغري Mebadar al Sagheri, حي Mebadar al Sagheri مبادر الصغري Keliwan, are all towns of this district. الم Bosi, الم المربع المربع Souk al Arbaa الم المربي المنان المنان المنان Basan, سوق اللربعا المهاني المنان المناني Solymanan, مهادي كرخه Berdoun, and الم المربي المناني Solymanan, عرون المناني المن

The land of Khuzistan is level. It has many running streams, the chief of which is the river of Shushter: and King Shapour\* caused to be constructed on this river a wall (or mound) called شادروان Shadervan; by means of which the town of Shushter, situated on an eminence, might be supplied with water. This river comes from الشكر Leshkur (or Asker Mokrem) to المواز Ahwaz, and falls into the river Sedreh, المواز المادول المادول

<sup>\*</sup> Shapour Zhulectaf, who began to reign A. D. 309. He was the eighth king of the fourth or Sassanian dynasty. (See "Epitome of the Ancient History of Persia," p. 46, &c.) The Tarikh Gozideh, and other MSS. speak of this Shadervan, in passages which shall be given at length in a future work on Asiatick Geography.

when one has gone six farsang, all the water is drained off, for various purposes of husbandry and agriculture; and for two farsang the bed of the river is altogether dry. In the land of Khuzistan there is not any place more populous or cultivated than Musherkan.

The streams of Khuzistan, from Ahwaz, and Dourek, and Shushter, and all that rise in this quarter, are collected together at Hysn Mohdi, and there, forming one great river, fall into the sea. There is not any of the sea in Khuzistan, except a little of the ماهي رويان Persian Sea, from ماهي رويان Mahi rooyan, to near ماهي Solymanan, opposite ماه عبادان Abadan: nor is there in all Khuzistan, any mountain, nor sand, except at Shushter, and عبادان Sfahan: all the rest is soft clay and level ground: And in any of the cities of Khuzistan I know not that they drink well-water: and the land of this province is more dry, in proportion as it is distant from the river Dejleh: that part nearer the Dejleh is like the soil of Basrah, and that region.

Throughout Khuzistan there is not either ice or snow; nor is there any part of it which does not afford dates. It is a very unhealthy country. All kinds of fruit are to be found in Khuzistan, except walnuts (ركوكان), and the fruit of trees peculiar to a cold climate.

For the greater part, Arabick and Persian are spoken in this province: there is also a particular dialect in Khuzistan. The fashion of the people, in their dress, resembles that of the inhabitants of Irak. They are in general of bad dispositions; and mostly of a yellow complexion, with scanty beards; and of the mostly of a yellow complexion, with scanty beards; and of the mostly of a yellow complexion, with scanty beards; and of the mostly of a yellow complexion, with scanty beards; and of the mostly of a yellow complexion, with scanty beards; and of the mostly of a yellow complexion, with scanty beards; and of the mostly of a yellow complexion, with scanty beards; and of the mostly of a yellow complexion, with scanty beards; and of the mostly of a yellow complexion, with scanty beards; and of the mostly of a yellow complexion with scanty beards.

Among the wonders of Khuzistan, is the Shadervan of Shapour (before mentioned) at Shushter. It is said to be a mile in length, constructed of stone and mortar, for the purpose of conducting water to Shushter.

In the city of سوس Sus, there is a river; and I have heard, that, in the time of ابو موسي اشعري اشعري Abou Mousa Ashoari, a coffin was found there: and it is said the bones of Daniel the Prophet (to whom be peace!) were in that coffin. These the people held in great veneration; and in time of distress, or famine from droughts, they brought them out, and prayed for rain. Abou Mousa Ashoara ordered this coffin to be brought, and three coverings or cases to be made for it; the first, or outside one, of which was of boards, exceedingly strong; and caused it to be buried, so that it could not be viewed. A bay or gulf of the river came over this grave, which may be seen by any one who dives to the bottom of the water.

There is also, in the district of سنبيل Sumbeil, near the borders of Pars, a mountain, from which fire issues at all times. At night this fire gives light; and smoke comes forth in the day-time: and the general opinion is, that there is here a fountain of نفت Naphta, or of pitch (زفت), which has taken fire. There is also a species of scorpion (رفت) which they call ما خوره kezoureh: they are like the leaves of نجدان anjedan (the herb laserpitium or pellitory), and are more destructive than serpents.

Very rich garments of brocade are manufactured at Shushter. At Sus there is a species of orange, which they call ينج انكشت penj-angusht, (or five fingers,) said to be exceedingly fragrant. In this district there is a place called بصي Bosi, where they weave beautiful tapestry; as also at كليوان Keliwan, and at بردون Berdoun.

mile بالادی شاپور Jondi Shapour, or شاپور Gondi Shapour, is a considerable city, populous and pleasant, abounding in dates and the produce of agriculture; يعقوب بن ليث Iacoub ben Leith, of the Soffarian Dynasty\*, resided in this city; and his tomb is there. نر تيري Neher Tiri is a town in which they manufacture garments like those of Baghdad. Hey is a town with territories dependent on it, and cultivated lands,

<sup>\*</sup> Iacoub ben Leith, founder of the Soffarian Dynasty, died in the year of the Hegira 265, (A, D. 878.)

with date trees in abundance: the imam of the Motezalah sect with date trees in abundance: the imam of the Motezalah sect day day, was of this place. At ابوعلي Zawieh, near Hysn Mohdi, on the sea-side, a great many streams are collected into one body of water, affected by tides, flux and reflux. مثلوار بنده Teib is remarkable for its manufactory of مليب shelwar bend, or fastenings for breeches and drawers; they are like those made in Roum: and none are found equal to them in any place except Armenia.

Lour is a pleasant and well-inhabited place; the mountain air prevails there: it was formerly reckoned as belonging to Khuzistan: but now they comprehend it within the territories of Kouhestan. كوهستان Sumbeil is a district, which, in the time of سنبيل Mohammed ben Wasel, was reckoned among the territories of Pars; at present it belongs to the province of Khuzistan. أنا المعالم المعالم

<sup>\*</sup> A particular kind of syrup, of a thick consistence, used in the composition of sherbet, &c.

## ذكر مسافات خوزستان

#### Distances of Places in Khuzistan.

Basrah, the other by way of Waset. The Basrah road is this: From ارغان Arghan to ارغان Asel, two easy merhileh; from that to a village called المال Deidan, one merhileh; from Deidan to Dourek, and from that to Deidan, a pleasant town, through which a river flows: from Sasan to Hysn Mohdi, is a journey of two merhileh: from these two places one must go by water: and from Hysn Mohdi to بالمال Benat, two merhileh; and they go from Dourek to المال Basan by water, it being much easier than going by land. This is the extreme boundary of Khuzistan. Benat is situated on the banks of the river Dejleh; and, if one chooses he may go by water to Ablah, or by land, crossing over when he comes opposite Ablah.

The road from Pars to Irak, by way of Waset, is from Arghan to بازار Bazar, one merhileh; from that to بازار Ramuz (probably for بام هرمنز Ram Hormuz), two merhileh; from Ramuz to Leshkur, or Asker Mokrem, three merhileh; from that to جندي شاپور Shushter, one merhileh: from Shushter to شوشتر

Jondi Shapour, one merhileh; and from Jondi Shapour to week Sus, one merhileh; and from that to توقوب Corcoub, one mer-From Shushter to Jondi Shapour, is one merhileh; from that to طيب Teib, one merhileh; this place borders on the territories of Waset. From Leshkur to اهواز Ahwaz, is one merhileh; from Ahwaz to دون Dourak, three merhileh; and this is a shorter way from Leshkur to Waset than that which passes by Shushter. From Leshkur to ايدن Aidej is four merhileh; from Ahwaz to Ramuz, three merhileh, " because Ahwaz and Leshkur are situated on the same line, and Ramuz forms a triangle with them\*." From Leshkur to بازار Bazar, one merhileh; and from Bazar to Hysn Mohdi, one merhileh; from Ahwaz to بصي Neher Tiri, one day's journey; and from Sus to بصي Bosi, not so much as one merhileh; and from Sus to بردون Bardoun, one merhileh; and from Sus to matout, one merhileh.

Those are the whole of the distances, and stages in the province of Khuzistan.

زېرا که اهواز و اشکر بریک قېهت نهادهاند رامز برمثلثه آن است \*

<sup>†</sup> Or متوب Matoub, according to the Eton MS.

## ذکر دیار پارس

### Description of the Province of Pars, (or Farsistan---Persia Proper.)

The eastern side of Pars is bounded by the province of اصغهان Kirman: the western side by خورستان Khuzistan and اصغهان Isfahan. On the the north, it has the deserts of خراسان Khorasan, and part of the territories of Isfahan: and it is bounded on the south by the Persian Sea, درياي پارس

We shall describe the whole face of this country, except the smaller villages and hills, which are too numerous and diversified for particular mention.

(Blank page for the Map of Pars.)

## ذكر كورههاي فارس

Account of the Kourehs, or Districts, in the Province of Fars, or Pars.

There are five Kourehs in this province, the most considerable of which is the الدشير دره الصلخ Koureh of Istakhar: الدشير دره المطخ Shiraz and شيران Shiraz and شيران also belongs to this district of Ardeshir, because it was built by him, and was his capital. ارغان Arghan is also a large city. The ما الرغان Koureh Shapour is the smallest of these districts of Pars: the town is called after Shapour, who built it, in the vicinity of

But there are five places in Pars, which they call روسته Zem\*. The signification of this word is, a tribe, or race (Arab. قبيله). One of these is more considerable than the others---the زم حيلويه Zem Heilouieh: this is called نم سنجان Zem Senjan. The second is the زم احبد بن البث Zem of Ahmed ben Leith: it is called Zem†\*\*\*\*. The third is called

<sup>\*</sup> In the Eton MS. there is a title in red ink prefixed to this passage—

"The Zemoums of Fars;" an extraordinary plural of Zem. As this section, and that which follows, afford some curious matter, they are given in the original Persian, at the end of this volume.

<sup>†</sup> The word following Zem in my MS. is rendered illegible by a blot of ink; and in

Zem Ahmed ben Saleh. The fourth is the زم شهريار Zem Shehryar, which they call زم بادنجان Zem Badenjan. The fifth is the زم الحسين الحسين Zem Ahmed ben Alhosein, called زم الحسين Zem Karma; and this is the زم الدشير Zem Ardeshir.

### ذكر جومهاي كردان

#### Account of the Journs of the Curds \*.

THE Joums of the Curds are more than can be exactly numbered; but it is said that in Pars there are above five hundred thousand houses (with or families), which, during winter and summer, remain on the pasture-lands. Some of these Curds maintain two hundred persons, such as shepherds, and labourers, and grooms, and boys or servants, and such like. Their number cannot be ascertained.

the Eton MS. (like too many other proper names) it is written without any diacritical points, thus مواديار and consequently capable of various readings.

\* If the the word Journ had not been too plainly written in this place, and the following passage, I would have altered it to Ekourn, tribe, people, family, &c.— Captain Francklin, in his Tour to Persia (London edition, 1790, octavo, p. 199), mentions "some hundreds of wandering Curds and Turkomans," whom his party met in the vicinity of Persepolis. They were then removing, with their families, flocks, and herds, to the southward of Shiraz; and resembled, in their sun-burnt, tawny complexions, the Gypsics of Europe.

### ذكر رودهاي پارس

#### Account of the Rivers of Pars.

سن فكر دريايها فارس

Of the Lakes of Fars.

The chief Lakes are the درياي بختكان Derayi Bakhtegan, the درياي دشت Deryai Desht, the بحيرة الثو Beheiret (lake) Alsour, and the بحيرة الحربايان Beheiret al Hurbaian.

### ذكر آتشكدههاي فارس

#### Of the Fire-Temples of Fars.

There is not any district, nor any town of Fars, without a Fire-Temple. These are held in high veneration. We shall, hereafter, more minutely describe them. Also, throughout Fars, there are castles in every quarter, one stronger than another, (یکی از دیکر استوارتر). The greater number of them are situated in the district of سیف بنی الصغار Seif beni al Seghar. All these we shall describe in the course of this work, so that they shall be known. "And there are many considerable districts, which possess essential importance, yet have not been much celebrated or spoken of; but we shall notice all these places, and give a concise description of them, in this work\*."

و بسبار ناحبت بزرک هست که در ذات خویش عظمی دارد و نام و ذکر بسبار \* ندان و ما جهده ابن مواضع را باه کنبم و ببار شافی بکویم در بن رساله

# ذكر نواخي كوره اصطخر

Account of the Districts of the Koureh of Istakhar.

The district of Lie Yezd is the most considerable division of the Koureh of Istakhar. There are in it three places with mosques, Lattah, and Meibed, and Mahein. Part of this district was formerly reckoned as belonging to the province of Kirman, but now is included in the territories of Fars.

Of the district, or طسوب Tesouje, the principal towns are Meki, والان Radan, الان Meki, مكي Radan, مكي Radan, كلار Kellar, كورث Kellar, الون Seradsin, المدان Asedan, سودن Serden, المدان Asedan, المان Aselan, المان Aselan, المان Khemardegan, المان Sefli.

## ذكر نواحي اردشير كوره

Account of the Districts of Ardeshir Koureh.

ants or Collectors of the Revenue) of Pars. There are twelve Tesoujes (portions or tracts of land.) In each of these is a district with buildings. Each Tesouje is an عاصلي Aumily (or certain tract under one Aumil or Collector of Revenues.) These twelve Tesoujes are, the Tesouje عنده العليا Kafrahal-aalia, the Tesouje كغيره العليا Kafrah al Sefli, the Tesouje كغيره العليا Hedim, the Tesouje عبير الماليان Taiboul al Kawian, the Tesouje ابنديان Anbarbanan, the Tesouje ابنديان Abendian, the Tesouje شاهر نا Shahrung, the Tesouje طيرا Shehristan, the Tesouje طيرا Tirar, and the Tesouje علسو جنان Shehristan, the Tesouje طيرا Tirar, and the Tesouje علسو جنان Khan.

## ذكر نواحي اردشير خره

Account of the Districts of Ardeshir Khereh.

Jawr and مجيد Memeid. The principal places of these are مانين Memkan, and شهران Shehran, and صيكان Samgan: these have not any oratories or pulpits; neither نادوان Khanifan. نادوان Nadouan, حرس Hemeid, هبيد Derijan, دريجان Hemeid, حرسان سيف بني الصغار ,Sekanat سكانات ,Hormuz هرمز Seif beni al Seghar, المجان Haijan, كومكان Koumgan, Seif al Abi, سيف الابي Heskan, سيف الابي عمارة Deheir Seif Omareh: these places have not pulpits or oratories; but سيراف Siraf has three. بعير Ba-عسدجان ,Wazin وازين Desht كنم Khem خم Asdejan, سفاره Destikan; the chief town is سفاره Sefareh: Laghe- الغرستان Noah Kherik, the chief town of الغرستان Lagheristan; کارزین Shekeir, کارزین Karzein, اسکن Ameden, Semiran, کوران Kouan; کوران Keherjan, a large island.

## ذکر نواحي داراب کرد

### Account of the Territories of Darabgird.

The district of كو Koum has two principal towns, ماله Amadeh and كو Gird; كو Keserisa, طبيسان Tebisan, قصريسا Tebisan, كولمان Tebisan, كولمان Behouleh, كولمان Kirdman, الميان المعاني المعان

## ذكر حدود كوره شاپور

Account of the Borders or Territories of the Koureh Shapour.

باسان ،Hejar حجار ،Kazeroun کازرون ،Shapour شاپور خشت ،Khouaje خواج ،Dertek خواج ،Khouaje درتف ،Khisht حفیه ،Khisht کیاوم ،Keiawem کیاوم Tir Merdan: except Shapour and Kazeroun, all these towns are without pulpits or oratories. المور Nubendgan, المور Nubendgan, المور Bouan, المبر شعب Beinoul, المور Bouan, المبر شعب Beinoul, المبر المغان Derjend, المراب المغان Derjend, الموران Almour, المعان Ambouran, الموران Ambouran, فرطاست Asel, المسكان Ambouran, المهروز Bahalouk, المعروز Bahelsegan, المنادان Arjan, المراب المعان ال

# ذكر نواحي كوره ارغان

Account of the Territories of the Koureh Arghan.

To every زم Zem there is a town and territory, in which resides a chief (ریسي), who collects the tolls and tributes; and in his charge are the guides (بدرقهراهها) upon the roads.

The زم حيلويه Zem Heilouieh is also called سنجان Senjan:

it lies near Isfahan; and one side of it borders the Koureh Istakhar, another the موره ارجان Koureh Arjan. Besides these, it has a boundary (حدود) near Beiza, another near Isfahan, and a third near Khuzistan; one also near the borders of Shapour: and the towns and villages of these different quarters are all reckoned as belonging to this Zem.

The بن صالح Zem Delouan belonged to جين صالح Ebn Saleh: it partly borders on the Koureh Shapour: one border of it lies next Ardeshir, and three boundaries of it turn back on the Koureh Shapour. The Zem אוליבוים Badenjan belonged to Amed ben Leith: it is of the Koureh Ardeshir; one border on the sea, and three on אועביים ושישון Ardeshir Dereh. The Zem אונים ושישון בשישון Seif al Seghar, and one on the Zem שישים ושישון three on the confines of Kirman, and another on the Ardeshir Dereh.

# ذكر زيموم ان<del>ج</del>ا

Account of (other) Zems\* in that Country.

رم بروخي Dermanian, المرانيان Dermanian, كرمانيان Zem Berouhi, من بشر Mohammed ben Besher; the محيد بن بشر Mohammed ben Ishak, تبليد محيد بن السحق Kabilah Mohammed ben Ishak, المحانيان Sebahian, المحانيان Ishakian, مبلايان Aderganian, المحانيان Sheher Kobar, مبلايان Khoruian, مطلسان مطلسان Sheheruban, خريان Shehmarian, مطلسان مطلسان Amutlesan, مبلايان Memalian, مبلايان Semakaman, مبلايان Khalilian. These are what we know of them: but if any person wishes to be informed of all, he must recollect that we have before mentioned (see p. 83), that this people (طايغة) amount to near five hundred thousand families; and one tribe (عبيله) of them goes forth two thousand horsemen; and there is not any tribe of less than an hundred horsemen. Summer and winter they pass on the feeding or pasture lands. A few of their people dwell on the

<sup>\*</sup> It would seem, that in using the word Zem here, and Joum in the chapter where these people are before mentioned, some confusion or mistake has occurred, which I am not at present able to correct, as the Eton MS. agrees with my own.

<sup>†</sup> That the reader may satisfy himself, on the subject of this extraordinary people, I have given the original Persian of the whole passage, in the Appendix.

borders of عرور Sarour and جرور Jarour, and depart not from those places. Their weapons and accoutrements, their numbers, war-horses, and troops, are such that they are able to contend with kings; and it is said that their race is originally Arabian. They have sheep, and mares (or ماديان she asses), and camels, but not so many: and I have heard that this people consist of above one hundred tribes; but I only know between thirty and forty\* of the tribes.

## ذكر حصنهاي پارس

#### Of the Fortresses and Castles of Pars.

<sup>\*</sup> The word ail and, according to that most excellent Dictionary, the Ferbung Borhan Kattee, signifies some, a few, any number from three to nine, &c.

or an ancient castle. الجور Jour has a citadel, but no outworks. Kazeroun, has a kohendez also, with fortifications. الجرد Fesa, has a kohendez, with fortifications. الجرد التجرد Darabjerd has a castle and walls. And I have heard, that in the province of Pars there are more than five celebrated castles, situated in towns and on hills, which no king has ever been able to take. One of them is the castle of Ebn Omareh, قلعه النبي عباره Kelaa Danban. There the family of Omareh used to seize upon every tenth ship. The castle of كادبان العمال المسلط ben Wasel, with his army, nor العباد العمال المسلط ben Masel, were able to take it.

The castle of سعید آباد Saied Abad (the residence of Good Fortune) is one farsang from the Koureh of Istakhar. It was originally called the Castle of اسفندیا Asfendiar. In the time of the Commander of the Faithful, the Prince of the Saints of God, حلی بن ابیطالب Ali ben Abitaleb, to whom be peace! this castle was the residence of علی ابیطالب Zeyad ben Ommiah, and from that circumstance was called after him. In the time of the منصور بن محبد بن جعنر المبية Beni Ommiah, بني المبية ا

Leith, he caused it to be once more demolished; it was, however, again repaired, and they used it as a prison.

The castle of اسكنون Asknoun is supplied with water by a stream flowing from the heights of مانين Manein, and it is very difficult of access. The castle of خودرث Khouderth is situated on the borders of Kam Firouz: it is strong, and difficult of access. The castle of ارجان Arjan is exceedingly strong; and it is impossible for me to describe all the castles which cannot be taken either by force or stratagem.

## ذكر آتشكدها پارس

#### Account of the Fire-Temples of Pars.

There is not any district of this province, nor any village, without a Fire-temple. One, near Shapour, they call Kunbud Kaush\* کازرون At کنبد کاوش Kazeroun there is a Fire-temple, called کنبد کاوش Kheifeh: and another, called کنبد کاوش Mesouban: And in the religion of the Guebres it is thus ordained, that "omnis fœmina quæ tem-" pore graviditatis aut tempore menstruorum, fornicationem seu."

<sup>\*</sup> So written both in the Eton MS. and my own; but it should, probably, have been the Kaus, the name of an ancient king of Persia.

" adulterium fecerit, pura non erit, donec ad Pyræum (seu tem-" plum Ignicolarum) accesserit (et) coram *Heirbed* (Sacerdote) " nuda fuerit et urinâ vaccæ se laverit\*.

## ذكر رودهاي پارس

#### Account of the Rivers of Pars.

The river Tab رود طاب issues from the mountains of Isfahan, near איד, Berje; and, being joined by another stream from the same quarter, at the village of איד, Mes, proceeds to ותجان Arjan, and passes under the bridge called נאט Dekan, and affords water to Pars, and Khuzistan, and תوستاي زم Roustai-Zem, and falls into the sea.

The river Shadgan رود شادکان comes from بارزیک comes from بارزیک waters the villages of بارزیک Deir Aber, and مانیین Manein, and کرتان Desht-Reshtikal, falls into the bitter or salt lake.

The river Doujend رود دوجند comes from جوبندان Jou-

<sup>\*</sup> This is the literal translation of a passage which the reader will find in the original Persian, among the articles of the Appendix.

bendan; and, proceeding to هوران Houran and جالادان Jeladan, falls into the sea. The river رمين Remin, runs from لاهين Khaimaigan to الهين Lahein, and falls into the river of Shapour, موج مايها, and thence proceeds to موج مايها Mouje Maiha, and falls into the sea.

The river Khashein رود خشین issues from the mountains of Dadein; and when it reaches حیفان Heifan, it falls into the river Mouje رود صوح.

The river Sekan رون سکا ن flows from the village of المواد الكان الكان

The river رست Harestek issues from the village of مسيحار Maserm; and, proceeding to the village of مسيحار Mesihar, runs under the bridge of مسول Mesoul, which is an ancient structure of stone; and from that goes on to the village of مربين Karzein joins the river خشين Khashein.

The river کردانی Curdaneh comes from کردان Curdan, from the borders of ارد Aurd\*, or Ord, and derives its name from Cur-

<sup>\*</sup> The wandering Curds or Turcomans, whom Captain FRANCKLIN met in the

dan: it waters the territories of کام فیروز Kam Firouz; and, going by کاسکا کا Kasegan and کاسکا کا Tesoukh, falls into a lake called omru; it is said that this water runs subterraneously into the sea.

The فرواب Foruab comes from the place of the same name, and runs under the يول خراسان Khorasan bridge, near the gates of اصطخر Istakhar. But the rivers are very numerous in this province, and cannot be all described here.

ذكر درياهاي پارس

Of the Lakes of Pars.

The Persian Sea is a bay of that great ocean which extends as far as think, along the coast of Hindoostan. In Persian it is called the Sea of Pars, or of Kirman, because that none of the countries situated on it are more populous, cultivated, or delightful, and because, in ancient times, the kings of Pars were the most powerful and illustrious; and even at this present time the people of Pars are famous in all quarters.

One of the lakes is called \*\*Bakhtegan\*, into which falls vicinity of Persepolis, informed him, that the name of their tribe was \*Ort.—Tour to Persia\*, &c. octavo edition, p. 199.

the river "

Kar, and it reaches to the borders of Kirman. It is in length about twenty farsang, and its waters are salt. This lake is in the Koureh of Istakhar. There is a small lake in the Koureh of Shapour, at the Desht (or waste) of ارزن (or waste) of ارزن (or waste) of ارزن (or waste) of المادة (or waste) of waters are sweet and pleasant; they were at one time dried up; no water remained in this place: all the small sturgeon (ماهي شير) are taken here. There is another small lake in the Koureh of Shapour, near مادة (or waste) of which is about ten farsang. Near Mour the water is bitter, or saltish; and there is much fishing in it.

The lake خيكا العنظل المنظلة Heikan is of bitter water: it is twelve farsang in length. Salt is collected on its banks. It is part of اردشير كوره Ardeshir Koureh, and they say belongs to اردشير كوره Ardeshir Khereh. Its beginning is at the distance of two farsang from Shiraz, and it ends near the borders of Khuzistan. The lake of سفهويه Sefhouiah is near eight farsang in length: it affords much fishing: On its banks are thick forests, and reeds or canes in great abundance: it belongs to the borders of Istakhar.

# ذكر شهرهاي بزرك و بناهاي معروف

Description of the great Cities and remarkable Edifices.

Istakhar\* is a city neither small nor great, more ancient than any city whatsoever of Pars. The extent of it is about one mile; and the sovereigns of Pars had their dwellings there, and Ardeshir resided in that place; and there is a tradition that Solomon, the Prophet (the blessing of God be on him!) used to set out from تبرثه Tabertha† in the morning, and at night arrive at Istakhar. There is in Istakhar a mosque, which they call the Mosque of Solomon, the son of David: and some people affirm that با المحافية المحافية

Beshadour was built by King Shapour. It has strong ramparts, and a ditch with water, in which weeds and thorns grow as high as the waist of a man, so thickly entangled, that one cannot, without considerable difficulty, be extricated

<sup>\*</sup> The reader will find the original Persian of this passage in my " Epitome of the Ancient History of Persia," Appendix, p. 91.

<sup>†</sup> Ot Tiberiah.

from them. This place has four gates; and in the midst of it is a singular hill, or eminence, like a tower or dome. The buildings are of clay.

Jawr was built by Ardeshir. It is said that this place was formerly a small lake, and that Ardeshir, having there obtained a victory over his enemy, desired to build a city on the spot, and ordered the water to be drained away. The walls are of clay. There are four gates: One is called the BabMihr; it leads to the east: another is the باب بهرام Bab Behram, leading to the west. On the right hand is situated the الاروازه هر الله عن Derwazeh Hormuz, or Gate of Hormuz; and on the left the gate of Ardeshir دروازه اردشير This gate was erected by Ardeshir; and from it there is a view of all the districts and territories. Opposite to this is a hill, from which water gushes with great force, and falls into an aqueduct, which was formed of stone and mortar, but is now fallen to ruin. is well supplied with running water; and in the vicinity of each gate there is about a farsang laid out in gardens and pleasuregrounds.

Mohammed ben alcassem Okail, uncle (or cousin-german) of جاء بن يوسف Hejaje ben Yousuf. The productions of every city are brought to Shiraz, and are not taken from that to any place. This was chosen as the station of the army of Islam,

on account of its vicinity to Istakhar, during the war\*. The city was at that time built: it extends about one farsang, and has not any walls. Here is a Divan (Court of Revenue, Tribunal, &c.) and the Collectors of the Revenue go there.

Aberkouh is a plentiful town, about the same size as

<sup>\*</sup> The war which gave the Mussulmans possession of the Persian empire, in the middle of the seventh century of the Christian æra.

<sup>†</sup> Probably for as Katta.

<sup>†</sup> The reader must recollect, that I have only undertaken, in the present volume, a mere translation. The numerous obscurities of the text, I shall endeavour to illustrate in a future work, of which I have given an outline in the Preface.

Istakhar: it has not any trees. رودان Rudan resembles Aberkouh in every respect, but that it produces more fruit, and is better supplied with provisions. Serour is a small town; but plentifully supplied. بيضا Beiza is one of the largest towns in the Koureh of Istakhar: it is a pleasant and well-inhabited place: its walls are white; and it was the station of the Mussulman army at the time of the conquest of Istakhar. From this place they send corn to Shiraz.

# ذكر كوره شاپور

#### Of the Koureh of Shapour.

One of the chief cities in the Koureh Shapour, is Cazeroun. It is about the size of Lubendjan; but Cazeroun is more populous, and stronger, and of better air: the air of Cazeroun is the purest of all Pars. They drink there, wellwater; and have abundance of fruits and crops. Cazeroun and Nubendjan are the most plentiful places of all the Koureh of Shapour.

# ذكر كوره دارابجرد

### Of the Koureh of Darabjerd.

The largest town in the Koureh of Darabjerd is Besa. It is of the same size as Shiraz; and the air of Besa is better than that of Shiraz. In their buildings they use cypress wood. It is an ancient city, with a castle, and walls and ditches. All the productions of a warm and cold climate are to be found there; dates, oranges, &c. All the towns of Darabjerd are near each other.

Meshir Dereh we have already mentioned Shiraz. After that is سیراف Siraf, about as large as Shiraz. Here are very wealthy men, such as merchants, and others, who expend thirty thousand dinars on the building of their houses. There are not any trees immediately about Siraf. There is a mountain on the east of the city which they call جم Jem; this affords fruits and water for the town. Siraf enjoys a warmer climate than any of those other towns.

ارجان Arjan is a considerable city, producing dates and olives in great plenty. From Arjan to the sea is a distance of one mer-

hileh: so that it partakes of the land and sea, of the mountainous and level country.

The greatest cities of Pars are Shiraz, and سبيران Siraf, and ارغان Arghan.

المعنات المعن

# أكر مسافات فارس

#### The Distances of Places in Fars.

From Shiraz to Siraf, five farsang; from Shiraz to Kefer, five farsang; from Kefer to الجنبان Beher, five farsang; from Beher to المنت شوراب Benjeman, five farsang; from Benjeman to كوار Desht Shourab (the waste or desert of bitter water), five farsang; from that to خان داود Khan Daoud (David's Inn), from which there is a desert for about three farsang; from the خان بادید

Badyeh, six farsang; from that to ديهه مي Dhey Mei, six farsang; and from Dhey Mei to سرعقيه Serakiah, six farsang; and from نركا Badergan to تركا Terka, to the خان Khan, four farsang; from that to سيراف Siraf, seven farsang; and from دوبين Doubein to Serakiah: In all, is a distance of sixtyeight farsang.

### راه از شیراز تا جنابه

Road from Shiraz to Jenabah.

From Shiraz to خان شير Khan-Sheir, on the river سرعقيد Sekan, six farsang; from مرعقيد Doubein to مرعقيد Serakiah, four farsang; from Sir Kouh, to the town of توج Touje, twenty-four farsang; from Touje to Jenabah, twelve farsang: In all forty-four farsang \*.

<sup>\*</sup> In this, as in the Nozehat al Coloub, and most other Asiatick Works on Geography, the reader must calculate the distances himself, if he wishes for an accurate total.

### مسافات از شیراز بسرکان

#### Route from Shiraz to Sirgan.

<sup>\*</sup> I must acknowledge, that in this name I have supplied by conjecture the diacritical points of the ya, as in my MS. the word is thus written, ——I had hopes that the Eton MS. might enable me to ascertain the true reading; but I found it in this as in most similar cases, still more unsatisfactory and equivocal than my own, the points being altogether omitted, and the word appearing thus, ——I have noticed in the Preface the various pronunciations of such a character, according to the application of points.

### راه از شیراز تا کنه

#### Road from Shiraz to Kattah\*.

This is the road of Khorasan: From Shiraz to المعلم المدروقات Dukak, six farsang; from Dukak to المعلم المدروقات Istakhar, six farsang; from Istakhar to المعلم المدروقات Pir Kurieh, four farsang; from Pir Kurieh to المدروة المدروقات ال

<sup>\*</sup> This section has been given in the " Epitome of the Ancient History of Persia," p. 91, Appendix.

## ذكر راه از شيراز باصغهان

Account of the Road from Shiraz to Isfahan.

FROM Shiraz to Mezar, nineteen farsang; from Hezar to مانيون Manein, six farsang; from Manein to ركيسا Rekisa, which is the ميد کاه Reseid Gah (the place of watching)\*, six farsang; from Rekisa to Kumar, four farsang; from Kumar to Kesr Aaien, قصر اعين seven farsang; to اصطخران Istakharan, which is a village, seven farsang; from Istakharan to خان اویس Khan Aweis, seven farsang; from Khan Aweis to ديه كوز Dhey Gouz, seven farsang; from Dhey Gouz to of Kereli, eight farsang; from Kereh to خان لنجان Khan Lenjan, seven farsang; and from Khan Lenjan to Isfahan, nine farsang. The borders of Pars extend to the Khan; and from Shiraz to that, is forty-three farsang; and from Shiraz to Isfahan, seventy-two farsang; from Shiraz to of Kehrgan, seven farsang; and from that to خورستان Khurestan, a small town, nine farsang; from Khurestan to a رباط rebat, four farsang; from the rebat to روم Keroum, four farsang; from Keroum to Besa, five farsang; from Besa to the town of de-

<sup>\*</sup> ميدكاه without the ميدكاه would signify " the place of the chace, the hunting-ground," &c.

misan, four farsang; from Temisan to جومه مسلحان Joumeh Mesehan, six farsang; from مرزند خان Merzend Khan to San, four farsang; from San to the village of مان San, four farsang; from San to the village of مان Zem Mohdi, five farsang; from Rousta (the village) to خرخ Firkh, eight farsang; from Firkh to باز Bazem, fourteen farsang. The total from Shiraz, eighty-two farsang.

### راه از شیراز بارجان

#### Road from Shiraz to Arjan.

## فكر مسافات فارس ميان شهرها برزك

Account of the Stages and Distances between the principal Towns of Fars.

Besa to المجاهر والمجاهر المجاهر والمجاهر المجاهر الم

From Kirman to the borders of Isfahan: From رودان Roudan to انار مهری Anar, eighteen farsang; from انار Anar Meherje to میبد Meimed, ten

farsang; from Meimed to عقده Akdeh, ten farsang; from Akdeh to مانيين Manein, fifteen farsang; from Manein to Isfahan, forty-five farsang; from Roudan to Manein, eighty-three farsang.

## ذکر آب و هوا و خاک فارس

Of the Water, and Climate, and Soil of Fars\*.

In the warm region are comprised ارغان Arghan, and الناب المانية الما

<sup>\*</sup> The title of this section is given from the Eton MS.—In mine a blank space is left for it.

To the colder region belong اصطخر Beiza, and المنابق Manein, كام فيروز Aideje and كام فيروز Kam Firouz, and كوره Kellar, and كوره Sersir, and اولنجان Awlenjan, and يزك Yezd, and اولنجان Awlenjan, and يزك Yezd, and اولنجان Serder, and مشكانات Serder, and سرده Setouder, and سنده Setouder, and سنده Meshkanath, and اصطهاجال Astehajan, and بين Berm, and المالية Akleid, المالية Sermek, and many other places, all belong to this cold part of Fars. But Jawr, and Besa, and Shiraz, and المالية Beshadour, and Cazeroun, are nearly alike in climate. The cold region is that in which fruits do not arrive at perfection, and where corn only is produced, such as Yezd, and Rahban.

In the warm places, during the summer season, no bird remains on account of the excessive heat. In some parts of it, flesh, if laid upon the stones, in summer time, will be roasted. The climate of the cold region is very healthy: that of the warm parts is not so good, especially of Darabgird. Arghan enjoys a better air, such as Siraf and Jenabah. Shiraz, and Besa, and Cazeroun, and Jawr, are of a more temperate and salubrious climate. The water at Darabgird is bad.

### ذكر صورت اهل فارس

Of the Persons (also of the Manners, Languages, Religions, and Chief Families) of the People of Fars.

The inhabitants of the warm parts of this province are of slender make, and brown complexions\*, with little hair. In the colder region they are fatter, and have more hair, and their complexions are fairer. And they have three languages: The Parsi (زبان پارسی), which they use in speaking, one to another; though there may be some variations of dialects in different districts, yet it is in fact all the same, and they all understand the language of each other, and none of their expressions or words are unintelligible: The Pehlavi language, نبان پهلوي which was formerly used in writings; this language now requires a commentary نبان تازي which at present is used in the Divans, or Royal Courts of Justice, Revenue, &c.

The dress and ornaments of the princes are, short coats, or tunicks, open before; and large cloaks, or outer garments; small sashes wrapped round the turbans, and swords hung by belts,

<sup>\*</sup> Literally wheat-coloured

with tight boots. The Cazis (or magistrates) wear on their heads caps (a), so that their ears are covered, the end hanging on their shoulders. Their shirts are of a fine texture; but they do not wear boots, nor the outer cloak. The secretaries, or writers (but they do not wear boots, nor the outer cloak and boots, and their habits resemble those of the Arabians.

As to the manners of the people in Pars, those who are the chief men, and who occupy the higher offices in the service of the sovereign, are polite and courteous: they have fine palaces, and are very hospitable. The people, in general, are kind and civil in their manners. The merchants are remarkably covetous, and desirous of wealth. I have heard that there was a certain man of Siraf who had passed forty years at sea, never leaving his ship during that time: whenever he came to a port, he sent some of his people on shore to transact his commercial affairs; and when that business was finished, he sailed on to some other place. The inhabitants of Siraf devote their whole time to commerce and merchandize. The Author of the book says, "I myself saw at this place several persons who possessed four thousand thousand dinars; and there were some who had still more; and their clothes were like those of hired labourers." But the people of Cazeroun and Besa traffick on shore; and they derive their fortunes from this kind of commerce: they are persevering and patient in the acquiring of riches; and the men of Pars, wheresoever they go, are powerful and wealthy.

As to the different religious sects of the people of Pars, those who inhabit the sea-shore are of the same sect as the people of Basrah. From Siraf to Mahi-rooyan, and to Arghan, are nearly all the same. The inhabitants of Jehrem are of the Moatazelite heresy: Those who dwell in the warm region are of seven different sects: and those of the cold region, of Shiraz, and Istakhar, and Besa, are believers in the Sonna (or traditions of Mahommed); and some are like the people of Baghdad, and have the Fetwa, according to the rules of those who follow the Hadith, or holy traditions.

In Pars there are Fire-worshippers, or Guebres (ركبران), and Christians (ترسايان), and some Jews (جبودان); "and the books of the Guebres, their fire temples, and their customs or ceremonies of Guebrism, or Magism, still continue among the people of Pars; and there are not in any country of Islam so many Guebres as in the land of Pars, which has been their capital or chief residence\*."

In the books of the Persians (پارسیان) it is recorded that several of their kings were of Pars, such as Zohak, and Jem, and Feridoun, and others, till the time that Feridoun divided the earth among his sons; and they were the kings of the earth till the time that Zhu'l'karnein (Alexander the Great) came, and slew

<sup>\*</sup> See the original of this passage in the Appendix.

Since the introduction of the true faith (Islam), there have been many illustrious men from this province, (Pars.) One of these was Hormuz, a Guebre, who, in the time of Omar ebn Alkhitab, may God reward him! was taken by Abdallah ben Omar, and put to death.

one of those illustrious men: his piety is celebrated throughout the world: he sought the truth of religion in all quarters, until he found it at Medina, with the prophet, the peace and blessing of God be on him! in consequence of which, Selman became a true believer.

<sup>\*</sup> See the series of all these kings in the "Epitome of the Ancient History of Persia."

<sup>†</sup> Vide D'HERBELOT Bibl. Orient. Art. Selman.

" And there was behind them a king, who forcibly seized on every (sound) ship \*." And to this very time they have soldiers, and plunder on the sea, and pay not tribute to any king: and it was with عبدالله بن احبد الجلندي Abdallah ben Ahmed al Jelendi that عبدالله بن اللبث Omru ben Leith made war for two years; and he did not conquer him until he had called to his assistance two of the family of Omru.

The بني الصغار Beni Alseghar are also of the race of Jelendi بني الصغار It is said that سبف الصغار Seif al-Seghar is called after them. Those we have mentioned are the more ancient kings of Pars.

سامه بن بوي Abu Zeheir was of the family of ابوزهير Sameh ben Boui. سيف بني زهير Seif beni Zeheir was

<sup>\*</sup> This king is before mentioned, p. 12.

realled after him. ابو ساره Abu Sareh, who seized upon Pars, was of this family: he retained possession of Pars until the Khalif مامون Mamoun sent مامون Mohammed ben alashaath against him, when, in the desert of Shiraz, his army was defeated, and himself slain. To جعفر بن ابي زهير Haroun Arrashid gave the viziership. هارون الرشيد الرشيد Muzuffer ben Jaffer Reshak has it, and is Lord of the Scymetar خداوند شهشر Bejerm, belongs to him.

The race of Khanteleh, عنوا خنط الله Sons of Temim: بني تبيم They are of the family of عره بن الديم Arweh ben Adyeh, who crossed over from البني الهيم. After the death of Arweh, they settled in Istakhar, where they accumulated great riches, and lived in splendour. One of them, called عرو Omru, was so wealthy that he purchased a book \* (معملة عنوا على at the price of one thousand dinars, and bequeathed sums of money for religious purposes, and alms, throughout all the cities and provinces of Islam; and the income and taxes of their estates were ten thousand thousand direms.

Omru ben Ibrahim received from the Khalif

<sup>\*</sup> More particularly the Koran.

Mamoun the sovereignty of the sea. After him, مردس بن عمرو Merdas ben Omru, who was called بويلان Bouyellan, possessed such estates, that every year his taxes amounted to three thousand direms. His son, حبد بن واصل Mohammed ben Wasel, was equally rich. The chief of this tribe was عبرو بين عيسه Omru ben Aiseh. At the time the Turks assumed the Khalifat, they desired to remove them from court; and the province of Fars was divided among forty nobles of the Turks, the chief of whom was of Mouled: Having reproved them for their tyrannical conduct and wickedness, they all conspired against him, and sought to kill him: he applied for protection to Merdas, who saved him from those nobles, and sent him to Bagh-ابراهیم بی سیهارا The Turks then gave the command to Ibrahim ben Simara; and عبدالله بن ليحي Abdallah ben Yahia sent a letter, desiring that those nobles might be seized, and put to death. Ibrahim ben Simara took four of them, and slew them; and pardoned the others. From that time forth he was chief of the Turks (ریس و مقدم ترکان) in Pars.

Pars; and عبدالرحين بن مغلاء Abdar'rahman ben Moflah was sent from Baghdad with a great army, and a general, named ما معالم Tashem. In a battle with Mohammed ben Wasel, this Tashem was slain; and Abdar'rahman, being taken prisoner, was put to death. Pars continued in his possession until his kinsman Merdas invited Yacoub ben Leith, who came into Pars,

and defeated Mohammed ben Wasel, who fled from مرو Beiza to Merou. At the time that Mohammed ben Wasel returned from battle with Abdarrahman ben Moflah, Yacoub ben Leith defeated Mohammed, who went to sea (or fell into the sea, ابدریا افتال), and was brought from that to Yacoub: he was confined for some years in a castle; but, whilst Yacoub was absent, having gone to the borders of نیشاپور Nishapour, Mohammed, with a band of the prisoners, got possession of the castle, and Yacoub sent people to put them to death.

The race of Saman الري المارة (the Samanides) are descended from الري المارة Bahram, and Bahram was of خير Kheir in الري المارة المارة

Ismael ben Ahmed ben Asad possessed so extensive an empire, that Khorasan, and Mawarlnahr, and Tabaristan, and Sourkan, and Sourkan, and Sourkan, and Sourkan, and

<sup>\*</sup> See D'HERBELOT Bibl. Orient. Art. Saman and Baharam Giubin.

Rengan, were all under his dominion; at no other time were all these countries or places in the possession of an individual: and he raised himself to such glory and power, that the kings of Cheen and Turkestan were stricken with terror; and he was as renowned in those countries as in the land of Islam. To him succeeded نصر بن احبد Nasser ben Ahmed. In his time nobody could oppose or controul his sway.

was of the tribe of علي بن الحسين بن بشر Ali ben Alhosein ben Bashr was of the tribe of ازد Azd, which dwelt at Bokharah. He entered Pars, and acquired power, until Yacoub ben Leith opposed him in battle, and overcame him at قنطره Kantereh, a place near Shiraz. He was taken prisoner, and for some time confined, and after that put to death.

The kings of the Zems إلى المناهان زمهاي: These kings had in their courts not less than a thousand horsemen. The زم مسجان Zem Mesejan, which was called the Zem of Jelouiah al mehrjan ben Ruzbah بالمان المناهاية المن

brother of Budolf. Then Budolf came and slew him, and cut off his head; and the family of Budolf, as long as they existed, considered this head as lucky, and productive of good fortune to them. For some time they put it on a spear, and bore it about in front of the army. The skull was set in silver, and continued till the time that عبرو بن ليث Omru ben Leith defeated عبرو بن عبد العزيز Ahmed ben abdalaziz, when that curiosity having fallen into his hands, he ordered it to be broken. The government of this Zem is still in the hands of the family of Jelouiah.

The زم دیوان Zem Divan: The chief of this was Azad Murd of Kouhestan آزاد صرد کوهستاني The government of this still continues in his family; and it was محمد بن ابرهيم Mohammed ben Ibrahim who drew forth an army against Azad Murd, until at last he fled before him.

The زم کاریان Zem Karian is in possession of the race of Soffar (ال صغار). Their chief is حجر بن احمد بن الحسن Hajer ben Ahmed ben Alhassan.

The زم بادنجان Zem Badenjan: the chief of this was Shehriar. Now it has passed to موسي ابراهيم Musa Ibrahim. Some of this tribe have removed from Pars to Isfahan: their estates in Pars are very considerable, and the government is still in their family.

Of the Debiran (دبيران Writers or Secretaries) of Pars, who were illustrious there, was عبد الحبيد بن الحبيد بن الحبيد بن الحبيد بن الحبيد ال

he dwelt in Basrah; and was slain there in the time of منصور Mansour. The occasion of this was as follows: he had given a passport, or letter of security, for عبدالله بن علي بن منصور Abdallah ben Ali ben Mansour; and in it was written. "If this " promise of protection should not be observed, or if violence should be offered to him, Mussulmans shall nevertheless be free " from any blame." Mansour, enraged at this, sent an order to the Aumil (or Chief Collector of Revenue) at Basrah, that he should privately destroy Abdallah ben al Mefakaa.

Istakhar: he resided at Basrah, and died at Shiraz, where his tomb is. He composed a Treatise on Grammar.

A great many officers of the Khalif's Divans (or Courts of Justice, Revenue, &c.) were of Pars; some viziers, such as the Barmeks (Barmecides). At all times the offices of state were filled by men from Pars, who are peculiarly qualified for those situations, because they are rendered so expert in business, by the multiplicity and various forms of their Courts and Tribu-

nals, that one person will discharge the functions of several difficult offices. I have not seen any others who were so universally acquainted with business, except two or three: معلي بن النصر Maali ben al Nasser, who was secretary to المعاني ال

Bedar Hedaf ben Zerar al Mazeni was fifty years employed in the Divans, and lived six years after he became blind. هامان بين بهرام Haman ben Behram was of Shiraz, and belonged to the Divan of Ali ben al hosein ben Basher: علي بين الحسين بين بشر he was afterwards transferred to the Divan of محيد بين واصل he was afterwards transferred to the Divan of محيد بين واصل ho-hammed ben Wasel, and superintended every Divan except that of Ambassadors.

named ابو سعید Hosein ben Abdallah, who was surnamed ابو سعید Abu Saied; his proper name was Abdallah ben Almerzian عبدالله بن الهرزیان He was originally of Besa, and dwelt at Shiraz, and traced his descent, by the mother's side, from the race of مروان Merwan: he was introduced into the Divans of Pars, and resided at انخارا Bokhara.

There is a race or family in Pars, called the اهل بيوت Ahil Biout, to whom the business of the Divans belongs by hereditary right. The family of حبيب مدرك Habib Medrek, and the

family of Fazl, the son of that Habib, are of this tribe, which is originally of كم فيروز Kam Firouz. They settled at Shiraz, and managed important matters, and became great; and the Khalif Mamoun invited معنص Medrek ben Habib to Baghdad, and held him in high esteem. His death happened in Baghdad, in the time of معنص Motazem. It is said that يحي اكثر Yahia Aksem hired some person to murder him privately.

The race of the Beni Sefar باني صغار Bamlah. المجدد Yahia, and باهاله Abdarrahman, and عبدالرحين Abdallah, of the children of Mohammed ben Ismael عبدالله بعدل السعيل, resided in Pars during the reign of Mamoun, and filled the offices of the Divan. The family of عبرنان بن زاویه Merzban ben Zawieh of Shiraz. اهرزبان بن زاویه Hassan Merzban hindar ben Mohammed Wasel. After him was عقوب بن لیث البرزبان البرزبان البرزبان البرزبان المولاد المعقوب بن سهیل بن البرزبان البرزبان البرزبان Hareth Feriaoun. There was not any family more ancient or more great than the race of مرزبان بن فراسداد Merzban ben Ferasdad.

ابو سعید بن الحسن بن عبدالله نصر بن منصور بن ابو سعید بن الحسن بن عبدالله نصر بن منصور بن حداد Abu Saied al Hassan, ben Abdallah Nasser ben Mansour, ben al merzban Ahmed ben Hedad, at this time conducts the business of the Divan; and Merdshad ben ali

Merdshad مردشاد بن علي مردشاد and the sons of Hassan, and Ahmed, are Aumils of the Divan. احسين و احبد Many other men of Pars have arrived at high religious dignity in various places.

Hosein ben Mansour al Hellah حسين بن منصور الحلاح was of Beiza. He was a man of probity, and virtue, and wisdom; and arrived at considerable eminence. He said, "Whosoever "honestly strives with all his heart, and, separating himself from "the allurements of pleasure, shall hold fast the bridle of sensual "desire, and patiently wait, shall ascend to the court of honours " by the steps of uprightness, and gradually be purified from the "infirmities of human nature; or if human nature should occa-"sionally shew itself in him, it will be such as was imparted to "Mary the Virgin, by the power of the spirit of Almighty God, "the fruit of which was Jesus, on whom be peace! All that "such a man shall utter, will be, as it were, the voice of the "Lord; and all his actions, as it were, divine; and all his com-"mands like those of Heaven." In this manner spoke Hosein ben Mansour, and preached to all the people about him, till many of the viziers and officers of the Divan began to imitate him; and he gained influence over the nobles and princes of Irak, and Jezireh, and Jebal, and Rei. He would not return to Pars; and meditating on his own business, he went to Baghdad, and was in the palace of the Khalif, and had attendants, porters, and slaves, till at length he was hanged alive.

Hassan, surnamed ابو سعيد Abu Saied, was of low origin. He introduced the heresy of the ترسطيان Karmestians. Having gone to Bahrein on mercantile business, he preached to the people of Arabia, and great numbers followed him; and he acquired such power that he defeated armies, and took a castle from the people of عبان Oman, and seized some towns of Arabia; but was at last slain.

into the road of the hadjes, or pilgrims going to Mecca, and robbed and slew them: and at last proceeded to such lengths, that he plundered the treasures of the Kaaba, and killed the pious men who devoted themselves there to incessant prayer. In consequence of this, — Hejaje ordered his kinsmen to be seized, and brought to Shiraz: they were kept a while in confinement; but, being men of good character, were not made responsible for his offences.

# ذكر بناهاي غرايب پارس

Account of the most extraordinary Edifices in Pars, (and other Curiosities.)

In the territory of | Istakhar is a great building, with statues carved in stone; and there, also, are inscriptions, and

paintings. It is said that this was a temple of Solomon, to whom be peace! and that it was built by the Dives, or Demons: similar edifices are in Syria, and Baalbeck, and Egypt.

In the territory of Istakhar, also, there is a kind of apple, half of which is sweet, and half sour. Merdas ben Omru mentioned this circumstance to Hassan Reja: he denied the possibility of it, and Merdas sent and caused one to be brought, and shewed it to him\*.

At the village of Abdar'rahman on there is a certain great pit, the bottom of which is dry all the year, except at the season for watering the fields, when water issues from it, and serves for the purposes of agriculture and for drinking. When it is not any longer necessary for the husbandman's use, the water disappears.

In the territory of شاپور Shapour, there is a mountain; and in that mountain are the statues of all the kings, and generals, and high priests (موبد Moubed), and illustrious men, who have existed in Pars: "And in that place are some persons who have representations of them, and the stories of them written †;" and this tribe belongs to the territory of ارغان Arghan, at Hysn Mohdi مردي مردي.

<sup>\*</sup> See the Persian of this and the preceding passage in the Appendix.

انجا كساني هستند كه صورتها و قصها ايشان نبشته دارند ا

At the city of جور Jawr, near the northern gate, is a pond, or pool of water, in which a brazen vessel is so placed, that, from a hole in it, the water issues with great violence.

In the vicinity of ابرقوه Aberkouh are considerable heaps of ashes. The common people say, that here was the fire of Nimrod (into which he caused Abraham to be thrown.) But this is not true: the fact is, that Nimrod, and the kings of Canaan, dwelt in the land of Babylon.

In the Koureh of Arghan, at the village called Sahil al Areb, there is a well, from which proceeds water enough to turn a mill, and water the fields. The people here say, that they have made various efforts to ascertain the depth of this well, but have not ever been able to reach the bottom.

In the Koureh of رستاف الرستاف Rostak ar'rostak, there is a place between two hills, from which smoke constantly issues; and it is said, that if a bird should fly near that place, it would drop down.

In the دشت وارین Desht-Varein, there is a village called خسروهین Khosruhein, in which there is not any tree. Here is a family, of whose sorceries and magick I have heard such an anecdote as cannot be repeated.

In ارد شير دره Ardeshir Dereh, near the gate of Shiraz, is a fountain, of which they drink the water as a purgative: one cup full operates once upon the body; two cups full, twice: if one drinks many, it occasions vomitings, and excessive evacuations.

Near Arghan, on the borders of Khuzistan, is a remarkable pile, or heap, called the "Tel Deilemi, with a vault or recess, two hundred paces broad, and so high that a man, mounted on a mule, with a standard in his hand, cannot reach the top.

In the territory of Souan, there is a certain flower, which they eat green, like the leaves of the siccolar Chukender.

In the territory of Shiraz there is a plant, or herb, which they call سوسن نرکس Susen Nergus, (the Lily Narcissus.)

Near وارين Varein there is a river, called in it, it becomes green.

# فكر آنجه از و لايت فارس بر آيد از متاعهاي

#### Account of the Commodities and Productions of Fars

The rose-water of Shiraz is most remarkably excellent, and highly esteemed in all parts of the world. It is chiefly made at Appendix, and Sent by sea to Hejaz, and Hejaz, and Hejaz, and Khorasan. Here also is made oil, better than that of any other place, except the oil of Kheiri بروغن خبري, and that of Cufah.

At Sinir, and Sinir, a

At ابرقوه Aberkouh they manufacture clothes of silk and cotton; at جبدجان Jehrem, fine carpets. At عبدجان Desht-i-Varein,

they make beautiful tapestry and carpets. Besa is remarkable for needle-work; and they excel there, in respect to that art, the people of قرقوب Corcoub.

At willing Siraf they abound in marine productions, and commodities brought by sea; such as aloes, ambergris, camphire, pearls, canes, ivory, and ebony: pepper, sandal, and various kinds of drugs and medicines, are sent from that place to all quarters of the world; and in this city there are such wealthy merchants, that several of them possess fortunes of sixty thousand thousand direms; and I have seen them.

At افارسک Arghan, in the village called افارسک Afaresk, they make such excellent دوشاب doushab (syrup), that no other place can equal it in that respect, except سیالی Seilan.

At אונעפט Kazeroun there is a certain species of date, called which they send into Irak and Isfahan. At בישלעט Darabgird, in the ditches which surround the town, there is a certain fish extremely pleasing to the taste, without any bone.

In the vicinity of Darabgird, mummy is found. Once every year they open the place where it is produced, and a certain quantity of it is taken for the king's use, in presence of confidential persons, who then seal up the place. And in the ter-

ritory of Darabgird there are hills of salt, white, black, yellow and green.

In the land of Pars there are mines of silver, and iron, and lead, and sulphur, and naphta. The silver is scarce, and found in the cold region called with Manein. Iron is brought from the mountains of Istakhar, and from the place called Darabgird.

The striped stuffs of Shiraz are well known; and in the Koureh of Istakhar they manufacture fine linen.

### ذكر نغود اهل فارس

Of the Money, the Weights, and Measures, of the People of Fars.

In buying and selling, they use direms and dinars: but since the time of the Kesris\*, to the present day, there has not been any coinage of direms in Pars, unless in the name of the Emir al Moumenin امير الهومنين Commander of the Faithful.

\* The fourth Dynasty of Persian kings, or the Sassanides are called the Akasreh or Kesris; of these Noushirvan was peculiarly styled Kesri: in his reign Mohammed was born. The last of this Dynasty was Yezdegerd, who died Anno Hegiræ 32, (A.D. 652.)

In Pars the weight of the direm is two مثنا methkals. The stone (سنت) is of two kinds, great and small: the great stone is one mun (منن) a thousand and forty direms, like the stone of Ardebil سنت اردبيل; the small stone is the stone of Baghdad and the stone of بينت اردبيل; Beiza, one mun eight hundred direms. At Istakhar four hundred direms make the stone. At منت Behreh, two hundred and eighty direms; at Shapour, three hundred direms; and at اردشير خره Ardeshir Khereh, two hundred and forty direms.

The تغييز kefiz; and a kefiz, sixteen رطل rotels, a little more or less. The jereib is one hundred and thirty rotels; and that is divided into half, third, and quarter. The jereib of Istakhar is half the jereib of Shiraz. The measure or weight (کیبل) of Beiza is more than that of Istakhar by about a tenth and half a tenth; and the measure of Kam Firouz is greater than that of Beiza, by about one tenth. The measure of Arghan exceeds that of Shiraz by a fourth: and the measure of Kazeroun and of Shapour is a sixteenth more.

## ذكر ابواب الهال

Account of the Gates of Wealth, or the manner of raising the Revenue.

THE gates of wealth, or those by which money is supplied in the Divans, are the taxes or tribute: a tenth on ships; a fifth on the mines, on corn, fodder, the mint, the roads, the canals, fruits, iced waters, salt, &c.

The tribute of lands is of three kinds: by division, and by regulations and statutes. All the proportions are exactly ascertained, and admit not of any diminution. Whether the ground be tilled, or not tilled, the measurements and divisions take place: if the ground is cultivated, it pays tribute; if not cultivated, it is so much lost.

The greater part of the country is subject to measurement, as far as the Zems are. The taxes of Shiraz are more considerable, in proportion as their jereib is the great jereib for such things as wheat and barley. The jereib is two hundred and thirty-seven direms. The garden jereib is one thousand four hundred and twenty-five direms. The small jereib is sixty guz, of the king's cubit or yard ( $\dot{c}$ ); and the king's cubit is nine

تبضة kebsets, or handfuls. The great tax is the tax of Shiraz, because جعفر بين ابي زهير Jaffer ben Abi Zoheir spoke to Haroun Ar'rasheid on the subject, and he ordered that a third and a fourth should be paid. The tribute of Istakhar is not so considerable as that of Shiraz.

The tax of division is of two kinds. The better is that of the Emir al Moumenin Omar, (may God reward him!) and the other khalifs, which divides into tens, threes, and fours. These are taxes paid on the products of agriculture, and various other duties and tributes, nearly the same as in other countries.

In all Pars there is not any mint, except at Shiraz. The land belongs to the sovereign: he lets it out to farm at certain rents. There was not any tax in Pars on shops, or work-houses, or gardens, or trees. علي بن عيس علي Ali ben Isa laid a tax on them in the year 302\*.

<sup>\*</sup> A. D. 914-most probably our author's own time.

# ذكر بالاد كرمان

#### Of the Province of Kirman.

To the east of Kirman lie the land of Makran, and the deserts of that country, and Bahrein (the two seas), on the borders of Holouje. To the west of Kirman lies the land of Pars, which we have before described. On the north are the deserts of Khorasan and Sejestan; and on the south the Persian sea and Sejestan; and, in a corner, a part of Pars.

In the region of Kirman the climate is both warm and cold. The fruits are of all kinds; chiefly those of the warm climates. Part of Kirman is bordered by the sea. Here are their harbours and ports, which are subject to excessive heat, such as Aroun, and some others; and the air in general is not pure.

Now we proceed to describe the cities and mountains of Kirman, and to lay before the reader a map of that province, such as we have seen it.

(Page left blank for a map of Kirman.)

بركان Sirgan, بيركان الميركان Bam, بيركان Bam, هرمز Bouhin: these cities are, by some, reckoned as belonging to Pars; by others to Kirman. مزرقان Jiroukan, مزرقان Mezer-kan, معون Keri, معون Maaun.

The mountains of قارن Karen: ایغان Aikan, ایغان Deher Houmah, are by some assigned to کوهستان ابو غانم Kouhestan abou Ghanem. Between Hormuz and Jireft are the towns of منوجان Merzingan, منوجان Merzingan, منوجان Aikan, منوجان Merzingan, منوجان Aikan, عرفتان ابو غانم Merzingan, منوجان Aikan, عرفتان ابو غانم Merzingan, منوجان Aikan, عرفتان ابو غانم Kouhestan abou Ghanem. Between Hormuz and Jireft are the towns of Merzingan, منوجان Aikan, عرفتان ابو غانم Kouhestan abou Ghanem.

In Kirman there is not any lake or great river: there is that bay, or gulph, called the Persian Sea, which comes from the ocean near Hormuz; the water is salt, and ships pass on it to and fro. In parts of Kirman there are several mines.

# ذكر كوههاي كرمان

Of the Mountains of Kirman, (the Inhabitants, and Chief Cities.)

The mountains of تغف Kefes lie on the southern border, near the sea. To the north, near the borders of Jireft, are برودان Rudan and the Kouhestan, or hilly country of ابوغانه Abughanem. On the east is خواس Khouas, and the desert extending towards Kefes, and the province of Makran. On the south of that is بلوج Bolouje, or Bolouche, and the borders of Mirjan مبرجان

In the mountains near Hormuz, it is said, there is much cultivated land, and cattle, and many strong places. On every mountain there is a chief: and they have an allowance from the Sultan or Sovereign; yet they infest the roads of Kirman, and as far as the borders of Fars and of Sejestan: they commit their robberies on foot; and it is said that their race is of Arabian origin, and that they have accumulated vast wealth. "The Boloujes, are "in the desert of Mount Kefes and Kefes in the "Parsi language is Kouje; and they call these two people "Koujes and Boloujes. The Boloujes are people who dwell

" in the desert \*: they infest the roads, and have not respect for any person."

The mountains of Aaren belong to the cold region of Kirman: they are fertile and strong; snow falls on them: and in the time of the Guebres, or Fire-worshippers, they used to come down from these mountains and rob; but in the reign of the Abbassides they became converts to the true religion, and have kept their hands from evil actions. These mountains afford mines of iron. The mountains of the silver mines are near the borders of Jireft, and extend to the pass of Alexandrian from that to the silver mountains is a journey of two merhileh. There are pleasant and fertile valleys, with small towns, and many delightful villas.

The warm part of Kirman is more extensive than the cold; insomuch that there is not above one-fourth of the province liable to the cold, from the borders of with Sirgan to the desert, in the vicinity of Bam. The warm region extends from the borders of Hormuz to Makran, and to the confines of Pars, and of Sirgan, throughout Hormuz, and wife Miougan, and Jireft,

<sup>\*</sup> The epithet Sehra Nishin (See Appendix) is sometimes used to express a solitary retired man, a hermit, &c. The Ferhung Borhan Kattea informs us, that Bolouche is the name of a people inhabiting the desert (قومي ضحراني); also the name of a country of Iran or Persia. I write the name Bolouche, on the authority of this excellent dictionary, which accents the first syllable with damma, and describes the last letter shim Farsi.

and the hills of کوی Kouje, and the کشت ویران desht viran, or "the dreary waste;" also throughout Bam and the desert, and to the borders of Kirman, and to خیص Kheis.

The inhabitants of Kirman are lean and slender, with brown complexions\*. Towards the west of Jireft, snow falls. Among the hills of silver, and as far as Derban to Jireft, and likewise from before the hill of Parem to near Jireft, and the place called Derman, there runs a considerable river, with such a rapid stream, that it is not to be crossed without difficulty: it turns about twenty mills.

المورز Hormuz is the emporium of the merchants in Kirman, and their chief sea-port: it has mosques and market places, and the merchants reside in the suburbs.

المجرونت Jireft is in extent nearly two miles; it is situated near the sea: here they enjoy at once all the productions of both warm and cold climates.

Bam is a considerable town, with extensive suburbs. Prayers are said on the chief festivals, in three different great mosques, and there is a small one in the market-place. Some of the people are of the Sonnite sect. In the castle of the city there is another mosque, with a publick treasury, and other offices.

<sup>\*</sup> Literally wheat-coloured

The town of سيركان Sirgan is watered by subterraneous trenches or aqueducts: in the suburbs they raise water from wells. This is the largest of all the cities in Kirman. The inhabitants are observers of the Hadith, (or holy traditions.) The people of بوغاني Rudbar, الوفيان Kohestan, Bou Ghanem, and بوغاني Bolouje, are all of the Shiah sect: and from the borders of المنابعة Maaoun, and المنابعة Lashgird, to the territories of Hormuz, the people are industrious and honest; they cultivate sugar, and eat bread made of millet (الرزية). They give one tenth of their dates to the king, like the people of Basrah: and whatever dates are shaken from the trees by the wind, they do not touch, but leave them for those who have not any, or for travellers: and it happened one year, that half the dates were thus blown off the trees, yet the owner did not take one of them.

The territory of Roulest is a dry soil. The people are, for the greater part, robbers and plunderers. There are a town and a village on the sea-coast, where they catch fish. It is a stage on the road to Pars.

The language of the inhabitants of Kirman is the Persian; but the Kouches have another language, and also the Bolouches.

Fine linen and striped stuffs are manufactured at ¿¿¿ Zareid, and are sent into Pars and Irak.

The خواس Khouas are a tribe of the desert: they have camels, and date trees; and their houses are made of reeds.

# ذكر مسافات كرمان

#### The Distances of Places in Kirman.

FROM שבל Sirgan to אונים Kahoun, two merhileh; from Kahoun to ביילוים Husnabad, two farsang; from Husnabad to תלום Reshak, two merhileh: from Sirgan to Roudan Hemed לעטלים, four farsang; from Hemed to ענילים אונים, four farsang; from Hemed to אונים אונים Abaus, one merhileh: from that to Roudan, one merhileh: from Sirgan to תום היים Rebat Shirkan, two long merhileh.

On the road of براب براب Bam, one goes from Sirgan to براب Behar, one merhileh; from that to براب Behar, one merhileh; and to غيرا Hebab, one merhileh: to غيرا Ghira, one merhileh: to برابي Rabein, one merhileh. One goes to a town on the Bam road; and, from that turning back on the right hand, one comes to the village of براب برابي Jireft, one merhileh; from Jireft to the Silver-hills, one merhileh; from them to ازرباي Azerbai, one merhileh; from that to Jireft, one merhileh; from Sirgan to بردسير Ber-

dasir, two merhileh; from Berdasir, that is, واشير Vashir, to خروك Khemrud, one long merhileh; and from Khemrud to Zareid, one merhileh; and from Zareid to the desert, one long merhileh.

On the road from Sirgan to خبص Khebes, one first goes to Rermashir, one merhileh: from Bermashir to برماشير Beherje, one merhileh; this is on the skirts of the desert: from Bam to Jireft, one merhileh.

The road of Jireft to Pars is, from Jireft to معون Maaoun, two merhileh; to کاشکرد Kashgird, one merhileh; from Kashgird to موروان Sourdan to موروان Jirouan, one farsang; from Jirouan to جیروان Kesisan, one; to رویین Roubin, one merhileh; to بارم Barem, one merhileh.

The distances on the road from Jireft to Hormuz are these: From Jireft to Kashgird, and from that, going on the left hand, to كونين Kounein, one merhileh; from Kounein to بهرونكان Menunjan, one; from that to Hormuz, one merhileh; from Hormuz to the city (به Shehr) and the sea-side, one merhileh.

These are all the roads and distances of Kirman. After this,

we shall proceed to speak of the Land of سند Sind, and part of هند Hind, if God permit.

## ذكر بلاه هند و بعضي از هند

Of the Country of Sind, and part of Hind.

We proceed to describe the land of Sind, and some part of Hind, and the country of مكران Makran, and مكران Touran, and ما المادي Nedeheh, and the bordering territories which belong to the possessors of Islam.

The eastern boundary of these regions is the Persian Sea. On the western side lie Kirman, and the deserts of Sejestan, and some territories of that province. On the north is the land of Hind, and its territories. The southern boundaries are the deserts of Makran, and the territory of the Bolouches; and a part of this borders on the Persian Sea, which is winding and curved on these confines.

Now we shall lay before the reader a map of those parts of Hind and Sind, and describe the curious and extraordinary places of them. Some parts belong to Guebres (رنبران), and a greater portion of this country to کافران Kafers (Infidels) and Idolaters

(بت پرستان); a minute description of these places would, therefore, be unnecessary and unprofitable.

(Blank page for a Map of Sind and Hind.)

ذكر شهرهاكه دراين اقليم انتاده است

Of the Cities and Towns situated in these Countries.

الس Rasek, الس Kesrbend, وترمون Fermoun, السك Meski, الس Meski, مسكي Kesrbend, تلعرم Kelaahereh قصربند Kelaahereh مسكي Meski, المال Meil, الرمايل Armaiel. Of طوران Touran the towns are, سوره Mehali, كيبركامان Kibrkaman, ميس Sureh, تندابيل منصوره Kandabil. The other cities of Sind are, منصوره Mansourah, which they call سنديه Sindiah, كنبركامان Danbul, مروي Meroui, ايري Airi, ايري Beherje, مانوي Meshari, مسواهي Sedusan.

There are ميدون Seidan, ميدون Meimoun, ميدون Multan, Heidour; names of cities in Sind and part of Hind. These, for the greater part, are inhabited by Infidels: but there are, in this country, some Mussulmans, who have mosques, and on stated days read the Khutbah: and the Indian sovereign who dwells here has a very extensive empire.

The city of Mansourah is about a mile in breadth, and as much in length; and a bay or arm of the river Mihran passes by it, and renders it like an island. The inhabitants of Mansoureh are of the descendants of عبارابی السود Hebar ebn Alasoud. He took the place, and it continues till this time in the possession of his family. It enjoys a warm climate, and produces dates, apples, and pears, and a fruit resembling the peach: it is a place abounding in provisions. Their coins are the خاصوری Kaheri, every direm of which is equivalent to (or weighs) fifty direms; and another of silver, which they call خاصوری Tautooi, one direm of which is fifty direms; they also use gold in their commercial intercourse. Their dress and habits resemble those of the people of Irak; but their kings affect the appearance of Indian kings, and wear pendants in their ears.

The city of Moultan is about half the size of Mansoureh. It is called the "Golden House;" for there is in the city a certain idol, to which the Indians of the country come as on a religious pilgrimage, every year, and bring great riches with them; and those who pray in the temple of this idol must pay a tribute. This temple is situated in the centre of Moultan; and in the middle of the temple there is a great cupola or dome. All round this building are various houses, in which the servants and attendants of the idol reside. Moultan is not reckoned as belonging to Hindoostan; but there is in it a race of idolaters who worship in this temple. The idol is made in the form of a man, with the feet

on a bench, formed of tiles, or bricks and mortar: it is clothed in a red garment, resembling Morocco leather (with ), and no part of the body is to be seen except the two eyes. Some people say the body is made of wood; but they do not permit any one to see more of it than the eyes, which are composed of precious stones. On the head is a diadem of gold. It sits upon a square throne, the hands resting on the knees.

All the riches which are brought to this idol from Hindoostan, are taken by the Imir of Moultan, who distributes a portion among the servants of the temple. When the Indians come there in a hostile manner, and endeavour to carry off the idol from them, the people of Moultan take it forth, and seem to make preparations for breaking and burning it; when the Indians perceive that, they desist from fighting, and return back. If it were not for this circumstance, the Indians would destroy Moultan. There is here a castle, or citadel; but Mansoureh is more populous and improved.

Moultan was styled the بيت الزهب Beit Alzahab, or Golden House, because the Mussulmans were in great distress when they seized on this town, and found in it vast quantities of gold, and acquired power. About half a farsang from the town is a villa, in which resides the Emir of Moultan—on the appointed festivals he goes into the town—he is a تريشي Coreishi of the children of Sam the son of Noah, who conquered Moultan;

and he is called the Emir of that place. He has not any power over Mansourah; but the Khutbah is read in the name of the Khalif.

Besmeid is a small town. Besmeid, and Moultan, and Chendvar, are situated on the eastern side of the river of Moultan, each at the distance of one farsang from the bank of the river. The water used in these towns is well-water.

المنبل Danbul is situated on the eastern side of the river المائية Mihran, on the sea coast; it is the port of this country. In the cultivation of their lands, the inhabitants do not use water. It is a barren place; but people dwell there for the convenience of transacting mercantile business.

mesouai, and سدوسان Belevie, and بيارون Beherje, and بيارون Beherje, and مسواي Beherje, and هسواي Helbeh, are situated on the western side of the river Mihran. دالوي Andi and اندي Daloui are both on the eastern side of it, at a distance from the river, in going from Mansoureh to Moultan.

Baloui is situated on the banks of the river Mihran, near a bay, formed by that river behind Mansoureh. Famhel is a town on the first borders of Hindoostan.

مانه Manah is a small town, built by مانه Ab-dalaziz Hebareh, the ancestor of that race which took Mansourah.

and Mekran, and Moultan, and the towns of Mansoureh. This territory lies on the west of the river Mihran. It is a place remarkable for camels. The chief town of this district is a place of much commerce; it is called تندابيل Kandabil. The men of this town resemble those of the desert; they have houses constructed of reeds, along the banks of the river Mihran, as far as the borders of Moultan, and to the sea side; and between Mihran and Famhel they have pasture lands and meadows. They are a numerous tribe. Famhel, and Sedousan, and معنون Keniabeh; all four have mosques, in which the religious ceremonies of Islam are publickly performed: there are great quantities of the Indian wall-nut (کوزهندی), and of the fruit called موز Mouz, with various kinds of herbs, and much honey.

اهوت Rahouk and کلوان Kelwan are two districts between ارمایل Armaiel and کلوان Kair: both these are without water: they abound in cattle.

الموران Touran is a little district, with many small villages and hamlets belonging to it. احبد بن معمر Ahmed ben Maamr

possesses them, and the Khutbah is read in the Khalif's name. The town in which he resides is a considerable place, well supplied with provisions, and abounding in fruits; it is never subject to cold weather. Between with Maniah and Famhel there is a desert; also between Famhel and with Keniabah.

sulmans and Indians are intermixed. In this place the only garment they wear is the ازار azar, or sash round the middle, as the heat renders all others unnecessary: it is also the custom at Moultan. In the province of Makran they speak the Persian and Makrani languages. The merchants wear the cloak and turban.

Makran is an extensive country, but liable to scarcity and want of provisions. المعنى بن عسى بن عسى Hosein ben Isa ben Maadan took possession of the district called Mihra, and dwelt in the town of كير Kair, which is as large as Moultan, and a good harbour: it has many date trees: in the territory of it is a well called the "Well of Makran." It is the largest town in Makran.

There is a district called خروج Kherouje, the capital of which is السك Rasek, and there is a village belonging to it called المان Herman: these places belong to خافر بين رجا Zefer ben Reja, and the Khutbah is read in the name of the Khalif. His territory extends near three merhileh; it affords some hundred of

date trees, and furnishes نانید Faneid (a kind of sweet paste or candied cakes), to all quarters; its villages border on those of the province of Kirman, at the place called مسكنى Meskeni.

within two menzils: from Resasil to the sea is half a farsang.

تندابيل Kandabil is a considerable city situated in the desert. کيرکانان Kirkanan is another large town in the desert.

In the district of ازند Azend the Mussulmans and infidels are all intermixed. Here they have cattle and gardens. The name of a man who took this place was نابل Naiel (or نابل Nabul), and it is called after him.

## ذكر مسافات ديار سند

#### Distances of Places in Sind.

FROM بین Bein to بین Kebr, five merhileh; from Kebr to Fetrioun, two merhileh; and if one goes from the road of Fetrioun, by the road of Makran, it is the same distance: from Fetrioun to من Derek, three merhileh; from that to من Med, one merhileh; from Med to بن Kebr تصر Kebr

de ارمایل Armaiel, six merhileh; from Mansoureh to Touran, fifteen merhileh; from قصدان Kesdan to Moultan, twenty merhileh. Kesdan is the chief town of Touran. From Mansourah to the borders of www Nedeheh, five merhileh; and from Kebr, which is the residence of Isa ben Maadan, to out Nedeh, ten merhileh; from Nedeh to ..... Bein, fifteen merhileh; from Bein to Kesdan, twelve merhileh; from ندهه سولتان Nedeheh of Moultan, to the extremity of the borders of Tetar, which they call بالس Bales, ten merhileh; and when one goes from Mansourah towards Nedeheh, to سلاوسان Sedusan, the way is by the bank of the river Mihran. From Kandabil to مسبح Mesbah, in the territory of Bein, four merhileh; from Kesdan to Kandabil, five farsang; from Kandabil to Mansourah, about eight merhileh; and from Kandabil to Moultan, ten merhileh of desert; from Mansourah to Famhel, twenty merhileh; from Famhel to كينابه Keinabah four merhileh.

Sourbah is near the sea: from سوربای Sindan to Sourbah, is five merhileh; from Moultan to بسبید Besmeid, two merhileh; from Besmeid to روی Rud (or the River), three merhileh; from that to ابري Aberi, four merhileh; from Abari to فالدي Feldi, four merhileh; from Feldi to Mansoureh, one merhileh; from Danbul to يبروز Pirouz, four merhileh; from Pirouz to فالوي Beldan, four farsang.

# ذكر رودهاي اين اقليم

#### Of the Rivers in this Country.

OF the Jimon it is said that the source is the river Jihoun; it comes out at Moultan, and passes on to the borders of Besmeid, and by Mansourah, and falls into the sea on the east of Dambul. The waters of the river Mihran are pleasant and wholesome; and they say it is liable to tides, or flux and reflux, like the Nile, and that it is infested by crocodiles. The water, and joins the river Mihran. Water is very scarce throughout the land of Makran; there is some near Mansoureh. Many of the inhabitants of Makran resemble the Arabs; they eat fowl and fish: others of them are like the Curds. Here is the extreme boundary of the land of Islam in this direction.

Now we shall turn back, and begin to describe ارمنیه Ar-meṇia, and اذربایکا اذربایکا Azerbaigan.

### ذكر ارسنيه و اران و اذربايكان

Description of Armenia, and Aran, and Azerbaijan.

All the boundaries of these countries, کوهستان Kouhestan on the east, and the banks of the Caspian Sea, and the provinces adjacent to اران Armen, and اللن Alan, and اران Aran, and the mountains of تنجاف Kipchak\*, and the borders of Irak and Jezireh, on the south; all these boundaries we lay before the reader in the annexed map.

# صورت ارمنیه واران واذربایکان (Blank page for a Map.)

اردبیل Ardebil is the most considerable city of Azerbaijan: it is about half a farsang in length and breadth, and contains the Governor's palace: it has walls, and four gates, and is a pleasant town, and well supplied with provisions. It has extensive suburbs; and within two farsang of it there is a mountain called سیالای Seilan, which is never free from snow either in winter or summer.

<sup>\*</sup> قيشاق Kibshak, according to the Arabian mode of expressing the Persian or Turkish letters Ba and Chim.

Meraghah is nearly of the same size as Ardebil; in former times it was the seat of government: it has villages, and suburbs, orchards, and gardens, and land improved by agriculture. The town had walls: but ابي الساح Abi al Sah demolished them.

Armenia is an extensive and fertile region, bounded by the sea, and full of delightful situations: the towns are سلماس Misan, خونه Khounah, خونه Bervanan, خونه Khoui, سلماس Selmas, خونه Neshoui, تبريز Tabriz, تبريز Bezerend, نشوي Derban, موقان Moukan, and خابران Khaberan; and several smaller towns.

Berdaa is a populous and flourishing city, with cultivated lands and much fruit. After Rey and Isfahan, there is not in Irak or Khorasan a city more large, more beautiful, or pleasant, than Berdaa. At the distance of one farsang from Berdaa, between المربعة Bektan, there is a well called المرابعة Anderab; and for one day's journey the whole country is laid out in gardens and orchards. The fruits are excellent; their filberds (فندف) are better than those of Samarcand, and their chesnuts (شاه بلوط) superior to the chesnuts of Syria; and the figs of Berdaa are more delicious than those of any other place. There are also mulberries; and silk is sent from that to Khuzistan, and to Irak.

In the river Kur رافی they take fish of two kinds, رافی Rafen and شید Aasher, which are better than any other fish. At the Curd's Gate (دروازه کردان) there is a market-place, or bazar, called کرکی Gurki: every Sunday the people assemble there: it is about a farsang square. Men from Khorasan and from Irak meet there. The Revenue Office is in the great mosque, and the bazars on the ramparts.

Derbend is a city built on the shore of the sea, on two banks of a bay, with two walls constructed so as to render the navigation of ships more convenient and safe; and a chain is drawn across the entrance, that ships may not enter or sail out without permission; and these two walls are formed of stone and lead: and this town of Derbend is situated on the coast of the sea of منافلة على المنافلة المنافلة

This city of Derbend is very large, and remarkable: it is sur-

rounded by enemies, who have different languages. On one side of Derbend is a great mountain called local Adeib; on this they assemble every year, and make many fires, that they may confound and disperse their enemies from the borders of Azerbaijan, and Armenia, and Arran: they are as numerous as the waves of the sea that come up to the walls of the city. It is said that this mountain, which is close to Derbend, contains above seventy different tribes, who have each a peculiar dialect, and understand not one the language of another.

The sovereigns of Persia have considered the possession of this city as a matter of great importance, and have established a race of people to guard it, called طيربران Tairberan; and there is another tribe called عيلابشار Heilabshar, and another called النيران Lekzan: there are also two other tribes, the النيران Leniran and مروان Servan: the foot soldiers are mostly of these tribes; they have few horsemen. Derbend is the port-town for طبرستان Serir, and مريد Serir, and مريد Khozr, and مريد Kurge, and تيجات Kapchak; and شريد تعليد تعليد المعادية المعادية

On the coast of this sea (the Caspian) is another town called شابران Shaberan; it is a small place, but pleasant and well

supplied with provisions: it has many villages belonging to it. Above those is the village of جسبدان Jesmeden, as far as the borders of فرينت Shirvan, and باكوة Baku, and Derituk, and كرينت Lekez; and in this village is a castle so very extensive that all the cattle in the country may be secured in it, without any guards or centinels left to watch them.

Teflis is a smaller city than Derbend: it is a pleasant place, and abounds in provisions: it has two walls of clay, and produces much fruit, and agriculture is practised in its territories. It has hot baths, in which, as at طبريه Tiberiah, the water is warm without fire. In all Aran there are not any cities more considerable than Berdaa, Derbend, and Teflis.

As for برزنج Bilkan, and ريان Reyan, and برزنج Berzenje, and شباخي Shamakhy, and شبوان Shaberan, and شبوان Shirvan, and شبوان Alenjan, and شبوان Kablah, and شبوان Sherousend; they are small towns, but pleasant and plentiful.

Deinel is a larger city than Ardebil, and the chief town of Armenia; the palace of the governor is there, as at Berdaa, the capital of Aran. It has very wide and extraordinary ramparts. There are great numbers of Christians and Jews here; and the churches are interspersed among the mosques. Here they manufacture fine hangings, and carpets, and make the beautiful

colour called """ in kermez. I have heard that this kermez is a certain worm \*.

This place has heretofore been in the hands of شنباط بن اشوط Shenbat ben Ashout, and at all times has belonged to Christian princes; the greater number of the people of Armenia are Christians. Armenia is bordered on one side by Berdaa; on another by the confines of Jezireh; on another by Azerbaijan, and Jebal, and Dilem, and Rey: the south side is bordered by the Seghour of Roum (ثغور روم)

Trabzoun is situated on the extreme confines of Roum; it is much frequented by merchants. سروح Mia-farekin and سروح Serouah are small but pleasant towns.

## ذكر رودها و درياهاي اين ديار

Of the Rivers and Lakes of this Country (and other Matters).

The most considerable rivers are the Kur, the سنة Aras, and the اسغندرود Asfendrud, which is between Ardebil and

<sup>\*</sup> The Persian Dictionary, intituled Ferhang Borhan Kattea, informs us, that Kermez is the name of a substance with which they tinge or dye; and that it is said to be an insect gathered from certain shrubs, and afterwards dried; and that the Arabians style it Dud-al-Sebaghein, "the Dyer's Worm."

wholesome; it comes from the mountain of اوهله Auhileh, and goes on to the borders of خند Kenjah, and passes by شبكور Teflis, and to the land of the Infidels. The river Aras has also pleasant waters; it comes from Armenia, and, falling into the river Kur, at the borders of موقان Moukan, near موقان Mahmoud abad, falls into the sea.

There is a lake in Azerbaijan called the Lake of Armia (درباي): the water is salt or bitter, and contains not any living creature. All round this lake are villages and buildings: from the lake to براغه Meraghah is a distance of three farsang; to ارميي Armi two farsang. The length of this lake is five days journey, by land; and by water, with a fair wind, a person may traverse it in the space of one night.

In Armenia there is a lake near الجيس Arjeis; in it are great numbers of the fish طرع Teraa, which they send to all quarters. The Sea of Khozr is also on this border. Derbend and Baku are situated on it. Naphta is found at Baku. A small part of the river Tigris (عبر المجاهة) runs on the confines of Armenia. The borders of Azerbaijan extend from المجاهة Tarem to المجاهة ا

in it are places where they sell sheep for two direms, and a munn of corn for one direm.

There are powerful princes in this region: such as شروان شاه Shirvan Shah, and others. All this country belongs to the cold climate.

The stone of Ardebil weighs twelve hundred direms. Throughout this country the Persian and Arabian languages are understood. The inhabitants of Ardebil use also the Armenian tongue; in the mountainous country belonging to Berdaa, the people use a different dialect.

In Azerbaijan, and Aran, and Armenia, gold and silver coins are current.

## ذكر مسافات اين ديار

Of the Distances of Places in this Country.

From Berdaa to ورنان Vernan, seven farsang; from that to Bilkan, seven farsang; from بيلتان Bilkan, seven farsang; from Berdaa to Berzend, eighteen farsang; from that one passes the river Kur شرون کر, to شماخي Shamakhy, fourteen farsang; from Shamakhy to شروان Shirvan, three far-

sang; from Shirvan to النجان Lanjan, two days journey; from Lanjan to the يول ميهون Poul-i-meimoun (Bridge of Meimoun), twelve farsang; from the Poul-i-meimoun to Derbend, twenty farsang; from Shemkour, four farsang; from Shemkour to شبكور Shemkour, four farsang; from Shemkour to جان Heban, eleven farsang; from Heban to the Castle of Aber Kendman قلعه ابركندهان, ten farsang; from that to تغليس Teflis, twelve farsang.

The road between Berdaa and کینل Deinel: from Berdaa to Deinel: from Berdaa to سیرس Mires, to میرس Doumish, twelve farsang; from Doumish to Kelilgoun دومیش sixteen farsang; from that to Deinel, sixteen farsang; all this space belongs to سنباط بن اشوط Senbat ben Ashout.

From Ardebil to روك Rud, or the river, two merhileh; from that to خونه Khouneh, two days journey; from Khouneh to توت سواران Tawet Souaren, one day's journey; from that to زنكان Zengen, one day's journey.

From Ardebil to مراغه Meraghah, the road is this: from Ardebil to ميانه Mianeh, twenty farsang; from Mianeh to خونه Deir Khouneh, eight farsang: from Meraghah to برخونا Deir Kherkan, two merhileh; from that to تبريز Tabriz, two merhileh; from Tabriz to مرند Selmas, two merhileh; from Selmas to خوي

Khoui, eight farsang; from Khoui to بركري Berkeri, thirty farsang; from Berkeri to ارجيش Arjeish, two days journey; from Arjeish to خلاط Khullat, three days journey; from Khullat to بدليس Bedlis, three days journey; from Bedlis to Miafarekein ميافارتين, three days journey; and from Miafarekein to ميافارتين Amed, four days journey.

The distance from Maraghah to كينور Deinour, is thirty farsang; from إرسي Armi to Selmas, fourteen farsang; from Selmas to Khoui, eight farsang; from Khoui to انتجوان Nakhjewan, three merhileh; from Nakhjevan to Deinel, four merhileh: from Maraghah to Deinour, sixty farsang.

Description of Kouhestan, that is, Irak Agemi.

On the east of Kouhestan are the deserts of Khorasan, and part of Fars, and Isfahan, and the eastern side of Khuzistan. On the west of Kouhestan lies the province of Azerbaijan. On the north is تركيات Deilman, and تركيات Cazvin, and المجرب Mardein. These towns, Rey, and Cazvin, and المجرب الملكة المحلوب المح

southern boundaries of Kouhestan are Irak, and part of Khuzistan.

There are many great and celebrated cities in the province of Kouhestan; such as عنو Hamadan, and عنول Deinour, اصغاهان Isfahan, and عشان Kom: the smaller cities are اصغاهان Kashan, and جربادتان Lour, and لور Nehavend, and جربادتان Lour, and لور Jerbadcan.

صورت عراق عجم (Page left blank for a Map of Irak Agemi.)

ذكر مسانات اين ديار

Distances of Places in this Province.

From اسداباد Hamadan to اسداباد Asedebad, nine farsang; from Asedebad to قصر داران Keser Duzdan, seven farsang; from that to قنطره النعبان Kantereh al Naaman, seven farsang: from Kantereh al Naaman to the دهيد ابو ايوب Dehieh abou Ayoub, four farsang; from thence to ييستون Bisutoun, two farsang; from Bisutoun to نيديد المناس شاهان Zeibedieh, eight farsang; thence to زيديد المعام Merah, which is a castle (قلعه), nine far-

#### از ههدان تا دينور

#### From Hamadan to Deinour.

FROM Hamadan to مادران روك Maderan Roud, and thence to Seheneh, four farsang; from Seheneh to كينو Deinour, four farsang; from that to ينور Rugird, or وكري Wirdgird, eleven farsang; from Wirdgird to كري Kurreh, fifteen farsang; from Kurreh to بياهان Berah, twelve farsang; from Berah to Khoumenjan بياهان , ten farsang; from Khoumenjan to سياهان Kpahan, thirty farsang; desert from Hamadan to the بياهان Nehavend, nine farsang; from Nehavend to للشتر خواست Lashter, ten farsang; from Lashter to شابر خواست Shaber Khuast, twelve

farsang; from Shaber Khuast to بور \*Lour, or بور Bour, thirty farsang of an uninhabited dreary country; from المنافسة Lour to النامة المسلوم Pul Andemesh, two farsang; from يول النامة Pul Andemesh to بالمانية إلى النامة Pul Andemesh to بالمانية إلى إلى النامة المانية ا

# ذكر اسامي شهرهاي عراق عجم

Names of Cities and Towns in Irak Agemi.

HAMADAN, وردكره Rud Rawer, رامر Ramer, ودكره Werdgerd, سابر خاست Feravendeh, سابر خاست Saber Khast, للسين

<sup>\*</sup> I have already taken occasion to remark the indistinctness of my manuscript, and of the copy at Eton, in the writing of proper names.

Lausin, المداباد Kesri Duzdan, المداباد Asedabad, المداباد Dinour, المداباد Kirman Shahan, حرمان شاهان Merah, طرز حومه Merah, مرب المداب المد

Hamadan is a considerable city, of about one farsang in length and breadth. It has four iron gates: the buildings are of clay. It abounds in gardens and orchards. Deinour is not quite so large as Hamadan. Both places have mosques.

Ispahan is the most flourishing of all the cities in Kouhestan, and possesses more riches than all the other places; and it is the pass between Kouhestan, and Pars, and Khorasan, and Khuzistan. The garments of silk (ابرشیم), and fine linen (کیاس), of this place, are carried to all parts of the empire, as well as the fruits.

مر Kurreh is a town of scattered houses: it is called Kurreh of Budulph الم الم his children resided there till the time that they ceased to govern; but the ruins of their villas and palaces still remain. This place abounds in cattle; and the land

about it is well cultivated. Fruit is brought to it from Werdgird. It is a long town, about one farsang in length. It has two bazars; one near the gate of the chief mosque. Between the two bazars the distance is considerable.

وردكر Werdgird is an extensive and flourishing city: its length is two farsang. Saffron is cultivated here.

i Nehavend is situated on a hill. It has many pleasant gardens and orchards, with excellent fruits, and two mosques; one modern, the other ancient. Saffron also comes from Nehavend.

which they call کره رود راور Rud Rawer is a village, and there is a small town which they call کره رود راور Kurreh Rud Rawer. It is a well-inhabited, plentiful, and pleasant place, where saffron is cultivated in greater quantities, and of a better kind, than any where else: it is therefore sent from this place to all parts.

هلوان Hulwan is a town of these mountains. All its walls are of clay and stone. Its air is warm; and here are many figtrees.

Semireh, and سروان Sirvan, have both a hot and cold temperature; and running water flows among the houses of these places.

seized on; also the town ביעל Shehrzour is a small town, which the Curds have seized on; also the town ביעל Shehrwerd: these two places are in the hands of the Curds.

Shehrwerd is a place of which the inhabitants are mostly Curds (اكران), and notorious robbers and plunderers. Saul (طالوت), the king of the Children of Israel, was of this place.

running water just enough for the people to drink; but the gardens, and meadows, and orchards, are well watered. This place affords much almonds, and the fruit called موز Mawz; and here they weave excellent camelot, or stuffs made of the under or woolly hair of goats.

water. In spring and summer a great river runs by the gate of this city. In all Irak, date trees are not to be found, except at Semirah, and سابر خواست Sirvan, and سابر خواست Saber Khast, where there are a few: and the people of Kom and Kashan are all of the Shiah sect, and originally from Arabia.

تاشان Kashan is a small town. Here are great numbers of black scorpions, who kill, and another species called ميراره heirarah.

In all Louistan there is not any sea, or great lake: it is all a hilly country, except from Hamadan to Rey, or Kom, where the hills are fewer, and less considerable.

From Shehrzour to Hulwan, to صيرو Semireh, to Sirvan, to Lour, to the vicinity of Isfahan, and the borders of Saber Khast, and from that in the direction of Kashan and Hamadan, to Shehrzour and the borders of Azerbaijan, it is all a mountainous country, and there is not any spot from which the hills may not be seen.

Rey, which we have mentioned, on the confines of Deilman والبت ديلان , is equally belonging to عبال Jebal and Khorassan; and after Baghdad, there is not any city of the east larger or more flourishing than it, except نيشاپور Nishapour.

Among the mountains of this country, the principal is Damawend کوه کهاونک, from which one can see fifty farsang around,
and I have never heard that any man ever ascended to its summit;
and, in the romances of the Persians (درخرافات پارسیان), it is
said that Zohak is confined in chains within this mountain. And
the mountain of بیستون Bisetoun is likewise very lofty and difficult of ascent; the face of the mountain you would suppose to
be carved, or hewn out; and they say there was a certain king
who wished to make a summer house, or palace, of this moun-

tain, in order to display his power to the people \*. "And at the back of this mountain, on the side of the road, there is a cavern, or grotto, from which a fountain of water issues forth; and there they have carved the statue of a horse, and the figure of a giant sitting on its back †."

The mountain of سيلان Seilan is greater than that of Damavend; and here is a race of people who practise a kind of magism, or fire-worship (نبري).

It is said that the mountain of جرت Jerth is called in Persian ماست كوه Maset Kouh, and is larger than all the others.

I have not heard that there are in Kouhestan any mines of gold or silver. Antimony is found at Isfahan. This country abounds in sheep.

<sup>\*</sup> Rather to gratify the whim of a favourite mistress, according to the Persian romances.—See the story of *Khofru* and *Shireen*, in the Oriental Collections, Vol. I. p. 218, &c.

و بر پشت ابن کوه بر کنار راه غاری هست و چشمه اب از بن غار بروین من امد و در ان جایکاه صورت اسپی نکاشته اند و صورت کبری بر پشت ای نشسته Perhaps جبری, which I have translated Giant, may signify here an illustrious personage, or (in its most obvious sense) a Guebre, a Pagan, or ancient Persian.

## ذكر ديلهان و طبرستان

Of the Provinces of Deilman and Taberistan.

The southern borders of Deilman are على Cazvin, and Rey. On the Tarem, and part of Azerbaijan, and part of را المرياكي المرياكي

Taberistan is a flat country, and well cultivated: here they breed much cattle; and they have a peculiar dialect, neither Arabick nor Persian; and in many parts of Deilman their language is not understood. Until the time of عبر بين زيد Hair ben Zeid (may God reward him!), the inhabitants of Taberistan, and of Deilman were Infidels (كافر): then many of them became Mussulmans; but it is said that in the mountains of Deilman some of them still continue to practise the rites of Paganism.

The mountains of قارن Karen are difficult of access, and very strong: in every hill there is a chief. Here are lofty trees, and forests, and streams, but no towns except شماری Shehmar. To سماریس Sarein\* (or شماری Sarei) one merhileh. This was the residence of قماری نامین بود); and the seat of government, and the place where the treasures were deposited. From the mountains of Bardestan جبال باردستای to Sari, is one merhileh.

From the borders of Deilman, and the coast of the sea, to استراباك Asterabad, is one day's journey; it is not more. The district of ري Rey is adjoining to Cazvin. البرا Ebher, and البرا Rengan, and الراكيان Talekan, and قصر الراكيان Kesr al radein, are in these territories; and قومس Semnan, and سينان Bustam, are all connected one with another.

And امل Amol, and مليل Melil, and سالوس Salous, and مليل Kellar, and ساله Mesleh, and مسله Mesleh, and Aien مسله Memta, and عين الهم Sari, and مهروان Sari, and ساري Almerasek, and مهروان Mehrwan, and الهراسك Mehrwan, and مهروان sheh, are reckoned as belonging to Taberistan.

<sup>\*</sup> I have before remarked the extreme obscurity and inaccuracy of several passages in this work. I shall endeavour, in a future publication, to illustrate and correct them-

Abisgoun, and ابسکون Asterabad, and استراباه Abisgoun, and ابسکون Dehestan, to کرکان Gurkan; and in the mountains I know not of any towns, besides سبنان Semnan, and قارن کوه Karen Kouh.

The most considerable city of those we have mentioned is Rey. After Baghdad there is not in the eastern regions any city more flourishing. Its gates are much celebrated: one of them is called the مرازه ناطان Derwazeh Natan, facing the mountainous country, or the كوهستان عراق Kouhestan of Irak; another leads to Cazvin: another, called the مروازه كروازه كروا

In this place are many bazars, and caravanseras, and marketplaces. In the suburbs there is a mosque. The citadel is in good repair, and there is a wall round the suburbs, which is, however, falling to decay, and almost desolate. Here they have both river water and water brought by canals or trenches: one of these is called the معالم المعالم الم

which runs from دهبه Damavend. دهبه Dehmeh\*, and شلینه Shelineh, are two towns belonging to the territories of Damavend; they are smaller than Khar.

Dehmeh is larger than Shelineh; it abounds in cultivated fields, gardens, and orchards, and fruits. There is not any place in the whole country of a more cool temperature.

In the territory of Rey there are villages larger than those towns; such as ارينو Vameiz, and ارينو Arinou, and فرسين Seist, and سيست Kousein, and قوسين Seist, and خسرو Khosru, and خسرو one of these villages there are two thousand inhabitants or more,

From the territory of Rey, cotton and linen clothes are sent to Baghdad, and into Azerbaijan; and in those places which we have spoken of, there is not any navigable river: a stream flows from the summit of Damavend; and all round this mountain are considerable villages, such as درسيد Debiran, and درسيد Debiran, and درسيد Dermeyah. Of this place was علي بن شروين Ali ben Sherouin, who was taken prisoner on the banks of the river بنحون Jihoun.

The mountain of Damavend is the most eastern of all the mountains in Taberistan, and may be seen from all parts of the country: they call it because that on it there are not many trees.

But قومس Koumes belongs to Damavend; كامغان Dam-ghan is larger than خوار Khar of Rey; سينان Semnan is smaller than Damghan; and بستام Bustam is smaller than Damghan: it is remarkable for excellent fruit.

mosque is situated in the great suburbs. Here are two small canals or aqueducts, of which the water is used for drinking, and for the purposes of agriculture; yet, with this scarcity of water, the city is pleasant, and abounds in provisions: It is the pass into

Deilman; and there are constant quarrels between the people of these places. It produces fruits, such as grapes and almonds, &c. so plentifully that they are carried to other parts of the country. This city is one mile by one mile.

ابرر Abher and زنكان Zengan are two small, but pleasant and well supplied towns; of which Zengan is the larger: but its inhabitants are idle and not industrious.

البرستان Tabaristan is a considerable province. The buildings in it are of wood and reeds. It adjoins اران Aran.

with provisions. Silk is produced in great quantities throughout all quarters of Tabaristan; it is sent, for the greater part, to Amol. The people of Tabaristan have very thick and long hair, with heavy eye-brows; they speak very fast, and their usual diet is bread made of rice: they eat much fish, rice, and milk: they manufacture garments of silk and wool. In all Tabaristan there is not a river on which boats can be employed; but the sea is near.

وكان Gurkan is a small place, less liable to rain and damps than Tabaristan. The people of Gurkan are amiable in their dispositions, of a generous and manly nature. Without the city is a piece of ground called بكراباك Bekrabad, through which runs a

well watered and cultivated: after you pass Irak, no spot is more abundant than Gurkan: it yields the fruits both of warm and cold climates; and snow is to be found even in summer. Many eminent men have come from this country. Dinars and direms are current in Tabaristan; and the warm of that land is six hundred direms.

استراباد Asterabad is situated near the Caspian Sea; from that you go to خزر Abisgoun, and by the sea to خزر Derbend, and ابستون Derbend, and دبند Deilman, and other places: in all this country there is not any port or harbour more commodious or larger than Abisgoun. Here is a place called دهستان Dehestan, very fertile; and the Turks \* come here from خوارزم Khuarezm.

## فكر مسافات أين ديار

The Stages and Distances of this Country:

FROM ري Rey to تزوين Cazvin, four merhileh; from Cazvin to كن Deher, two short merhileh. Whoever desires to go from Rey to نكان Zengan, without going to Cazvin, must

<sup>\*</sup> تركان Turks of Khorasmia, or Turkestan, Tartars, Scythians, &c.

take the road by a village near Rey, called برداباه Berdabad, one of the villages of the waste or desert. From Rey to قسطانه Kestaneh, one merhileh; from Kestaneh to مسكوبه Meskoubeh, one merhileh; from that to ماه Saveh, nine farsang. Saveh is sometimes reckoned as belonging to the province of بالمعالمة بالمعالمة المعالمة ا

From Rey to باور Mehein, a merhileh of nine farsang \*; from Mehein to باور Belour, one merhileh; from Belour to Kelazil, a merhileh of six farsang (or one merhileh, six farsang); from Kelazil to the Castle of Lauzer قلعه لازر, one merhileh; from that to ترست Kehrest, one merhileh, six farsang (or a merhileh of six farsang); and from that to اصل Amol, one merhileh

### مسافات از ري بخراسان

Stages and Distances from Rey to Khorasan.

FROM Rey to ربدین Merbedein, one merhileh; from that to Kohendeh, to خوار Khar, one merhileh; from Khar to Dhey Nemek, one merhileh; from that to Ras al Kelb راس الكلب (or the dog's head), one merhileh; from Ras

<sup>\*</sup> Or a merhileh and nine farsang مرحله ند فرسنک

al Kelb to سبنان Semnan, one merhileh; and to علي اباك Abad, one merhileh; from جرم جري Jerm Jery, one merhileh; to اصغان Damghan, one merhileh; from Damghan to or خلاوه المخلف المنابات المنابات Bedlis, one merhileh; from Bedlis to مورجان Mourjan, one merhileh; from Mourjan to مورجان Asedabad, one merhileh; and from Heft Der to المنابات Asedabad, one merhileh. Asedabad belongs to the borders of Nishapour.

# راه از طبرستان بکرکان

### Road from Taberistan to Gurkan.

### راه از امل بدیلم

#### Road from Amol to Deilem.

FROM Amol to بایدل Bayel, one merhileh; from that to Gullar, one merhileh; from that to Gullar, one merhileh; from Gullar to المال Dilem, one merhileh; from Amol to عین الرب Aien Alehem, one short merhileh. From Surkan to کان Demarzari, one merhileh; from that to کان Amrouilou, one merhileh; from that to امرویلو Amrouilou, one merhileh; from that to سندانست Sendanest, one merhileh; and from Sendanest to سرایین Serain, one merhileh; from Gurkan to بسطام Jehineh, one merhileh; from Jehineh to بسطام Jehineh, one merhileh; from Jehineh to بسطام Jehineh, one merhileh; from Jehineh to بسطام Jehineh, one merhileh;

# ذكر درياي خزر

Of the Sea of Khozr, or the Caspian.

The western side of this Sea belongs partly to عليان Deilman, and and علي Deilman, and خوارزم Gurkan, and its borders; and part of it is bordered by the deserts of خوارزم Moukan, and on the western side is اران Aran, and

the territories of سرير Serir, and part of the deserts of Azziah: and on the north it has the desert of Azziah, to the territories of سیاه کوه Siah Kouh; and on the south, باکیل Bakeil, and OLLS Deilman, and the neighbouring places. This sea is not connected with any other; and if a person wishes to make a tour completely round it, nothing will impede him but a few rivers which fall into it from various quarters. The waters of this sea are bitter and dark-coloured; its bottom is a blackish clay, differing in this respect from the Sea of فلزم Kolzum, or of Pars. This Sea of Pars is of such يارس clear water that one may see the white stones at the bottom; but the waters of this Sea of Khozr are dark-coloured, and in it there are not found any such things as pearls, or coral, or similar marine productions. It is, however, much frequented by the ships of merchants who traffick from one town to another; and it affords much fishing. In this ocean there are not any inhabited islands, as in the Sea of Fars and of Roum; but there are many trees and forests \*.

(صورت دریا خزر)

(Blank Page for a Map of the Caspian Sea.)

<sup>\*</sup> لېكن درختار، وپېشه بسپاراست It is not clear whether those trees occupy the islands of this sea, or fkirt its borders.

One island is considerable, with a fountain of water and many trees; and there is another large island on the borders of الكذاب Lekzan, which has also fresh water. To this island they bring cattle from بردع Berdaa in boats, and turn them out to graze, and leave them until they become fat.

Near دهستان Abisgoun is a place called ابسکون Dehestan, with very sweet and wholesome water. Here the people of the neighbouring places assemble for the purpose of fishing. It is said that there is a race of Turks (ترکان) dwelling in the vicinity of سیاه کوه Siah Kouh (or the black mountain.)

After one passes مراكب Moukan to كاربند Derbend, for two days journey the country is شيروان Shirwan; from that to Semender, fourteen days journey; and from Semender to Lil Atel. This Atel is a certain river which comes from روس Rous and اندل Bulgar. One half of this river belongs to the western side, the other to the eastern. The sovereign of Atel resides on the western side: he is styled King, and surnamed بال Baul. Here are many tents; and in this country there are but a few edifices of clay, such as bazars (market-places) and bathing houses. In these territories are about ten thousand Mussulmans. The king's habitation is at a distance from the shore: it is constructed of burnt bricks; and this is the only building of such materials in all the country: they will not allow any body but the king to erect such a dwelling.

The city of اتل Atel has four gates. One of those gates faces the river; another looks towards Iran, in the direction of The king of this country is a Jew: he has in his train four thousand Mussulmans, and خزري Khozrians (Christians), and Idolaters; but his principal people are Jews: And this king has twelve thousand soldiers in his service, of whom when one dies, another person is immediately chosen into his place; and they have no other commander but him. And this king has under him nine magistrates or judges (قاضى): these are Mussulmans, Jews, Christians, and Idolaters. The smallest in number of the inhabitants of this country are the Jews; the greatest in number are the Mussulmans and Christians: but the king and his chief officers are Jews. There are magistrates of each religion; and when they sit in the tribunal of justice, they are obliged to report to the king all that passes, and to bring back his answer and opinion, and put his sentence into execution.

This city has not any suburbs; but the cultivated fields and grounds extend for near twenty farsang. Agriculture is much practised, and the husbandmen carry the produce of their labour in boats and carriages to the city. The chief diet of this people is fish and rice: they bring honey and wax from the borders of Rous. The principal persons of Atel are Mussulmans and merchants: their language is like that of the Turks ( or Tartars), and is not understood by any other nation.

The river of Atel comes from the borders of Atel comes, and to Shuz, and so on to Atel Bulgar, and falls into the sea near Atel Bulgar, and falls into the sea near Atel Bulgar, and the season when all its waters are collected, is greater than the river Atel Shuz, and that it rushes into the sea with such a body that it seems to conquer the water of the Caspian; and one can see its stream unmixed with the sea water, as far as a journey of two days.

In Moze there is a certain city called Smid, which has so many orchards and gardens, that from Derbend to Serir the whole country is covered with the gardens and plantations belonging to this city. It is said that there are above forty thousand of them. Many of these produce grapes. In this town are many Mussulmans, who have mosques; and their houses are built of wood. The king is a Jew, in friendship with the Padshah of Khozr, and on good terms with the Padshah of Serir, is two farsang.

The inhabitants of Serir are ترسا Tersas or Christians. It is said that in this Serir was a throne, and that there was a certain king of the kings of Pars, who, when he gave a principality to one of his sons, sent him here with a golden throne; which principality has continued established to this time. A son of Behram Chopin is

said to have first possessed it \*. The inhabitants of Serir are on good terms with the Mussulmans. In this part of Khozr I know not of any other town than Semid (before written Asmid.)

Bertas is a people near Khozr, on the banks of the river of اتل Atel. They are called برطاس; but the region is also styled in general خرر Rous, or Serir.

The people of Khozr are near the Turks (تركان), whom they resemble. They are of two classes; one of blackish complexions, and such dark hair that you would suppose them to be descended from the Hindoos: the other race fair complexioned; these sell their children; but it is not allowed among the Jews and the Christians to sell, or make one another slaves.

They bring from other countries those commodities which Khozr does not produce, such as tapestry or curtains, honey, candles, and similar articles. The people of Khozr have not materials for making garments or clothes: they therefore import them from Gurkan, Armenia, Azerbaijan, and Roum. Their king is styled the خاقان خزر Khacan of Khozr.

<sup>\*</sup> Behram Chopin is said to have flourished in the latter end of the sixth century of the Christian æra. See D'HERBELOT'S Bibl. Orient. Art. Baharam and Serir.

When a prince is to be raised to the Khacanship, they bring him forth, and tie a piece of silk about his throat, so tight that he can scarcely draw his breath. At that moment they ask him, how long he will hold the sovereignty? He answers, "so many years." He then is set at liberty, and becomes Khacan of Khozr. But if he should not die before the expiration of the time he mentioned, when that space is fulfilled, they put him to death.

The Khacan must be always of the Imperial race. No one is allowed to approach him but on business of importance: then they prostrate themselves before him, and rub their faces on the ground, until he gives orders for their approaching him, and speaking. When a Khacan of Khozr dies, whoever passes near his tomb must go on foot, and pay his respects at the grave; and when he is departing, must not mount on horseback, as long as the tomb is within view.

So absolute is the authority of this sovereign, and so implicitly are his commands obeyed, that if it seemed expedient to him that one of his nobles should die, and if he said to him, "Go and kill yourself," the man would immediately go to his house, and kill himself accordingly. The succession to the Khacanship being thus established in the same family; when the turn of the inheritance arrives to any individual of it, he is confirmed in the dignity, though he possesses not a single dirhem. And I have heard from persons worthy of belief, that a certain young man used to

sit in a little shop at the public market-place, selling petty articles; and that the people used to say, "When the present Khacan shall have departed, this man will succeed to the throne." But the young man was a Mussulman, and they give the Khacan-ship only to Jews.

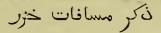
The Khacan has a throne and pavilion of gold: these are not allowed to any other person. The palace of the Khacan is loftier than the other edifices.

In the district of Bertas the houses are built of wood. The people are of two tribes or classes; one near the extreme confines of غز Ghuz, near بلغار Bulgar, about two thousand in number, under the dominion of the Bulgarians; the other next the Turks. The language of Bulgar and of Khozr is the same. Bulgar is the name of a city, where there are Mussulmans and mosques; and near Bulgar is another town called \*\*, where there are also Mussulmans and mosques.

In these two cities there are about ten thousand inhabitants. Here the length of a summer's night is such that a man cannot go more than the distance of one farsang—rather, not so much; and in winter the day is equally short as the night in summer.

<sup>\*</sup> Doubtful in the Eton MS. and mine.

Rous, there are three races or tribes: one near Bulgar; their king dwells in a town called ارتانی \*: this is larger than Bulgar. Another race is called ارتانی Orthani or Arthai; their king resides in a place called ارتانی Artha: but the other tribe, called ارتانی Jellabeh, is superior to those; but no one goes for the purposes of traffick farther than Bulgar. No one goes to ارتانی Artha, because that there they put to death any stranger whom they find. Artha produces lead and tin, and the animal called (سیوسیاه) Black Martin or Scythian Sable. The Russes burn their dead; and it is an established rule amongst them not to shave one another's beards. Bulgar is next to Roum. It is a powerful and numerous people, for the greater part Christians.

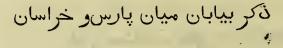


Of the Roads and Stages of Khozr.

From ابسکون Abisgoun to the borders of Khozr, three hundred farsang; from Abisgoun to عدم Dehestan, about six merhileh; and, when the wind blows fair, one goes on latitudinally (بریهنای دریا) in the sea to Derbend; from اسل Amol to ستبدر Sutemder is eight days journey, or Sumteder, or

<sup>\*</sup> Gounaieh or Gounabeh. No point under the last syllable, or over-

Sumsider\*; and from Sutemder to Derbend, four days journey; (مراكت روزه) from Derbend to the Region of Serir (جهار روزه), is three days journey; and from Amol to the extreme boundary of Bertas, twenty days journey; from Bertas to Jebal or Bejebal, ten merhileh; and from Amol to Bejebal, one month; also one month from Amol to Bulgar, by way of the desert, or, if one goes by water, it may be two months. From Bulgar to the borders of Roum, ten merhileh; and from Bulgar to Gunaieh, or عنا المساقة الم



Of the Deserts between Pars and Khorasan.

On the east the desert of Khorasan partly borders the province of مكران Makran, and partly سيستان Seiestan; to the south it has كرمان Kirman, and Fars, and part of the borders of Isfahan.

In this desert there are not many habitations of men, as in

the (بادیه) desert, where the Arabs have their dwelling; or the other desert between Oman and Yemameh (or هاه Hemameh), towards the sea, on the borders of Yemen, where also they reside; or the deserts of Makran and سند Sind, in which, likewise, are the habitations of men, and meadows for the pasture of cattle. But this desert of Khorasan is almost totally uninhabited and waste. To the north it has Khorasan and part of سیستان Seiestan; to the west it borders on قومس Seiestan; to the west it borders on توسی Koumis, دوس Rey, and تاشان Kom, and تاشان Kashan.

This desert is the haunt of robbers and thieves, and without a guide it is very difficult to find the way through it; and one can only go by the well-known paths. The robbers abound in this desert, because it is situated on the confines of so many different provinces. Part of this desert belongs to Khorasan, part of it to Sejestan; parts also to Fars, Kirman, Isfahan, Kom, if Kashan, Rey, and the borders of Ecounis, and its vicinity.

صورت بیابان میان فارس و خراسان (Map of the Deserts between Fars and Khorasan.)

One of the mountains in this desert is called Karges Kouh, with its four sides towards the desert. The circumference of this mountain is not more than two farsang: in the middle of this mountain there is a spring called Aub Beideh.

سیاه کوه Siah Kouh, or the Black Mountain, belongs to the province of Jebal.

In this desert are some springs; but I never heard of any towns, except, perhaps, one little city (\*\*) of Kirman, on the road to Seiestan.

In this desert, on the road from Isfahan to Nishapour, there is a place called جرصه Jurmeh. On the confines of this desert are some well-known towns: on the borders of Pars, Mabin or Mahin العنان, Yezd, ماهين Akedeh, العنان Ardistan of Isfahan; and on the Kirman side, عنان Khubeis, and وزي Ruzi, and خياص Ruzi, and توهستان Bermashir. On the borders of توهستان Kashan, and المنان Kashan, and المنان Semnan, and منان Damghan, on the borders of كامغان للمناف

The principal roads through this desert are those from Isfahan to Rey, from Kirman to Sejestan, from Fars and Kirman to Khorasan; the road of Yezd, on the borders of Fars; the road of Ruzi, and خبيص Khubeiz, and another called راهنو Khubeiz, and another called راهنو the new road from Khorasan into Kirman. These are the best known roads.

# از ري باصغهان

### Route from Rey to Isfahan.

From Rey to ¿ Durreh, one merhileh; all this way, except two farsang, is cultivated and inhabited.

From Durreh to Oper Kahein, (no distance marked): the well-water here is bitter, and they drink rain-water, and have two cisterns or reservoirs without the town.

From Bedreh to رباط علي بر رستم Rebat ali ber Rustam \*,

\* Perhaps for رباط علمي بن رستم C C 2 one merhileh;—desert. To the borders of this desert belongs the Kouh Karges. At this Rebat are men stationed, who guard the road: they have reservoirs, into which they bring running water from other places.

From this to النجي Danchy, one merhileh: this is a large village, and well inhabited. Thence to Isfahan, one short merhileh. In going from Rey to Isfahan, the Karges Kouh is on the left hand, and the سياه كوه Siah Kouh on the right: The Siah Kouh is a notorious haunt of robbers. From Karges Kouh to Deir Kehein is a journey of four farsang; from Deir Kehein to Siah Kouh, five farsang; and from Siah Kouh to Karges Kouh, nine farsang.

#### Road from Mabein to Khorasan.

FROM المابيين Mabein, or المابيين Babein, to مزرعه Mezraieh, which is situated on the skirts of the desert, one merhileh: here are fountains and running water, and but a few inhabitants. From that to المابي Harmeh, four merhileh: at every interval of two farsang is a vaulted building and reservoir of water. From Harmeh to نوخاني Nu Khani, four merhileh: at every four farsang is a vaulted building, with a cistern of water. From this a vaulted building, with a cistern of water. From يا المابية الما

Muskehan, one short merhileh: thence to طلیس Telis, one merhileh; from that to بردسیر Berdsir, two merhileh: thence to Nishapour, five merhileh; and the road to the village of نوی Gozi is altogether three farsang. طلیس Telis is a large village, containing one thousand inhabitants.

### راه شور

#### Road of Shour.

Shour is the name of a stream of water in the desert. This road begins at the village of ه Bereh\*, on the edge of the desert toward the Kirman side. From that village the road winds to the fountain, one merhileh: In this journey there is not any building seen. Thence to Omru Bersereh, one merhileh: here are great pits of red clay, and wells from which the water runs into a reservoir. And in this desert of شور Shour, as you go from Khorasan to Kirman, "on the right hand, at the distance of two farsang, is a grove of trees: they say that here are trees and statues of men †." From that to the آب شور Ab Shour, one merhileh: some

<sup>\*</sup> No point being marked, it may be Nireh, Tireh, Yereh, &c.

سوي دست راست بر دو فرسنکي درختستاني هست ڪويند انجا درخت هست و t صورت مردم

vaulted buildings are erected over this fountain of Shur. From this to Sozi, one merhileh; and in this day's journey, at four farsang from Sozi, is a reservoir of rain-water.

## ذكر راه راوان

### Of the Road of Ravan.

This road begins at the village of Ravan, on the borders of From راوان Ravan to کو خوی Deku Khoui, one merhileh, where a stream flows. Thence to سور دوارده Sur Duardeh (probably سور دوازده or شور), one merhileh. Thence to رباط ويران Rebat Viran (or the ruined Rebat deserted, &c.), one merhileh: this place is never free from robbers. Thence to טיי אנט Deir Berkan, one merhileh: there are about twenty houses in this place, where is a fountain; the people here are good husbandmen, and they have date trees. At the distance of two farsang is likewise a fountain, with date trees; but no one lives there, as it is the haunt of robbers. At every two farsang is a cistern or reservoir of water, as far as بيرشک Bireshk: The water of Bireshk is sweet. From Bireshk to يست Lest or لست Jawr is one merhileh: from Jawr to جور Yest, two merhileh; and from Jawr to خزي Gozi, three merhileh.

### ذكر راه خبيص

#### Road of Khebeis.

KHEBEIS is a town on the borders of this desert, with running water and date trees. From that to Sourak is one merhileh; and during this stage, as far as the eye can reach, every thing wears the appearance of ruin and desolation; for there is not any kind of water. One merhileh to شور Shour, where is a broad water-course of rain water: the stream of Shour waters these grounds, and torrents fall into this water-course. Thence to ارسل Arsel, where is a small hill, one merhileh: thence to a pond, or reservoir of rain water, one merhileh: thence to a Rebat, two merhileh; here is a fountain of running water, and about two hundred inhabitants, who live by husbandry. Thence to کو کور Kou Kour, one merhileh; this is a populous village on خوست Kouhistan. From Kou Kour to کوهستان Khust, two merhileh: and on this road of Khebeis, when one goes two farsang from the Rebat, where is the fountain on the way towards Khorasan, there are, for about four farsang, black stones. From Arsel to Kur (کورخاوچي or کوکور) are small stones, some white, some blackish, like camphor (کا فور), and some greenish, like glass.

## مسافات ازیزه بخراسان

Stages and Distances from Yezd to Khorasan.

FROM Yezd to برج Jehr, or المعرب Hamr, one merhileh: in this stage are fountains and reservoirs of rain-water, but no inhabitants. From المعرب Hamreh to خوانه Khouaneh, one merhileh: this is the desert; but at Khouaneh are about two hundred inhabitants, who cultivate the fields, and keep four-footed creatures. From Khouaneh to (تل سياه و سبيد) the black and white tel, or heap, one merhileh; in this day's journey are not any buildings to be seen; at this place is a reservoir of rain-water. From Tel-i-Siah ve Sepeed to سباعيد Sebaaid, one merhileh: this Sebaaid is a large village, containing four hundred and seventy inhabitants.

From the Rebat to ریک Rik, one merhileh: at this stage is a reservoir of rain-water, and a caravansera, but no inhabitants. From this to the رباط کوران Rebat Gouran, one merhileh: this Rebat is constructed of stone and mortar; and there are three or four persons residing in it, who take care of it: here also is a spring of water.

From Rebat Gouran to رباط كره Rebat Gurreh, one merhileh.

At the caravansera of زاداخوز Zadakhour is a well of water; but there are not any inhabitants. From فالحافر Zadakheret (before بيشا داران) to بيشا داران Beisha Daran, one merhileh: this is a village containing three hundred inhabitants; they have water in trenches or ditches, and cultivate their lands. From Beisha Daran to another village, د كويد ديد المعالى Dhey Digur (perhaps a proper name), one merhileh: this is a well cultivated and inhabited place, containing about five hundred persons, who are husbandmen; here they have running water. Hence to Bernar-aduieh برناراد به معالى المعالى ال

From Rebat Zingy to Astelesht; here is a reservoir of rain-water, also a caravansera, but without any inhabitants. From Astelesht to Berir, one merhileh: this Berir is on the borders of Lest, belonging to Nishapour: at two farsang of this stage they have erected khans (inns), and reservoirs of water; and the roads of this desert are here mentioned together, viz. the road of Isfahan; then the road of Rey; then the road of Mabin; then the road of Khorasan; then that of Shour; then the road of Khebeis; and after that the road called rah nuh (new road), which is that of Kirman.

# ذكر راه نو

#### The New Road.

FROM תשלום Resnan, one merhileh: here are date trees. From this, passing into the desert, no buildings appear. Thence to בְּיִהָ בּיִה שִׁנְן Cheshmeh Sirab (a spring of clear water), one merhileh. From that to the village of Salm, four merhileh of desert; they say this village belongs to Kirman: thence to هرات Herat, two days journey (دوروزه راه)

But the road of Seistan is this: From برماسير Bermasir to Basekh, on the borders of Kirman, five days journey. From Besekh to Seiestan, seven merhileh, which appears from the map of Seiestan and Kirman.

(Blank page for the Map.)

to be a sub- of the or in the or

and a few or the second district of the color

THE REPORT OF THE PARTY OF THE

## فكر سيستان

#### Account of Seiestan or Sejestan.

The east of Seiestan is bounded by the יישויט אלרוט desert of Makran, and of the land of Sind יישנט, and partly by the territories of Multan. To the west it has Khorasan and part of the territories of Hind: To the north it has Hindoostan; it is bounded on the south by the deserts of Seiestan and Kirman.

Zarinje is fortified, and has a castle, with walls and ditches: the water which supplies these ditches, springs up in them; and it has other supplies of water. It has also five gates. One gate is called عمر العن Deri Ahen (iron gate); another, the Dervazeh Kohen: a road passes through each of these gates. The third gate is that of مراف Gurkouneh, on the Khorasan road. The fourth, called عراف Der Beleski, (perhaps for عرب Bosti) leads to بست Bost: this is the most frequented of any of these gates. All these have gates of iron.

The fortifications have thirteen gates: one called مرازه روازه روینا Dervazeh Remina, or مینا Meina, which leads to Pars; another, the مینا Dervazeh Gurkan; the third, Dervazeh در سان , the fourth, در وازه اشیرک Deri San; the

Beri Khouiek; the seventh, عرف کار Deri Kar; the eighth, کر وازه شعیب Deri Khouiek; the seventh, کر وازه طعام Deri Kar; the eighth, در وازه طعام Deri Belbiki, or Beliski; the ninth, هر وازه طعام Deri Aireis; the eleventh, نه کر وازه رستان Deri Anjoueh; the twelfth, کر وازه رستان Deri Zingian. All these gates are built of earth or clay, because wood becomes rotten, and decays.

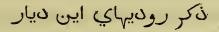
Here is a mosque, situated without the Dervazeh Pars. The Governor's palace is situated between the دروازه طعام Derwazeh Taam and Dervazeh Pars.

Between these two gates, also, is a lodge or dwelling, erected by يعقوب بن ليث Yacoub ben Leith; and the Governor's palace is one of those which belonged to عبرو بن ليث Omru ben Leith.

In this city are streams of running water: one passes by the Dervazeh Kohen; another by the Dervazeh Nu; and another by the gate of Taam: where these three meet together, they turn a mill. Near the mosque is a large reservoir of water; from which a stream flows, and enters the gardens belonging to the principal houses. The greatest number of houses are about the suburbs; the citadel, however, has its gardens and running streams.

Some land in the vicinity of this city is barren and sandy. The air is very warm. Here they have dates: there are no hills. In winter there is no snow: in general there is a wind, and they have windmills accordingly.

Between Kirman and Seiestan there are some considerable buildings, the remains, it is said, of the antient city called with the say the river of Seiestan community runs through this place. The city of Zerenje was built by men originally of this Ram Shehr.



Of the Rivers of this Country (Sejestan.)

The most considerable river of Sejestan is called the وود Rudi Heirmend, which comes from غور Ghaur to

the city of بالله Bost, and from that runs to Sejestan, to the lake Zareh المراكبي وره. This lake is very small, when the waters of the river are not copious; when the river is full, the lake increases accordingly. The length of this lake is about thirty farsang from the quarter of مراكب المراكب المراكب والمراكب وال

The رود هیرمند Heirmend is a large river, and goes one stage (ایک منزل) from Seistan. There are some other streams, as that which runs to سیبرود Lesker; another called سیبرود Sebirud or سیبرود Seibud; and another called سیبرود Siareh Rud, or Sibareh: and in the seasons that these streams are full, boats come down the Heirmund from Bost to Seistan; and the rivers of Seistan all proceed from the سیاره Siareh Rud.

There is another stream called رود شعبه Rud Shaabeh, which affords water to thirty different villages. There is another river here, called رود ميلا Rud Meila, which is said to fall into the lake Zareh. On the road to يست Bost, over this river, they have constructed a bridge of boats, like those bridges which are in Irak. Of the streams which fall into the lake Zareh. one

is the رود عاصل Rud Aamil, which comes from the low grounds of فره Fereh; and ود يسك Rudi Sek, which comes out of غور Ghaur: its waters are almost consumed in passing through the land; but what remains of it falls into the Zareh lake.

Sejestan is a fertile and fine country: it produces dates in abundance. Most of the inhabitants are wealthy and opulent. In the district called جي Reheje, they apply themselves very much to farming and husbandry. In this district are the towns of ما تناه المعاملة على Darghes, on the banks of the عناه المعاملة للمعاملة للمعاملة للمعاملة للمعاملة للمعاملة للمعاملة للمعاملة للمعاملة المعاملة المعام

The Khiljians are of a Turkish ( Tartar) race, who, in ancient times, settled in this country, between Hindoostan and the borders of Sejestan. They resemble the Turks or Tartars in personal appearance, and retain the dress and customs of that nation; and all speak the Turkish language.

Bost is one of the principal cities in the province of Sejestan; except زنج Zirenje, no city is larger than it. The inhabitants of Bost are polite and generous, resembling, in dress and manners, the people of Irak. It is a city well supplied with provisions, fruits, and dates: they trade from this city with Hindoostan.

From the vicinity of this place came the \* صغاريان Soffarians, who conquered Pars, Sejestan, Khorasan, and Kirman: they were four brothers, يعقوب عبروطاهر علي فرزندان ليث Yacoub, Omru, Taher, and Ali, the sons of Leith. Taher was killed at the gates of Bost. Yacoub died at his return from Baghdad, and his tomb is at Nishapour. Ali spent some time in Gurkan; then settled in كركان Dehestan. Yacoub, it is said, had originally been the servant of a coppersmith; and Omru, a camel-driver.

Tauk is a small town near Bost: it has a suburb, or neighbouring village, which supplies fruits and grapes for all parts of Seiestan: it has also reservoirs of water. خون Fereh is a large town. In the neighbouring villages there is much farming carried on; and there, also, are dates in great abundance. داور Talecan, are at two menzils distance from them: they are small towns near فيروزمنند Firouzmend, with running water and cultivated grounds.

<sup>\*</sup> For anecdotes of this extraordinary family, see the Bibliotheque Orientale of D'HERBELOT, articles Soffarian, and Leith, &c.

a simple polytone in the

The Latest of second back a court of

# ذكر مسافات سيستان

#### Distances and Stages of Sejestan.

The first merhileh from Sejestan to Herat is called مركونه Gurkouneh, three farsang. From Gurkouneh to بير Peir, four farsang: thence to بير Herir, one merhileh: thence to the bridge of the river of خره Fereh, one merhileh; and from the bridge to Fereh, one merhileh: from مرسون Dereh to كوسان Kousan, one merhileh: this is the boundary of Sejestan. From Kousan to اسغرال Asferan, one merhileh: from اسغرال Kariz, one merhileh: from Kariz to Siah Kouh, one merhileh.

## راه از سیستان به بست

#### Road from Sejestan to Bost.

The first merhileh of this way is called رسوق Resouk: to Serur, one merhileh; to the Dhey حروري Heruri, one merhileh. A narrow river (تنت perhaps the river's name) crosses this road: over it there is a bridge constructed of brick. From this bridge of Heruri to Rebat دهک Dhehek one menzil: thence

to Rebat ازسور Azsour, one menzil: then another Rebat; also the Rebat هستان Hestan; from Rebat Hestan to Rebat عبدالله Abdallah; and from Rebat Abdallah to Bost; and from Rebat Low Dhehek to within one farsang of Bost, the whole is desert.

### راه از بست بغزنی

#### Road from Bost to Ghizni.

thence to Rebat معون Firouzmend, one menzil: thence to Rebat معون Maaun, one menzil: from Maaun to Rebat Kur, one menzil; thence to the place called شهر المنابع المن

The boundary is the village or Dhey خساجي Khesajy; and the Rebat هزار ده Hezar Dhey is very large, and the first within the borders of غزني Ghizni; thence to غزني Ghizni is sixteen merhileh.

### راه از سیستان براه بیابان

Road from Sejestan by the Desert.

FROM جے Rohah to Rebat سنگین Senkin, one menzil: thence to Rebat به Bom; thence to Sehijan: total, fourteen merhileh.

## راه از سیستان بکرمان و فارس

Road from Sejestan to Kirman and Fars.

The first stage on the Fars road is خاوران Khaveran: the second, Rebat الماسي Berin, and thence to الماسي Berin, and thence to الماسي Gau Pelenk; thence to Rebat الماسي Cazi; thence to Rebat الماسي Keramhan; which five stages, altogether, are eight merhileh. There are five towns on the borders of Kirman, belonging to Seistan, built by عبرو ليث Omru Leith: here is the طاق Kantereh Kirman, which is a bridge; and طاق Tauk, on the road of عبرو ليث Gouir, five farsang. From Seistan to عبرو ليث Fereh), one merhileh; between Fereh عنو Kurreen, and between \*\*\* and قرين Farreh, three mer-

hileh; and this Farreh is opposite Kurneen or تربين Kerbin, near the desert. كوير Gouir. From Bost to كوير Sirvan, two merhileh; on the road of مروان Duar, cross the river Heirmend, one merhileh: thence to Durghesh, one day's journey: from درغش Naas to مرغش Hejrai, about one farsang; from هجراي Asfjai, three merhileh.

Now we proceed to describe the region of Khorasan.

### فكر ديار خراسان

Account of the Province of Khorasan.

KHORASAN, on the east, is bounded by part of Sejestan and Hindoostan; because all that lies beyond Ghaur may be esteemed in Hindoostan. To the west lie the desert of غزنه Ghazneh, and the borders of ماوراللنبر Gurkan. To the north of Khorasan, ماوراللنبر Turkestan. To the south the deserts of Fars and قومس Koumis, part of which extends towards the borders of عليستان Gurkan, حيل Dilem.

Now it is time to exhibit a Map of Khorasan, and to describe its various divisions.

#### (Blank Page for the Map.)

From the borders of کرمان Kirman to the coast of the Caspian خوارزم and to the boundary of خوارزم Khuarezm is all well inhabited, and cultivated, and fertile.

The city of Nishapour is situated on a level ground, and extends one farsang in every direction: the buildings are of clay. There are two considerable suburbs, well inhabited, with mosques. Here is a place which they call with they call with they call which they call with the go-

<sup>\*</sup> Station of the army...

vernor's palace is situated in the میدان حسین Meidan Hosein, near which is also the prison. The governor's palace was built by order of Omru ben Leith.

There are four gates. One is called در يول كوي معضل Der-i-poul; another, عضل Derwazeh Goui Moasel; the third is called در قربندن Der-i-Kohendez; and the fourth, Derwazeh poul Nekein دروازه پول نكيين. Kohendez is without the suburbs. The gate which leads toward Balkh and Maweralnahr is called عراق خبك Derwazeh Khebuk; and the gate towards دروازه خبك Gurkan and حراق المعادلة المعادلة والمعادلة والمعادلة

The city of Nishapour is watered by a subterraneous stream, which is conveyed to the fields and gardens, and falls into cisterns and reservoirs without the town; and there is a considerable stream, that waters the city and villages about it: this stream is called with Seka. In all the province of Khorasan there is not any city larger than Nishapour, nor any blessed with a more pure and temperate air. Here they make garments of silk and fine linen, which are in such esteem that they send them to all quarters.

The places depending on, and bounding Nishapour, are nume-

rous and extensive; as بوركان Bourkan, and ساوتك Maan, and الموتك Selutek, and تركان Turkan, and ساوتك Zozen, and أكندروحان Daven, and الموال Bahmanabad, and الموال Bahmanabad, and غيران Bahmanabad, and عربانات Saruan, and عربانات Rem-vadeh, and المناوات Mihrjan, and المناوات Asferin, and أويدين Zeidin, and المناوات Gurkan, and Tous, to the north of Nishapour, where is the meshid of Ali ben Mousa al Redha, on whom be the blessing of God! There, also, is the burial-place of Haroun \*.

In the mountains of Nishapour and Tous they find Turquoises. In former times the governors of Khorasan resided at Meru, or at Balkh; but the Taherian † family made Nishapour the capital. Many illustrious personages and learned men, as is well known, have issued from this place.

The city of one Meru, which is also called one Meru, Shahjan, is very ancient. Some say it was originally built by Tahmuras, or by Dhul Kernein (Alexander the Great). Here are three celebrated mosques: one which was erected at the first introduction of Islam, they call the old mosque. Four streams

<sup>\*</sup> The Khalif Haroun Arrashid died in the year of the Hegira 193, (A. D. 808.)

<sup>†</sup> The Taherian Dynasty began in the year of the Hegira 225, (A. D. 839), and lasted fifty-six years: it consisted of five princes.

water this city: near one of these the ancient walls and buildings were situated, of which some vestiges may yet be seen. There are four gates: one, the على Deri Sharistan, near the great mosque: the second is called على Deri Shehjan; the third, على Deri Ber; the fourth, على Deri Mish-kan; this is the gate of Khorasan. Near this gate was the camp and palace of Mamoun, where he resided until his succession to the khalifat. The مرف المل Rudi Amol is a considerable river: those streams which we have mentioned, all proceed from it; and it is called the مرفاب Murghab or the Water of Meru

Here Yezdegird, the last Persian monarch, was slain in a mill; which circumstance gave to the Mussulmans possession of Farsistan. From Meru also rose the splendour of the Abbassides; and Mamoun was at Meru when he became heir to the Khalifat. Various gallant generals and illustrious learned men has Meru produced; so that in more remote times, it was remarkable above all other places of Iran. Barzouieh, the physician who excelled all others of his profession, and بازيات Barbud, the musician who composed such delightful airs, were of this place. The melodies of Barbud are still imitated in this country.

The fruits of Meru are finer than those of any other place; and one cannot see in any other city such palaces, with groves, and streams and gardens. They manufacture silk at Meru; and I

have heard that the art of making it was originally transferred from Meru to Taberistan, and that they still send to Meru for the eggs of the silkworms, from the other cities. The cotton and linen of Meru are also highly esteemed.

Herat extends about half a farsang on the road of Busheng or Pusheng بوشنت. There are four gates; one on the road to Balkh; another, on the Nishapour road, called يوشنت Zeyadi; another, which they call مرازه خشك Derwazeh Khushk. All the gates are made of wood, except that on the road to Balkh, which is of iron, and situated in the midst of the city. In all Khorasan and Maweralnahr there is not any place which has a finer or more capacious mosque than Heri (or Herat). Next to it

<sup>\*</sup> Or هري Heri.

<sup>+</sup> Aserinan or اسربناری Aserbenan.

we may rank the mosque of Balkh; and, after that, the mosque of والمسيس Seiestan.

At the distance of two farsang from Herat there is a mountain, between which and the city there is not any garden, orchard, nor water, except the river of the city and a bridge. In all the other directions there are gardens and orchards. This mountain, of which we have spoken, produces not either grass or wood, or any thing but stones, which serve for mill-stones. Here is a place inhabited called was Siccah, with a temple or church of Christians.

many orchards and gardens. خسان Hessan is smaller than Malan, and has but few gardens, and little running water. Aserinan is more remarkable for pasture and tillage, than for orchards and gardens; and the inhabitants of this village are hereticks or schismaticks\*. ماراباك Marabad is well supplied with water, and abounds with gardens. اسغران Asferan has four towns belonging to it.

يوشنك Pousheng is about half the size of Herat, and built on the same plan. The towns depending on Pousheng are, خسروكرد Khosrugird, المراكب Kouseri and المراكب Hereh. Pousheng produces such a number of arar trees, as is not to be found in all Khorasan beside: they are sent to all parts. The river of Pousheng comes from Heri, and runs on to سرخس Sarkhes; but in a season of excessive heat the water does not run so far. Pousheng has a castle, with a ditch: it has three gates.

کوسري Kouseri is a smaller town than Pousheng; but it is well watered, and has gardens, groves, and orchards.

بادغيس Badghis has several places within its territory: The

خوارج \*

<sup>†</sup> I find in the MS. Dictionary Borhan Kattea, that عرعر is the Arabick for mountain cypress, سرو ڪوهي

Rest, and کوه سیم Hharur, and کالون Kaberoun, and کالون Kaboun, and کالون Dehestan. The inhabitants of Koui Ummabad are of the Shian \* sect. The Kouh Seim contains mines of silver. There are running streams at Koui Ummabad, and at Harur; but for the purposes of husbandry rain water is used there; also at Kaloun and Kaberoun, where they have well water. The silver mines are on the road to Sarkhes.

Keif is a smaller place than بين Bein. Bein is larger then Pousheng. Both Keif and Bein are well-watered, and abound in gardens and orchards.

Meru-al-rud † is a larger town than Pousheng, with a considerable river, which is the same that runs to Meru (Shahjan). Here are extensive gardens and orchards. The town of موافق Koushek Ahef is also well watered, and has gardens, but not equal to those of Meru-al-rud. The air of are many gardens and plantations. Talkan is about the same size as Meru-al-rud: it is situated amid hills; but has running water, and orchards that produce good fruit.

أوركام Gourkam is the name of a district, where there is a colony of Jews. شيورقان Shiur Kan is a district, with a village called كندر San is a small town, the inhabitants of which are of the Shian sect; it is smaller than Meru-alrud: it has running water with some cultivated grounds, and gardens, and orchards. In the district of Gourkan the Sekhtian Gourkani (a kind of Morocco leather) is prepared, which they send to all parts of Khorasan. From Shiurkan to Amar is one merhileh; and from Shiurkan to Kanderm, four merhileh.

Two towns belong to غرجسان Ghurjestan, one called, المناسبة Surmin, nearly of equal size. Neshin produces great quantities of rice\*; and Surmin of dried grapes. From Neshin one goes to the عن Derreh of Meru-al-rud; and from Neshin to Surmin is the distance of one merhileh. غور Ghaur, which is a considerable district, I shall enumerate among the regions of Islam, or Mohamedanism: because many True Believers dwell there. It is a mountainous country, well inhabited, with running streams, and gardens,

سرخس Sarkhes is a city between Meru and Nishapour, situated on a level, without any running water but that which

<sup>\*</sup> برنج without points, may also be oranges, ترنج without points, may also

comes from Pousheng\*. It is computed that Sarkhes is as large as Meru-al-rud: It is a populous and thriving city: the air is wholesome: the inhabitants drink well-water, and they employ horses or asses in their mills.

Nesa is a city of the same magnitude as Sarkhes: it is pleasant and well supplied with water running amidst the houses and streets, and various orchards, groves, and gardens.

تاين Kaein is as large as Sarkhes; all the buildings are of clay; it has a fort, with ditches, and a mosque, and a governor's house: the water which they drink there is conveyed in trenches; it has but a few orchards or gardens, and the air is cold.

deisin† is smaller than Kaien: it has some trees, and the water is conveyed in trenches.

Chun is smaller than Teisin; it has fine gardens, and very little water: the inhabitants have sheep and other beasts.

Kubabeh is larger than Chun, and has two villages belonging to it: the water which they use is brought in trenches. Of all these places which we have just mentioned the air is cold; and an ample desert stretches out between them, where shepherds reside.

In the district of Kaien, on the road leading to Nishapour, is found such excellent chalk, that it is sent into all parts. Throughout all the region of Kouhestan there is not any river water: the inhabitants, therefore, drink water preserved in trenches, or well-water. Here they manufacture very fine linen, hair-cloth, and similar stuffs.

Balkh.—Of Balkh these are the various districts and divisions: سبنگان Tokharestan, خار شنان Semengan, نخارستان Baghelan, سکلند Sekilkend, والين Zualein, الهر Rawer, الهر Taikan, سبکرست Sehekemest طايقان Serai Aasim, الهر Werwa, سراي عاصم Hesheb, اندراب Merab, سراي عاصم Mudr, and مالا Kah. The towns in the hilly part of this country are, شهران Shehran, مالا الوكند Hellaverd, and هالورد Kaweil, الوكند Eavakend, الوكند Sekandereh, الموليل Sekandereh, الموليل Sekandereh, الموليل Satir: but we descibe these cities of the hilly country as belonging to Maweralnahr; but some may be esteemed rather in the territory of بدخشان Badakshan.

The city of بالخ Balkh is situated on a level ground, at the distance of four farsang from the mountains: it has ramparts, with a castle and mosques; and extends about half a farsang: the buildings are of clay. There are six gates. The first of these is called در د العام Deri Nubehar; another, the د العام Deri Rehabeh: another, the د العام العام Derwazeh Hindouan

(the gate of the Indians): another is called در جهودان Deri Shest-bend (the Jew's gate): another, در شعت بند Deri Shest-bend; and one called در التحيي Deri Yahia. Through the town runs a stream called the رود هاس Rudi Haas, which passes out at the gate of the Nubehar: this stream turns ten mills, and waters several villages and districts, and flows as far as سياه كرد التحقيق Siahgird. In the direction of every gate there are gardens and orchards. The walls of Balkh are made of clay, and there is not any ditch.

Of طایقان Tokharestan the largest city is طایقان Taikan, situated on a plain, in the vicinity of mountains. It is watered by a considerable river, and has many orchards and gardens. Anderabeh is situated between the mountains and اندرابه Rud Anderabeh; the other رود اندرابه Rud Kasan; with gardens and orchards. The other towns of Tohkarestan are nearly of the same size as these; but Taikan is the largest of all.

Sualein and دراب Derab are two towns, with running water, and considerable plantations of trees. اسكندره Is-kandereh, or Sekandereh, is situated in the midst of the mountains. خش Khesh is the largest town of this mountainous country; also, the towns of مننک Mank and مننک Melenk are amongst the hills, where there are various streams, which, as

they approach ترصد Termed, are collected together, and fall into the river بالمانية Jihoon, (the Oxus.)

with Mank is a larger town than Melenk; but the houses of both are made of clay. Badakhshan is smaller than Mank. The neighbouring grounds are well cultivated, and the district populous, with many gardens on the banks of the river. The hills here abound in excellent cattle; and Badakhshan produces the ruby (الجرد) and lapiz lazuli (الجرد). The mines are in the mountains; and there is also much musk at Badakhshan.

Penjhir is a town situated on the mountains, containing about ten thousand inhabitants, people of bad character: here are gardens and running water, but husbandry is neglected.

Jarianeh is a smaller town than Penjhir. Between these two places are the mines of ore, in which the people dwell, without gardens, orchards, or tilled lands. The river of Penjhir runs through the town, and passes from Jarianeh till it comes to فروان Ferouan, and so proceeds into Hindoostan.

e Bamian is a town about half as large as Balkh, situated on a hill. Before this hill runs a river, the stream of which flows into غرجستان Gurjestan. Bamian has not any gardens nor orchards, and it is the only town in this district situated on a hill: all the others have gardens and orchards, except غزني Ghizni, which has not any. A stream runs through Ghizni, than which

of all the towns in the districts of Balkh, none is more wealthy or commercial, being the pass or frontier of Hindoostan.

Kabul is a town with a very strong castle, accessible only by one road: this is in the hands of the Mussulmans; but the town belongs to the infidel Indians. They say that a king is not properly qualified to govern, until he has been inaugurated at Kabul, however distant he may have been from it. Kabul is also (like Ghizni) a pass into Hindoostan. The fruits of a warm climate, which abound at Balkh, are brought to Kabul, except dates, which do not grow at Balkh, where snow falls. Kabul is situated in a warm climate, but does not produce date trees.

shawr is a mountainous country. In the places about it there are Mussulmans; but Ghawr is mostly inhabited by Infidels. Here are great mountains. The dialect of Ghawr is like that of Khorasan. It is populous, containing many running streams; and I have described it as belonging to Khorasan, because it borders on that province; in like manner including Bamian, and Penjhir, and Maweralnaher, as far as Turkestan. The mountains of these places all abound with mines.

But the Jihoon (or river Oxus) and خوارزم Kharezem, and Amol, and j Zam, we reckon as belonging to Maweralnahar (Transoxania); and shall speak of them accord-

ingly. Kharezem is situated on the borders of the (Caspian) sea; and the bounds of it, from Balkh and Meru and its other extremities, are all a desert, in which there is not any thing but sand. This desert affords not any running stream: the people use well-water until you come as far as Meru.

Sheep are produced in Ghizni, and Ghaur, and Khilje. Garments of silk and linen are brought from Balkh and Nishapour. The best sheep are those of Ghizni; and the best water, that of the river Jihoon. The men of Balkh are ingenious, and learned in religion and law, and of polite manners. Nishapour is the pleasantest part of Khorasan, and the inhabitants of the most amiable and chearful disposition. The warm parts of Khorasan are, should should should be should be

### مسافات خراسان

Of the Roads and Stages of Khorasan.

WE shall not here particularly describe the roads and stages of Khorasan, because they are already sufficiently known. We shall content ourselves with mentioning, that from the borders of Nishapour, to the village or معنى Dhey Kurdan, on the confines of تومس Asedabad, is a distance of seven stages or اسدایان menzils; and from Dhey Kurdan to منزل Damghan, five menzil; from Nishapour to Meru, three menzils: and from Meru to مرف المعنى Amol, on the banks of the river Jihoun, two menzil: from Nishapour to امدل المعنى الم

Heri (or Herat), twelve merhileh: from Meru to المورد Baverd, six merhileh; from Meru to المورد المود Baverd, six merhileh; from Meru to المورد المود المورد المور

thirteen merhileh\*: From Termed to زم Zam, five merhileh; from Zam to Amol, four merhileh: from Amol to Kharazm, twelve merhileh: and from Kharazm to the sea (دريا) six merhileh.

These are the well-known stages and routes of Khorasan.

Bouzgan, going by the left towards Nishapour, to المالية Malez, one merhileh; (this is not the Malez belonging to Heri:) from Malez to المالية Jaum, one menzil; and to المالية Sekan, one menzil: from المالية Sekan, one menzil: from المالية Sekan المالية Sekan, one menzil: from المالية Sekan الم

<sup>\*</sup> This passage seems so obscure, that I shall present it to the reader in the original Persian:

از بلنج تا کنار جېحون تا درياي خوارزم از بدخشان ترمد بر سمت جېحون سېزده مرحله دارند

journey; from Mihrjan to اسغراین Asferein, two days journey: and when you go from Bahmanabad to Mihrjan, the first day brings you to a منزل کاه menzilgah, or halting-place; the second, to Mihrjan.

## ذكر مسافات مرو

Account of the Stages and Roads of Meru.

Trom Meru to کسر Keseher, one menzil: from Keseher, by the skirts of the desert of Kharazm, and from Meru to كندالغان Dendalekan, two merhileh. The road of سرخس Sarkhes, the road of غزنين Baverd, and سوسيغان Susikan, and غزنين Ghaznein, or غزنين Ghurnein, go to Dendalekan. پون Chun is a town of three farsang distance between the roads of Sarkhes and Baverd; and Susikan is one menzil farther.

#### Roads and Stages of Balkh.

FROM خلخ Balkh to الموروزه); from Khulm to خار Balkh خلخ Khulm, two days journey (دو روزه); from Khulm to Valein, two days journey; from Eadakhshan, seven days journey; from Khulm to Sebenjan\* or سنجان Senjan, one day's journey;

from Sebenjan to اندرابه Anderabeh, five days journey; from Anderabeh to عاريانه Jarianeh, three days journey; from Jarianeh to Penjhir, one day's journey; from Balkh to Baghalan, six merhileh; to ه Kah, one menzil; from Balkh to طبسيان Shiukan, three merhileh; from قاين Kaien to طبسيان Tebsein \*\* \* three merhileh; to طالقان Talkan (or Taikan), three merhileh; and from Talkan to مروالرود Meruar'rudd, three merhileh.

## ذكر مسافات شهرهاي قهستان

Account of the Distances and Roads of the Towns in Kuhestan.

FROM قاین Kaein to وزن Ruzen, three merhileh; from Kaien to طبسین صریان Tebsein Merian, two days journey; from Kaein to چون Chun, one day's journey; from Chun to خوست Khust, one farsang; from Kaien to Tebsein, three merhileh.

### ذكر ماورا النهر

Account of Maweralnahr, or Transoxania.

To the eastern side of Maweralnahr are, the borders of Hindoostan. To the west it has the land of غزنين Ghaznein, and the borders of طوران Farab, and فاراب Touran, and down to غزاب Farab, and مركند Soghd, and سغد Soghd, and مركند Bokhara, as far as خوارزم Bokhara, as far as خوارزم Deria).

Turkestan, as far as غيانه Ferghanah, and down towards خياله Khotl, on the river جيات Heriat. To the south, Maweralnahar begins from بدخشان Badakhshan, along the river المعالية خيالي خوارزي Jihoon, up to the sea or lake of Kharazm (درياي خوارزي Deriay Kharezm) in a straight line. We place Kharazm and Khotl in Maweralnahar, because Khotl is situated between the river Heriat and the river Wekhshab رود وخشاب; and the town of Kharazm is on that side of the river, and nearer to Maweralnahr than to Khorasan.

This is the delineation of Maweralnahr.

(Here one page is left blank for a Map.)

The province of Maweralnahr is one of the most flourishing and productive within the regions of Islam or Mahommedanism. The inhabitants are people of probity and virtue, averse from evil, and fond of peace. Such is the fertility and abundance of this country, that if the other regions were afflicted by a scarcity or famine, the stock laid up on the preceding year in Maweralnahr would afford ample provision for them all. Every kind of fruit and meat abounds there; and the water is most delicious. The cattle are excellent: the sheep from Turkestan, خزنین Ghaznein, and Samarcand, are highly esteemed in all places.

Maweralnahr affords raw silk, wool, and hair, in great quantities. Its mines yield silver, and tin or lead (الزيز), abundantly; and they are better than the other mines, except those of silver at Penjhir; but Maweralnahr affords the best copper and quicksilver, and other similar productions of mines; and the mines of sal ammoniac (نوشاك ) (used in tinning or soldering) in all Khorasan, are there\*. Like the paper made at Samarcand, there is not any to be found elsewhere. So abundant are the fruits of سغن Soghd, and سغن Astersheineh, and فرغانه Ferghanah, and جاء Chaje (or Shash), that they are given to the cattle as food. Musk is brought from تبت Tibbet, and sent to all parts. Fox-skins, sable, and ermine skins, are all to be found at the bazars of Maweralnahr.

<sup>\*</sup> I have translated this passage literally,

Such is the generosity and liberality of the inhabitants, that no one turns aside from the rites of hospitality; so that a person contemplating them in this light, would imagine that all the families of the land were but one house\*. When a traveller arrives there, every person endeavours to attract him to himself, that he may have opportunities of performing kind offices for the stranger; and the best proof of their hospitable and generous disposition is, that every peasant, though possessing but a bare sufficiency, allots a portion of his cottage for the reception of a guest. On the arrival of a stranger, they contend, one with another, for the pleasure of taking him to their home, and entertaining him. Thus, in acts of hospitality, they expend their in-The Author of this work says, "I happened once to be "in Soghd, and there I saw a certain palace, or great building, "the doors of which were fastened back with nails against the I asked the reason of this; and they informed me, that "it was an hundred years, and more, since those doors had been "shut: all that time they had continued open, day and night: " strangers might arrive there at the most unseasonable hours, or "in any numbers; for the master of the house had provided "every thing necessary both for the men and for their beasts; " and he appeared with a delighted and joyful countenance when

<sup>\*</sup> If the simplicity of this beautiful eulogium should please the reader as much as it has delighted the translator, he will, perhaps, derive additional satisfaction from perusing this part of it in the original:

و اكر كسي تامل كند پندارد كه همه ورا ماورا النهر باينمعني بك خاند است

"the guests tarried a while. Never have I heard of such things in any other country. The rich and great lords of most other places, expend their treasures on particular favourites, in the indulgence of gross appetites and sensual gratifications. The people of Maweralnahr employ themselves in a useful and rational manner: they lay out their money in erecting caravanserais or inns, building bridges, and such works. You cannot see any town or stage, or even desert, in Maweralnahr, without a convenient inn or stage-house for the accommodation of travellers, with every thing necessary. I have heard that there are above two thousand rebats or inns in Maweralnahr, where as many persons as may arrive shall find sufficient forage for their beasts, and meat for themselves."

The Author of the book further says, "I have heard from a "respectable person who was with ناصر احمد Nasser Ahmed, "in the war of Samarcand, that of all his immense army, the "greater part were men of Maweralnahr; and I have heard that " معتصر Motasem wrote a letter to عبدالله بن طاهر Abdallah "ben Taher, and sent a letter to معتصر Noah ben "Asek. The answer of Abdallah was, that in Maweralnahr "there are three hundred thousand خلاله المعادة وعدا المعادة

"well disciplined, and furnished with implements of war, that they are not to be equalled in any region of Islam. And among the lower classes there are farmers, who possess from one hundred to five hundred head of cattle. Notwithstanding all this, there are not any people more obedient to their kings; and at all times the Turk soldiers had the precedence of every other race, and the Khalifs always chose them on account of their excellent services, their obedient disposition, their bravery, and their fidelity."

Maweralnahr has produced so many great princes and generals, that no region can surpass it. The bravery of its inhabitants cannot be exceeded in any quarter of the Mussulman world. Their numbers and their discipline give them an advantage over other nations, which, if an army be defeated, or a body of troops lost at sea, cannot furnish another army for a considerable time; but in all Maweralnahr, should such accidents happen, one tribe is ready to supply the losses of another without any delay.

In all the regions of the earth, there is not a more flourishing or a more delightful country than this, especially the district of Bokhara. If a person stand on the "Kohendiz" (or ancient eastle) of Bokhara, and cast his eyes around, he shall not see any thing but beautiful green and luxuriant verdure on every side of the country: so that he would imagine the green of the earth and the azure of the heavens were united: And as there are green

fields in every quarter, so there are villas interspersed among the green fields. And in all Khorasan and Maweralnahr there are not any people more long-lived than those of Bokhara.

"It is said that in all the world there is not any place more " delightful (or salubrious) than those three: one, the Soghd of "Samarcand; another, the Rud Aileh; and the third, the Ghu-"tah of Damascus \*." But the Ghutah of Damascus is within one farsang of barren and dry hills, without trees; and it contains many places which are desolate, and produce no verdure. "fine prospect ought to be such as completely fills the eye, and " nothing should be visible but sky and green †." The river Aileh affords, for one farsang only, this kind of prospect; and there is not, in the vicinity of it, any eminence from which one can see beyond a farsang; and the verdant spot is either surrounded by or opposite to a dreary desert. But the walls, and buildings, and cultivated plains of Bokhara, extend above thirteen farsang by twelve farsang; and the with Soghd, for eight days journey, is all delightful country, affording fine prospects, and full of gardens, and orchards, and villages, corn fields, and villas, and running streams, reservoirs, and fountains, both on the right hand and on the left. You pass from corn fields into rich mea-

<sup>\*</sup> To this passage the *Tarikh' Tabari* alludes, in a chapter relating the Virgin Mary's flight from Jerusalem with Christ.—The original Persian is given in the Preface.

وتماشاكا الا جنان بايد كه چشم از و پر شود كه جز اسمان و سبزي نتوان ديد ا

We have placed, as first of the borders of Bokhara, from the banks of the Jihoon, the Kourehs and Districts of Maweralnahr. From the Jihoon is the territory of Soghd, and Samarcand, and Siroushteh, and Chaje, and Ferghaneh, and back, from the borders of Samarcand to نصلت Kish, and الله Cheghanian, and الله Khotlan, till one comes to the river Jihoon. منه Khotlan, and تولاز Cobadian, as far as الله Kharezm, and الله Ailak, are reckoned as belonging to Chaje, and included in Ferghanah. Khuarezm we have assigned to Maweralnahr; and we must reckon as part of Soghd, Bokhara, and Kish, and we must reckon as part of Soghd, Bokhara, and Kish, and we must reckon as part of Soghd, Bokhara, and Kish, and included in Ferghanah. We begin with Maweralnahr, and the district of Bokhara; and then we speak of the river Jihoon.

This river rises within the territories of بدخشان Badakshan,

and receives the waters of many other streams. The river Wekhesh joins it: then the river نومان Nouman, which is the river of نارغی Menek. The third is the river نارغی Farghi; the fourth river is that of اندنجاراغ Andenjaragh; the fifth, the river فخشاب Wekhshab, near قباديان Kobadian. All these rivers fall into the Jihoon: the river Wekhshab comes out of Turkestan, into the land of ekhsh, near a mountain, where there is a bridge between Khotlan and the borders of ويشكر و Weishkird. From that it runs towards Balkh, and falls into the Jihoon at Termed. The Jihoon then proceeds to WK Ralef, and from Kalef to j Zam, and from Zam to Jamoui, and from Amoui to خوارزم Khuarezm, and flows into the lake of Khua-There is not any town watered by the Jihoon, until you come to Zam: there the inhabitants derive some benefit from it; still more at Amoui: but the chief advantage of the Jihoon results to Kharezm.

The first district of Maweralnahr, situated on the river Jihoon, is Khotlan: there are also Wekhsh, and other districts. Near Wekhsh there are some districts, such as Dekhan, and Sekineh: these two belong to the Infidels. Boys and girls are brought from these places. There are mines of gold and silver in Wekhshab. The mountainous country, bordering upon Tibet, is very populous, well cultivated, abounding in fruits, and excellent cattle; and the climate is very pure and healthy.

تروست Termed is a city situated on the banks of the Jihoon: it has a castle and suburbs, and ramparts: the government palace is in the kohendiz, or castle; the prison is in the town; the mosque, and the bazars, in the suburbs. The buildings are of clay; all the streets and bazars are paved with burnt tiles. They drink the water of the Jihoon; and use, for the purposes of agriculture, the water of the river Cheghanian

Weishgird is about the same size as Termed. From the borders of Weishgird to شویان Shuman, to near Cheghanian, they cultivate saffron. شویان Kobadian produces madder (روناس). Cheghanian is larger than Termed; but Termed is more populous, and better supplied. اخسیک Akhseik is opposite تعادیا Zam. Zam is on the borders of Khorasan, but reckoned among the territories of Maweralnahr: it is a small town, and the inhabitants deal in cattle. Zam, and Akhseik, on the banks of the Jihoon, are both at the extremity of the desert.

Khuarezm is the name of a region distinct from Khorasan. All round Khuarezm the desert extends. One side of it borders on غزنين Ghaznein; that is the western side. The western and southern sides are bounded by Khorasan and Maweralnahr. After Khuarezm and Jihoon, there is not any town until you come to the lake. Khuarezm is situated on the northern side of the Jihoon. On the southern side of the Jihoon is كركانج

smaller town than Khuarezm; but it is the pass into various parts: from it the caravans set out for Khorasan and Gurkan, and if Ghizni, and Khozar, and other places.

It so happens, that one half of Khuarezm should appear in the map of Khorasan, and the other half in the map of Maweralnahr: but we have wished not to separate those parts, or render the reference to the map more difficult.

These are the other cities of Kharezm: المراقع Deraan, المراقع Hesarasp, مراقع Chereh, المراقع Medjer, المراقع Khouas, كول Nouran, المراقع Khouas, كول Kirdan, المراقع Khouas, كول Merda, المراقع Jefan, المراقع Memha, المراقع Hasker, المراقع Kanjesk. The chief place of that territory is called للمراقع Kab; it has a castle now in ruins. There was a town here which the water destroyed, and the people built another higher up; and the water has approached the castle, and, it is feared, will ruin it also. The mosque is in this castle, and near it is the palace of the خوارزم شاه Khuarezm Shah: near the castle is the prison: and in the midst is a little river called خوارزم شاه Kherdour, and the bazar is on the banks of it; the length of it is about three farsang. The gates of the city are, for the greater part, demolished; but they have prepared new ones.

The first border of Khuarezm is called alle Taheriah, in

the direction of Amoui, an inhabited country on the south of the On the north side of Khuarezm there is not any river Jihoon. population or cultivation, until one comes to the village which they call غار الحيد Ghar-al-haiah; from that to Khuarezm there is some appearance of inhabitants and of buildings. At six farsang distance, before you come to this village, there is a river which joins the Jihoon, and on the banks of this are many villages and hamlets; this river is called کا وخواره Gaw-Khareh; in breadth it is about five  $\downarrow guz$ ; boats ply on it. After runing two farsang, there is another river branching from it, which they call Gurbah رود كبية; it waters many villages, but is not very broad: from this, for about one merhileh in breadth, the villages and buildings become more numerous; and when you come to Korkanje, at two farsang back, there is the extremity of the borders of Khuarezm; and at five farsang a ruined village, called کراغ Koragh, near a mountain: from which, and from Hezarasp, on the western side of the Jihoon, there are streams running from that river: Here is Amoui; and there is another river about half as large as the Gaw Khareh, on which boats ply at within two farsang of Hezarasp. This river is called Rudi Kurd Khouas, and is larger than the river of Hezarasp. There is also the river - Heireh, on which boats ply.

From the river old Dal to Khuarezm is two farsang. The river specific Bouh is in the district of Korkanje. The water of the

river Dal comes to the village of liver. Anderbaz, where there is a bridge that admits boats; from this place to Korkanje is a distance of one merhileh.

and there is another river below Khuarezm four farsang, which receives its waters from four different places; when they are united, they form a stream about as large as that of the river Bouh. It is said that the Jihoon crosses this river; and that, when the waters of the Jihoon sink, the stream is also diminished. There are many streams on the northern side of the Jihoon, at one farsang from the town called Medeminiah; and all the villages along have small streams. The Jihoon falls into the lake at a place called Khiljan, where there is not any village, nor any buildings; the people live by fishing. On the banks of this lake is the land of Aubgir, and from the other to Korkange; both of these are on the banks of the Jihoon.

Before one comes to the the river Gaw Khareh there are some mountains, amidst which the Jihoon runs: this place is called بوقسة Boukeseh; and from the place where the Jihoon falls into the lake or sea (دريا), to that place where the river of Chaje falls into it, is a journey of ten days. The river Jihoon is frozen in win-

ter, so that loaded carriages pass over it. The ice begins at Khuarezm, which is the coldest place upon the Jihoon.

On the banks of the sea or lake of Khuarezm (دریاي خوارزم) there is a mountain called چغاغر Cheghagher: here the ice continues from winter till near the end of summer. The circumference of this sea or lake is an hundred farsang: its waters are salt or bitter; and the river Jihoon, the river خاج Chaje, and many other streams, flow into this lake: yet this increase of water is not perceptible; and it is generally supposed that there is a communication between this lake and the Caspian Sea (Deryai-i Khozr): between these two is a distance of twenty merhileh.

Khuarezm is a town well supplied with provisions, and abounding in fruits; it affords not any walnut-trees. Linen and wool are manufactured there, and also brocade. The inhabitants are people of high reputation and polished manners: the men of Khuarezm are great travellers; there is not any town in Khorasan without a colony of them. The lower parts of the land of it Ghuz belong to Khuarezm: the inhabitants are active and hardy. The wealth of Khuarezm is derived from its commerce and merchandize. They have carpets of will siklab, and of its commerce and they bring to Khuarezm, from Khozr, the skins of foxes, and martens, sables, and ermines.

Bokhara in Maweralnahr first: at all times it has been the seat of government. Bokhara is called "Bounheket: it is situated on a plain; the houses are of wood, and it abounds in villas, and gardens, and orchards; and the villages are as close one to another as the groves and gardens, extending for near twelve farsang by twelve farsang: all about this space is a wall, and within it the people dwell winter and summer; and there is not to be seen one spot uncultivated, or in decay. Outside this there is another wall, with a small town and a castle, in which the Samanian \* family ("I), who were governors of Khorasan, resided. This kohendez, or castle, has ramparts, a mosque, and bazar.

In all Maweralnahr or Khorasan, there is not any place more populous and flourishing than Bokhara. The river of Soghd (رود سغد) runs through the midst of it, and passes on to the mills and meadows, and to the borders of يمكن Beikend; and much of it falls into a pond or pool near Beikend, at a place called سام كوس Sam Kous.

Bokhara has seven gates: one is called the טר ליונייט Deri Sharestan; the second, טר טרע Deri Derou; the third,

<sup>\*</sup> For some account of this dynasty, and of Nasser Ahmed, mentioned in page 235, see the Appendix.

There are, besides, some gates among the bazars, such as the كريول حسان Der Ahenin, or iron gate; the كريول حسان Deri Pool Hesan; and a gate near the mosque of and between these two gates there is another called عربي Der Rejieh: there is also a gate near the villa of ابوهاش Abu Hashem, and near the bazar; and one near the كوي مغان Deri Samarcand.

There is not any running water between the city and the gate

of the kohendez: they bring water from the main river; and this river furnishes some other streams: one is a considerable river called فسرك Feserdeh, coming from the river of Bokhara, at a place which they call ورع Wera; and it descends by the gate of Serou-keseh ابو ابراهيم, till it comes to the lands of ابو ابراهيم Sheikh ابو لغضل Sheikh ابو لغضل Sheikh ابو لغضل Fazel, and falls into the river Nukendeh, رود نوكنده On this river are situated near two thousand villas and gardens, exclusive of corn fields and meadows; from the mouth of this river to the place where it falls into the Nukendeh is a course of about half a farsang.

There is another stream, called the رود باسكان Rud Basegan, proceeding from the main river through the middle of the city near the mosque called تزازان Kezazan; and there is another stream which comes from near the mosque called عارض Aarez, and flows into the Nukendeh; this is called the جويبار عارض Jouibari Aarez.

 near ريكستان Reikestan, and flows on to the villa of Rebah, and waters a thousand summer-houses, and gardens, and groves. The river of Reikestan passes through that place to which it affords water, and to the kohendez, the suburbs near the ramparts, and the government house; and after that it proceeds to the villa of علام المعلق المعلق

The villages Ferghaneh and بورق الموابس Sefli, بومة Sefli, بومة المورق المورق

Near the district of طواویس Touaveis, before you come to the gate of Bokhara, there are many streams which water the villages and meadows. One of these is the river Kaferi Kam which runs to وكافري كا فري كا كان كالم Werkaneh; and the river جوفان Jerghan, which waters another district and goes on to in the village of which waters a district, runs on to the village of in the river عند المستند Berjed, on which is a hamlet; and the river المستند Besteh, and the river المستند السند ال

Of the rivers we have heretofore enumerated, the greater number proceeds from the river of Soghd, on which boats ply. The inclosure or wall round Bokhara contains twelve gates. There is not any hill or desert; all is laid out in castles, villas, gardens, corn-fields, and orchards. The wood which they use for fuel is brought from their gardens, and they burn also reeds and rushes. The grounds of Bokhara and of Soghd are all in the vicinity of water; whence it happens that their trees do not arrive at any considerable height; but the fruits of Bokhara are more excellent than the fruits of any part of Maweralnahr. Corn is brought to Bokhara from Maweralnahr and other places.

There is a mountain called فركة Zarkah, in the vicinity of Bokhara; it goes between Samarcand and كش Kesh, and joins the border of Ferghaneh, and اطرار Atrar, and goes on towards the confines of Cheen; and this mountain is skirted by a desert in the borders of Ferghaneh and ايلاق Ailak, as far as جرجوه Jerjereh.

In Ferghaneh there are mines of sal-ammoniac, and of copperas or vitriol, of iron, and quicksilver, and brass; also of gold, and of turquoise stonc; and in this mountain there are springs of naphta, and of bitumen, and resin; also a stone that takes fire and burns. There is, likewise, water, which in summer is frozen, and in the depth of winter is warm. There are some districts of Bokhara within the walls, and some without: of those within the walls, and at a stated time, once every year, the people assemble in it from Maweralnahr: it has pleasant gardens, and orchards, and running streams, and an ancient castle, with suburbs, and a mosque: the inhabitants manufacture linen.

The other towns within the walls are nearly of equal size one with another. خرفانت Kerjinet is a large town; خوفانکت Medmamehelet are of equal size. Every town of the territories of Bokhara has a district belonging to it, except بیکند Beikend, which has not any village, but contains near a thousand Rebats.

The town of قرین Kerin is near the river Jihoon. The people of Bokhara speak the language of the people of Soghd: they are ingenious: and in business they use direms: their silver is عذرقي Azerki, or غدرقي Ghederki; and the mode of purchasing used in Maweralnahr does not pass among them. For the greater part they wear the tunick قبا and the cap

At Bokhara, within the city, there are bazars, where, on certain appointed days, the merchants assemble in great numbers, and transact much business. Bokhara and its territories produce I have heard a peculiar circumstance mentioned, concerning the Kohendiz or castle of Bokhara; which is, that they never have brought out of it the bier or coffin of any prince, and that any person once confined there is never seen again. " is said that the inhabitants of Bokhara are originally descended "from an ancient tribe, which emigrated from Istakhar and " settled there\*." The Samanian princes resided at Bokhara; the territories of which and Maweralnahr were under their jurisdiction: the people of Bokhara were so obedient, and so observant of their treaties, that the sovereigns chose to reside among them. The kings of Khorasan were descended from the race of Saman. Ismael ben Ahmed resided there: the people of Khorasan had behaved treacherously towards him; and his children also resided at Bokhara. Before that, the governors of

و كوبند كه اصل مردم بخارا در قديم قومي بوده اند از اصطخر انجا انتقال كردداند \* 

K K 2

Maweralnahr dwelt in Samarcand, at جاج Chaje, or فزغانه Ferghanah; but since that the seat of government has been removed from Khorasan to Bokhara.

between that, and between the road, is a distance of one farsang. مغكان Moghkan is five farsang distant from the city, on the right hand of Beikend, and from it to the road is a space of three farsang. ونديه Rendieh is at four farsang from Bokhara. ونديه Bumeheket is on the road of مواويس Touaweis at a distance of four farsang.

From رمنيه Kermeniah to Beikend is one farsang in the borders of Soghd. Bumeheket is situated on the river of Soghd. Soghd is adjacent to Bokhara. After passing Kermenieh one comes to Debousi.

The capital of Soghd is سرقند Samarcand; it is situated on the southern side of the river of Soghd. It has a castle, and suburbs, and fortifications, with four gates; one, the مر جین Deri Cheen, or the China gate, on the east; the مر نوبها Deri Nubehar, or the spring gate, on the west; on the north, the مر ازه کش Deri Bokhara, or Bokhara gate; and on the south, the مروازه کش Derwazeh Kesh, or Kesh gate.

There is running water through the streets and bazars of Sa-

marcand. The city is surrounded by a deep ditch, and a dyke, by which water is conveyed. The most flourishing and populous quarter of Samarcand is that called the Seri tauk, where there is the fountain of Arziz: and the shops of the bazar in this place are very numerous; for many legacies and gifts have been appropriated to the buildings about this fountain, which are in the charge of Guebres (or Fire-worshippers) who watch winter and summer.

There is a mosque in the suburbs, near the spines kohendiz: and in the river Arziz there are springs, and rivulets from it water the gardens and orchards. The government palace is in the kohendiz; and the citadel is near the river of Soghd; and the walls of these fortifications are about two farsang in extent. There are many villas and orchards, and very few of the palaces are without gardens: so that if a person should go to the kohendiz, and from that look around, he would find that the villas and palaces were covered, as it were, with trees; and even the streets and shops, and banks of the streams, are all planted with trees.

Samarcand is the great pass into Maweralnahr; and the seat of empire was at Samarcand until اسبعیل بن احبد Ismael ben Ahmed removed it to Bokhara.

The walls of the fortifications have several gates; such as the مر عبد Deri Abed, the در عبد Deri Afsheineh, the

ال كوهك Deri Kouhek, the در روسين Deri Rousein, the در دوود Deri Diwoud, and the در ديوود Deri Foujend.

The author of this work says, "I saw a gate at Samarcand, "of which the front was covered with iron; and there was "written on it, in the Hamiri language; that "Senaa is distant from Samarcand a thousand farsang; and the people preserved the explanation of this writing, in hereditary tradition. After that I had been at Samarcand, a tumult or insurrection happended; and this gate was burnt, and the inscription mislaid or destroyed. Afterwards, Abu Mozaffer Mohammed ben "Nasser ben Ahmed ben Ased, caused the gate to be again "constructed of iron, but the writing was lost.\*"

The houses of Samarcand are made of clay and wood: the inhabitants are remarkable for their beauty: they are gentle and polite in their manner, and of amiable dispostions. From Samarcand to the mountain (عوف) is one merhileh: and there is close to the city a small eminence which they accordingly call southek (a diminutive of southek (a diminutive of southek) the little mountain: that mountain is about half a mile in length; it produces clay, and marble, and stones of various kinds; and I have heard that in it were also mines of gold and silver, but they are not worked.

<sup>\*</sup> The reader will find the original Persian of this passage in the Appendix, No. I. See also the Preface and Appendix, No. III.

The water of Samarcand is all from the river which comes from the mountains above بغانيان Cheghanian. There is a reservoir for that water, which they call برغر Bergher; from this that water flows till it comes to a place called Biheket, and thence to warghes, where there is a bridge; from that the rivers of Samarcand are divided to the east and west. Those on the eastern side proceed from near Warghes, at the place called برمنه , because the mountains there are fewer, and the cultivated fields more numerous: from this the river flows; and the river which with the villages, it affords water.

The river بارست Barmis rises in the vicinity of that river, in the southern territory, and waters many villages there. The Bous and Barmis are the largest of all those rivers; they both are navigable for boats, and many streams branch off from them, which water many villages and meadows. From the territory of Warghis to the village called خرف Zarghem, ten farsang in length, and from four to one farsang in breadth; from the district of سفو Barghis, and معرائي فرائي Manferenje, and Zarghem, and خرف Bikheru, above Zarghem, and the river which flow from the desert of Gherban معرائي غربان Sawat, and the river

<sup>\*</sup> I have given this word as it appears in my MS. In that of Eton a blank space is left for the name.

<sup>+</sup> Istakhar of Pars, is generally written فعطني but sometimes like this

and waters many places, and proceeds to the village of weddan, and to the borders of the district of Istakhar: the river, in all, runs about two merhileh.

The rivers Sawat and Mourmajez run towards the city, and water near seven farsang of territory, till they come to Samarcand; from the mouth or entrance of this valley, or water-course, to Samarcand, is a distance of twenty farsang. After passing Samarcand about two merhileh, a river branches off called Rudeki, which waters one of the most fertile and populous tracts of land in all Soghd: other streams branch off from this channel, until it approaches the territory of Bokhara, a journey of near six days, watering so many gardens and orchards, that if any person were to look from a hill along the valley of Soghd, he could not behold any thing but trees and green herbage, with here and there a villa and an old castle.

In the district of Barghis are many gardens and dykes. From this valley (or channel) come the rivers above mentioned, and pass under the bridge of Kouhek بول كوهك, at the Samarcand gate بول كوهك. The waters of this valley are augmented in summer by the snow from the mountains of غرجستان Ghurgestan and the vicinity of Samarcand.

In the territory of Elongh there is a certain place called

ربوك Reboud, in which dwelt اخشيد Aksheid, king of Samarcand; and his villa or palace yet remains.

The village of is zerghem is adjoining to that of Famurgh. Famurgh is the most populous and fertile of all the villages of Samarcand.

שלפוט Sarouan is a mountain on the south of Samarcand: it enjoys a pure air, and the inhabitants of it are healthier and handsomer than those of the other territories. The extent of this hill, and the villages on it, is about ten farsang. At Sarouan is a place which the Christians have built for religious worship, and which is richly endowed\*. (This place is called زروکرد Zarukird.)

The district of ermer is without water, but is well inhabited, and produces much cattle; the air is good, and the inhabitants are wealthy. The length of this district is two merhileh; and every village in it is above two farsang in extent. The pasture lands are better here than those of Maweralnahr.

Those are the territories of Samarcand, on the right hand of this valley. These on the left hand are, اولاد Aulad, and اولاد Barkeit, near سنروسته Setrushtah; the village of

قورغك Kourghed, on the borders of Setrushtah, adjoining to Bar-keit.

The village of end well inhabited, on the borders of Samarcand. From the borders of Gherban to those of Samarcand is about one merhileh.

Weddan is a populous and fertile district, with hills and plains. The towns of Weddan and of Kish are situated near each other: these two places have belonged to tribes of Arabians, called سباعیان Sebaaians. This people had dwellings at Samarcand. سباعیان Merzeban ben Kashfi was a man of this district, whom all the illustrious and chief persons invited to the sovereignty of Irak.

There are six villages of Samarcand on the right side of the valley of Soghd, and six on the left. In former times the village of Laian was annexed to the territories of Samarcand, but afterwards became a district of Setrushtah. Pecuniary affairs are transacted in Samarcand by means of gold, and of direms of Ismael, broken, کنی شکسته; and there is another coin, called کنی شکسته Mohammedi, which is not current in any other place besides the territories of Samarcand. This country abounds in gardens, and orchards, and corn fields, and pleasant prospects; and the Soghd is a delightful and fertile region. کیسانه Keisaneh is the eye of all the towns of Soghd; it is inhabited by rich and powerful people.

### ن کو شہر کش

#### Account of the City of Kish.

لانة Kish is a city with a kohendiz and ramparts, and two suburbs, one of which (the interior) and the kohendiz are ruined; the mosque also, which was here, is in ruins; the bazar is on the ramparts, and the extent of this city is three farsang by three farsang. The climate here is warm: the buildings are of wood and clay. Here are four gates; one, the در اهنيري Der Ahenin, or Iron Gate; another, the دروازه عبيد الله Derwazeh Abeid Allah; the third, the טر قصابان Deri Kesaban; the fourth, the ی شارستان Deri Sharestan. The inner town has two gates; one called the در شارستان دروني Deri Sharestan Deruni; and the other the در تركستان Deri Turkestan. Turkestan is the name of a certain village. Near this gate are two rivers; the Rudi Kesaban, which comes from the town of Siam. The two rivers pass by the gates of the city; and there are other streams in the vicinity; such as the Chaje Rud, on the Samarcand road, at the distance of one farsang from the city; and the river خبك رود Khebek Rud, on the Balkh road, also at one farsang distance from the city; and another, called the river  $i_{r} = Jeran$ , on the Balkh road, at a distance of eight farsang from the city. These streams fall into

the valley of نخشب Naksheb, and water all the palaces of this city; and the gardens and villas of this place extend near four days journey. From this city of کش Kish much fruit and wood is produced: there are many villages belonging to Kish; such as produced: there are many villages belonging to Kish; such as Werd, and بالاندرين Belanderin, and ورك Rasiman, and اروك Kenk, and اروك Kenk, and اروك Senk Kerdeh Deroubein, and سنك كرده دروبين Senk Kerdeh Beroubein. Those are the territories of Kish.

# تَكُو شهر نخشب

#### Account of the City of Naksheb.

The city of Naksheb has a ruined kohendiz. The ramparts have four gates; one, the على المعتدى Derwazeh Bokhari; another, the مروزه من Derwazeh Samarcand; the third, the من Derwazeh Kish; and the fourth, the Deri Ghaznin مرغزنين. Naksheb is situated on the high road to Fareb, and to Balkh: it stands on a level ground; from the city to the hills is a journey of two days, in the direction of Kish; from Naksheb to the river Jihoon the intermediate space is all desert. In the middle of the city is a considerable river, which comes from the collection of streams at Kish, and waters the territories of Naksheb. The palace of the chief governor is

situated near this stream, at the place called with Seri Poul, near which, also, is the prison. The mosque is near the Deri Ghaznein, or Ghaznein gate; and an oratory near the Derwazeh Bokhari, or the Bokhari gate: the bazars are on the ramparts, between the governor's palace and the mosque.

Naksheb possesses many territories: two very considerable are berdeh and keshteh; and there are some villages as large as cities: but in Naksheb and all its territories there is not any river besides that above mentioned; and even that river, in a very hot summer, becomes dry, and they use well-water for their gardens. Naksheb is abudantly supplied with provisions.

## ذكر ستروشته

#### Description of Setroushteh.

Soghd; there is not any city or village in this country that bears the name of Setroushteh. It is a mountainous region, bounded on the east by part of Ferghanah; on the west, by the borders of Samarcand; on the north, by جانبان Chaje; on the south, it lies near Kish and جانبان Cheghanian, and الشكر Sheman, and الشكر Dileshkird, and الشكر Rast. The chief town of Setroushteh is called, in the language of that country,

Boumheket; and the districts of it are, اران Aran, سامکت ساباط ,Waakes وعكث ,Gherk غرق Koukib كوكب ,Sameket Boumheket, بوصحكت Debzek, امين Boumheket, and حتانه Herkanah. Boumheket is the residence of the governors; it contains ten thousand inhabitants: all the buildings of this town are made of clay and wood. The inner town has two gates; one called the دروازه بالامين Derwazeh Balamein; and the other, دروازه شارستان Derwazeh Sharestan. is a mosque in this inner town, and a kohendiz: there is also a considerable river, which turns mills; its borders are planted with trees: there are also bazars; and the extent of this town is one farsang. The water of the ditch runs among the villas, and gardens, and meadows, and corn-fields. The citadel has four gates; one, ابن سبندر Ramin ; another, the Derwazeh رامین Ebn Samender; another, the Derwazeh ابن حكت Ebn Heket; and the fourth, the Derwazeh Jehilban. This town has six streams or rivers; the ساريبي Sarin, which runs into the suburbs, the برجين Berjin, the رسهاجين Resmajin, the Iskenkejr, the رولجي Rouleji, and the Seheker: all these six streams proceed from one fountain, and turn ten mills. From this fountain to the town is not so much as half a farsang.

امين Ramin is about the same size as Setrushteh, situated on the Ferghaneh road, in the direction of Soghd: the people here call this place, in their language, سليسان بايس Selisedeh Belis.

This town has walls. The caravans on the high road from Ferghaneh to Soghd pass through it. There are many running streams and gardens, and much tilled land; and the back of this town extends to the hills of Setroushteh, and the front is towards the desert of the country of  $\dot{j} = Ghuz$ .

The town of دبزک Debzek is built on level ground; it is the chief town of a district: at two farsang distance from it there is a Rebat, which they call the رباط خدیش Rebat Khedish: it was built by افشین Afshin, and is the best Rebat; the people of Samarcand have not one better. In the midst of the Rebat there is a spring of water, over which a dome has been erected.

Deirek (or Debzek) is a pleasant and well-supplied town, with running water, gardens, and orchards. All the towns of this region, which we have spoken of, are nearly equal to and resemble one another, but سينده Semendeh, which has running water, but has not any gardens, the cold being excessive. It is, however, a large town, and in summer has pleasant meadows.

and Chaje. If you wish to go the road of Ferghaneh. Sebat are on the road of Ferghaneh. Thojend, by the way of کوکت Kouket, (or Koukib) you must go to Ferghaneh, nine farsang from Samarcand.

In all Setroushteh there is not any river considerable enough to

admit of the plying of boats; but there are running streams, and fountains, and meadows, and groves. The villages of the mountainous part of Setroushteh are these: فرغور Beshagher, فرغور بسنك Lesken, السكن Mesek, سنك Lesken بالعام Besenk. These are situated on steep hills: and the cold part of the country, also, has many strong fortresses. Here also are mines of gold, and silver, and copperas, and sal ammoniac. The mines of sal ammoniac (نوشادر Nushader) are in the mountains, where there is a certain cavern, from which a vapour issues, appearing by day like 'smoke, and by night like fire. Over the spot whence the vapour issues, they have erected a house, the doors and windows of which are kept so closely shut and plastered over with clay that none of the vapour can escape. On the upper part of this house the copperas rests. When the doors are to be opened, a swiftly-running man is chosen, who, having his body covered over with clay, opens the door; takes as much as he can of the copperas, and runs off; if he should delay, he would be burnt. This vapour comes forth in different places, from time to time; when it ceases to issue from one place, they dig in another until it appears, and then they erect that kind of house over it: if they did not erect this house, the vapour would burn, or evaporate away.

In the territory of سینده Semendeh they make excellent iron.

Iron is also manufactured at نوغاته Ferghaneh. At Semendeh

there are market-days established, when people come from a great distance; these days occur once every month.

ایلات Neshamein and ایلات Ailak are two districts, the extent of both which is two days journey by three. In all Soghd and Maweralnahr there is not any country equal to this in populousness and in buildings: one of its borders is the valley or watercourse of جاے Chaje, which falls into the lake of Khuarezm کار اهی ; it is bounded also by the کار اهی خوارزم it is bounded also by the منافع خوارزم Sinkhab; another of its boundaries extends to the mountains, adjoining the territories of نشاهیای Neshamein; and another extends to Benagur of the Christians بناکر ترسایای (Benagur Tersaian.) All the land is flat.

Chaje is the most considerable of the frontiers of Turkestan: it has many fine buildings. Every palace in it has running water, and delightful verdure. All the buildings are of clay. The capital of that district is called من Seket; and the other towns are, منكوان Divemaket, حينك Hedinket, كنكوان Saket, ماكت Nehaket, ماكت Nehaket, معودان Saket, معودان Melanket, الودكت Saoudad, الودكت Melanket, الودكت Arsel, غزل Alaudket, عيدال Alaudket, عيدال Jenuder, عيدالك Merdil, الودكت Kerneh, عيدالك Adedalek, عيدالك Bouheket, لعبك Laabek, بوكس Bouheket, المودكة Laabek, بوكس

Hanerket, حفرکت Jegherket, مرنکت Merinket, کدال Kedal, and کالل Kalek: all these are towns of Chaje.

The towns of ایلات Ailak are these: بونکت Bounket, the chief town; سکاکت Sekaket ازنکت Azenket, ایلات Azenket ارزنکت Keheshm, ایلات Besket, بسکت Keheshm, خاص Weheket, کمت Khas, خاص Herkat.

Bounket, the capital, has a kohendiz without the city; but the walls of the town and of the kohendiz are the same. There is a citadel with a wall, and another fortification outside that, with gardens and palaces. The kohendiz has two gates, one of which is towards the town. The town has a wall, and three gates, one of which is called the order to be a berwazeh abou al abas; the second is the order to be a berwazeh Kish; and the third is the order to be a berwazeh abou al abas.

The citadel has ten gates on the inside; one, the Derwazeh جدين Hamdein: the second, the Derwazeh جدين Ahenin; the third, the Derwazeh مير Mir; the fourth, اهنين Deri Ferkhan; the fifth, Deri مير Kedeh; the sixth, Deri كوافح Kouafah; the seventh, Derwazeh كوي سهل Ashedbehak; the ninth, Deri خاقان Ashedbehak; the ninth, Deri اشد حاقان Der Koushek Dehkan.

On the outer side, the citadel has seven gates; one, the Derwazeh دغگت Deghket; the second, Derwazeh خاکت Khakhet; the third, Deri يكند Beikend Behak; the fourth, Der اهنين Ahenin; the fifth, Deri کرنجان Kerenjan; the sixth, Derwazeh شكر Sheker; and the seventh, Derwazeh شكر Seg-The governor's palace and the prison are in the kohendiz; and the chief mosque is on the walls of the kohendiz. In the inner town is a small bazar; but there are great bazars in the citadel. The length of this city is one farsang. The inner town and the citadel are watered by a running stream. extensive and fine gardens; and there is a great wall, reaching from the hill called will Sailaa, to the brink of the channel or water-course of Chaje. This wall was erected, to separate the country from Turkestan, and prevent incursions. It was erected by order of Abdullah ben Hamid. From this inclosure, to the ditch or fosse, is a distance of one farsang. Here is another river, called the رود ترکستان Rudi Turkestan, which partly comes from imit Neskan, and partly from the country of Chekrel: it reaches the town of Behaket.

There is in Ailak a river called by the same name (Ailak): this also rises in Turkestan; and runs, for the greater part, into the river of Chaje. Boumeket is the chief town of Chaje. Chaje and Ailak border one upon the other. The buildings, and gardens, and orchards of Ailak, are continued to the valley or water-course of Chaje, without any inter-

val. In the mountains of Ailak there are mines of gold and of silver: these mountains are on the borders of Ferghaneh.

Deinket is the largest of all the towns in Ailak. In all Maweralnahr there is not any mint, except at Samarcand and at Deinket.

שליבוי Senjat is a town, with a kohendiz and citadel; the former now in ruins. The town is in a flourishing state; the inner part of which extends for near a farsang. Near the citadel are gardens and running streams; from the town to the foot of the mountain is three farsang. The town has four gates: the Deri Bouchek, the בע שליבוע Deri Bouchek, the בע שליבוע Deri Bokhara. There is a bazar both in the town and in the citadel. The mosque, and the governor's palace, and the prison, are situated in the inner town.

The towns in the territories of Senjat are, بدكت Bedheket, and على Sameket, اطلح Teraz, اطلع Beily, اطلع Beily, خرر Beily, خرر Kezr, and غرسيران Ghersiran; but Sameket is the chief town of the Koureh of Kunjideh غرسيان. Kezr is the chief town of غراب Farab. ميان Mian is a town to which the people of غز Ghuz come for the purposes of traffick; and as there are not any hostilities carried on at Mian, the town flourishes, and abounds in all the necessaries of life.

is the name of a district, the extent of which is near one day's journey; all the places in it are very strong: it is a hilly country, and contains much land sown with grain. In the eastern part there is a valley with a water-course, which is supplied by the river of Chaje, and runs towards بيكند Beikend to the west.

Chaje is a city flourishing and populous, and the inhabitants are Mussulmans of غرض Ghuz, and of خاري Khilje, all of the غازي Ghazi sect. Between Farab, and Kenjideh, and Chaje, there are many fields sown with grain: the people live in tents, and are all Mussulmans; but they are not powerful.

Teraz is on the extreme border, between the land of the Turks and Mussulmans; and all about there are strong castles, called in general after Teraz. The region of Islam extends as far as this spot.

In the territories of lice Azerkend there is a city, with a kohendiz, and a mosque, and ramparts, on which is situated the governor's house; and the prison is in the kohendiz: this is a pleasant town, affording good fruits, and inhabited by a courteous and handsome race. Corn is brought to this place from Ferghaneh, and Setroushteh, and other countries, in boats, by the river of Chaje, which is a considerable stream.

The عبود Amud rises in Turkestan, in the borders of Azer-kend; also the river خرساب Khersab, and the river اویس Aweis, and the river حدعلي Hedali, and other streams.

The people of  $\pm Ghuz$  are for the greater number Mussulmans. Ghuz is the capital, where the kings of this country reside during the summer. The kingdom of Ghuz extends in a straight line ten merhileh from Khuarezm to this place; and from this to Barab, twenty merhileh.

which contains many towns and villages: the capital is called which contains many towns and villages: the capital is called Akhsiket: it is situated on a level ground, on a river; and has a kohendiz, and suburbs, and a castle. The governor's palace and the prison are in the kohendiz, and the mosque is in the town: There is an oratory on the banks of the river Chaje. The extent of this city is near three farsang. The castle is walled; and the inner town has five gates: the citadel has runing water: and there are gardens and groves at each of the gates; and there are rivers at the distance of about two farsang.

Keba is one of the pleasantest places in this country; it has suburbs, and a kohendiz, and a citadel: the kohendiz is fallen to decay; but the mosque is there. The bazars, and the governor's palace, and the prison, are in the citadel. The citadel is

walled round; and has gardens, and orchards, and running water.

اوش Awesh is about the size of Keba, with suburbs and a kohendiz, in which are the governor's palace and the prison: it has also a citadel, with walls which are connected with the mountain. On this mountain are stationed the sentinels who watch the motions of the Turkestan army. Awesh has three gates: the معنده Derwazeh Kouh, or the mountain-gate; the معنده Derwazeh Ab, or the water-gate; and the معنده Derwazeh Moghkedeh, or the gate of the temple of the magians.

in the province of Ferghaneh: it is next to the enemy, and is twice or thrice as large as Awesh; it has a kohendiz and suburbs, with groves, and gardens, and running streams. In all Maweralnahr there is not any village more considerable than that of Ferghaneh; it extends one farsang in length, and in breadth; it is well inhabited; the people are good husbandmen, and possess much cattle. The territories of Ferghaneh are, Bestay Zeirin توان Areh, اورست Areh, اورست Awrest. The first of these territories is Bestay Zeirin, as one comes on the road from وانكت Khojend. The towns of this district are, وانكت Besoukh, حيات Besoukh, وانكت Jouakend, وانكت Resban;

and the towns of Bestay Zeirin are, مرغنبان Merghenban, اندوكان Rendwames, اسبقان Debel اسبقان Asbekan اندوكان Andukan. This territory consists of both hilly and level ground, سوخ Kaimakhes, سوخ Mamkakhes ماهكا خس Soukh. There is a certain city called مدوانه Medouaneh. اوركند Awerkend is also the name of a city, and there is not any other city in the territory. امره المعالمة ال

Merouan is the name of a city, all around which are many villages. اوراست Selikend, سلاب Selab, are towns which belonged to Turkestan, but have lately fallen into the power of the Mussulmans.

In the territories of Ferghaneh there are mines of gold and silver, and the district of Bestay Zeirin affords springs of bitumen or pitch; and they say that in the mountains of opin Ashehreh there are fountains of naphta, and mines of copper, and of turquoise stone, of lead, and of iron: all these are in the borders of Ferghaneh.

In the mountains here they burn a kind of coal, and, having moistened the ashes with water, use it as soap in washing their clothes. In these mountains, also, is a certain stone, part of which is red, and part green, and part white. From Turkestan to Awerkend there are mines of sal ammoniac, as in the mountains we have before described.

# راه از جيحون تا فرغانه

Road from the River Jihoon to Ferghaneh.

FROM بیکند Kerin to بیکند Beikend, one merhileh; and From that to طواویس Towaweis; from Towaweis to Kermeniah ; and from Kermeniah to ديوسي Divesy, to Azinjer; from that to Cycles Zerian, and from that to Samarcand; from Samarcand to ابارکت Abarket, and from that to Rebat Soghd; in all ten merhileh. From the Rebat of رامین Mezrgheh, one merhileh; from that to رامین Ramin, one merhileh; from that to will Sebat, one merhileh; from Awerkend to wis Saweket, one merhileh; from that to Khojend, one merhileh; from lewsh to Awerkend, one merhileh. If one wishes to go from Khojend to خسكيت Kheskeit, he must proceed from کند Kend to خواقند Khuakend, one merhileh; and from Khuakend to Kheskeit, one long \* mer-From قرين Kerin, which is the first place of Maweralnahr, to Awerkend, on the extremity of the borders, is a journey of twenty-three merhileh.

### مسافاتهاي راه چاج

Distances of Stages on the Road of Chaje.

FROM Chaje to the extreme boundary of the land of Islam: from באנוט Abarket to באנוט Ketran, the road of Chaje and of Ferghaneh is the same, as far as the رباط احبك Rebat Ahmed; there it turns off on the right hand: if one wishes to go to Ketran it is one merhileh; and if one wishes to go to جرمايه Jermaiah, it is likewise one merhileh; from that to المريك Deiruk, from meiruk to شف حسين Shuk Hosein; from that to شف کنند Shuk Kenend; from that to فيك Feik; from that to اشوركت Ashourket; from that to Weiket; from that to the Rebat Abou al Abbass رباطابو العباس, which is called ايغرن Aikeren; from that to the village of عبد Abdikerd; from that to سنجان Senjan; from that to تاجكت Tajeket; and from Tajeket to طراز Teraz, two days journey; during which there is not any inhabited place. If one wishes to go the road of نناكت Eenaket, he must proceed from ابراکت Abraket to Zamin; from that to صاوس Selket; from that to سور Sour; from the banks of the Jihoon to Teraz, is a distance of twenty-two merhileh; from that to Mesalkal, one ضمالكال Ferajun, one merhileh; from فراجون merhileh; from مابربوعر Maberbouaar, one merhileh; to Nejeb, one merhileh; to نسوخ Nesoukh, one merhileh; to کیرکن Deirken, one merhileh; to کیرکن Rebat Azik, one merhileh; to براط ازیک Nakhsheb, one merhileh; from Bokhara to Balkh, thirteen merhileh.

# راه از سمرقند تا بلخ

#### Road from Samarcand to Balkh.

It is a journey of two days from Samarcand to كند Kash; from Kash to كند Kendil, is three merhileh: as far as this stage, the road of Bokhara and of Balkh is the same. Road from Bokhara to Samarcand: From Bokhara one merhileh to فرجنه Ferjeneh; from that, for eight menzils, or stages, the road is a desert and uninhabited; but there are some pasture-lands and water. When one wishes to depart from the river Jihoon, from water. When one wishes to depart from the river Jihoon, from lace مردومين Amoui to مند المالي Veireh, is one merhileh; from Veireh to مردومين Merdumin; from Merdumin to مدومين Asas; from Asas to مناند Moghaneh; from that to مناند المالي Derghan; from that to مناند المالي Sedoun; from that to مناند المالي Sedoun; from that to مناند المالي خوارز المالي Khuarezm: the whole, by the inhabited road, twelve merhileh.

# مسافات شهرهاي معروف ماورالنهر

Distances and Routes of the principal Cities of Maweralnahr.

TROM Samarcand the road to Setroushteh is the same as that to Ferghaneh, which we have described; wherein, as soon as one comes to المين Zamin, he ceases to be in the territories of Setroushteh. We commence the stages of Maweralnahr with ختلان Khotlan; from منت Menek to the bridge (پولي), which we have before described, is six merhileh; to which we have before described, is six merhileh; to Wekshab, two merhileh; from Wekshab to المولي Hallarud, two merhileh; and from that to المولي Hallarud, two merhileh; from ملك Kend Gah to المولي Melenk, two days journey; and from Melenk to المولي المو

### مسافات ترمد و چغانیان

Distances and Stages of Termed and Cheghanian.

Hermigan, one merhileh; from that to كار زنكي Dar Zingi, one merhileh; from Dar Zingi to Cheghanian, two merhileh; from Cheghanian to كاله المعالى ال

These are the roads and distances between Cheghanian and Kouhestan: from Cheghanian to کوهستان Khetl, from

<sup>\*</sup> In the Eton MS. it appears to be (for it is negligently written) Lourast.

Rhuarezm to خيوه Kheiweh; and secondly, to وكان Werkan; and thirdly, to خيان خاس Korkanje; from Hezarasp to Kirdan Khas للامن , is three farsang; and from Kirdan Khas to عيره Heireh, five farsang; from Heireh to عيره Saferoun, five farsang: and from Saferoun to the city (شهر), three farsang; from Khuarezm to عيره Derkhas, two merhileh; from Derkhas to المنابع Berankein, two days journey. The city and the village of Berankein are near each other: from the city to the river Jihoon is a distance of four farsang; from wurdangan to the Jihoon is two farsang.

### مسافات شهرهاي بخارا

Distances and Routes of the Towns of Bokhara.

Boumheket, which is the chief place of Bokhara, to بیکند Beikend, one merhileh; from Boumheket to بیکند Hejareh, three farsang; from the city (شبر) to مغکان to مغکان Zebediah is situated within four farsang of the city; ماه معنان Towaweis at four farsang also. مدیات Medmameheket is situated in the direction of معنان Soghd, at one farsang distance; and وعایکت Waaiket is near Medmameheket.

# مسافات شهرهاي سغد و سهرقند

Distances and Stages of the Towns of Soghd and Samarcand.

TROM Samarcand to الماركة Amarket, four farsang; from that to الماركة Derghes, four farsang; from that to المادة Beiheket, five farsang; from the city of Samarcand to Beiheket, nine farsang; from Samarcand to المادة Weddan, two farsang; from that to المادة Keboud Meheket, two farsang; from Samarcand to المادة الماد

Distances between نسف Nash and نسف Nesef:—From Kash to Cheghanian, six merhileh; from Kash to Cheghanian, six merhileh; from Kash to Sunekh †, two merhileh; from Naksheb to شنه Kishteh, four farsang; and from Naksheb to برده Berdeh, six farsang: these are the distances of the territories. The distances of the cities of ستروشته Asteroushteh: from حقائه

<sup>\*</sup> I have used the Eton MS. in my translation from this place to the end, my copy wanting the last page.

<sup>†</sup> مودخ Doubtfully written.

المين Derket\*, five farsang; and from Herkaneh to المين Zamin, nine farsang: from Zamin to عنف Sabat, three farsang; and from بيكت Bouheket† to Ferghaneh, two farsang; from بيكت Beiket‡, which is on the borders of Ferghaneh, and from عنف Setroushteh to that place, seven farsang; from Setroushteh to that place, seven farsang; on the road of خانف Khojend, and from Waaketh to خانف Arek, two farsang; and from Arek to Khojend, six farsang.

<sup>\*</sup> Or درک Derk.

<sup>†</sup> I have supplied the points in this name, as they are omitted in the Eton MS.

<sup>‡</sup> Doubtfully written.

<sup>§</sup> I suspect an omission of some points in this word, and perhaps it should be چاچ Chaje.

Doubtfully written.

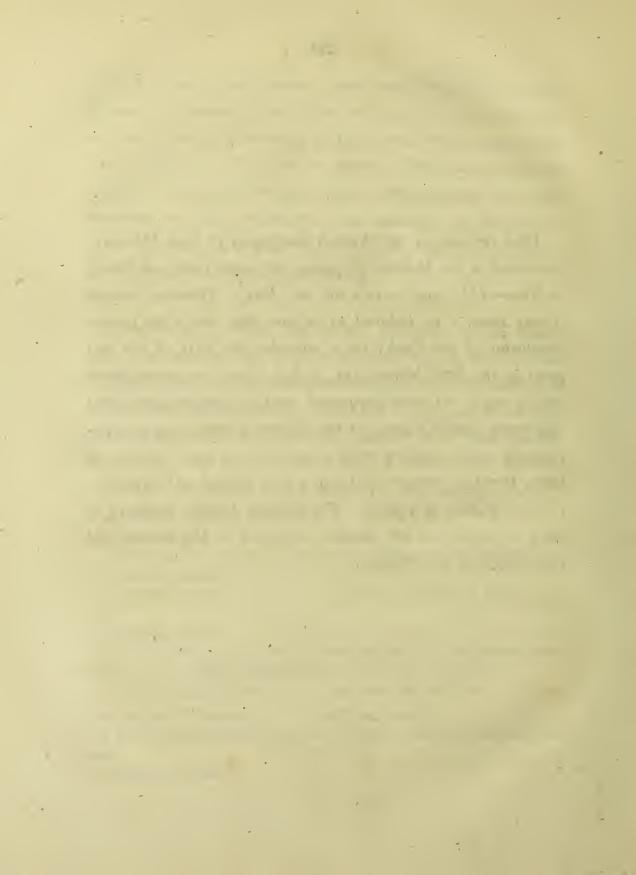
<sup>¶</sup> I have supplied the points of B and N in this word. It is so doubtfully written in the Eton MS. as to appear like مدكت Meket; perhaps it should be بناكت Benaket.

<sup>††</sup> The name following Dehekan is so written in the Eton MS. as to be capable of various readings; I therefore give it as in the MS.

<sup>‡‡</sup> I have here supplied, by conjecture, all the points, except those of the first and last letter.

<sup>§§</sup> Doubtfully written.

Thus terminates the Oriental Geography of Ebn Haukal, according to the Manuscript preserved in the College Library at Eton—(My copy wants the last leaf.) However abrupt it may seem, I am induced to believe that this is the proper conclusion of the Work; for a considerable part of the last page in the Eton Manuscript is left blank—a circumstance which could not have happened, had it been intended that any more should follow, as the Eastern Penmen are so scrupulously exact in filling every page with an equal number of lines, that they frequently begin a new Section or Chapter at the very bottom of a page. The Author, besides, appears to have accomplished his design, intimated in the second and third pages of this Volume.



# APPENDIX.

#### No. I.

THE ORIGINAL PERSIAN OF VARIOUS PASSAGES
REFERRED TO AND TRANSLATED IN THE PRECEDING PAGES.

Passage translated in Pages 70 and 71.

بابل دهی کوچک است لیکن قدیبتر بنا عراق است و این اقلیم را ببابل بازخوانند پادشاهان کنعان انجا مقام کرده اند و آثار بناهای عظیم مانده است کهان برم که بروزکار جای بزرک بوده است کویند که ضحاک پیوراسپ بابل بناکرده است و ابراهیم علیه السلام را آنجا باتش انداختند و کودی دوی هست از ایشان و جایگاه آن یکی را کودی طریق خوانند و یکی را کود دربار دربن جایگاه هنوز کرد خاکستر هست کویند که آتش نهرود بوده است که ابراهیم علیه السلام بآن انداخته است و مداین از شرقی دجله است از بغداد تا آنجا یک مرحله دارند و کویند که ذو القرنین آنجا فرمان یافت و یک مرحله دارند و کویند که ذو القرنین آنجا فرمان یافت و

کهان برم که این خبر درست نیست زیراکه آورا زهر دادند در آنوقت که از چین باز کشت و تابوت اورا باسکندریه پیش مادرش بردند و کویند که در مداین بر دجله پولي بوده است و ما آنرا اثر ندیدیم عگبرا و بردان و نعهانیه و دیرالعاقول و دجیل و جرجرایا و نم الصلح و نهر سایس و دیکر جاها که بر کنار دجله یاد کردیم بیکدیکر نزدیک اند و در بزرکي و کوچکي مناسب

### Passage translated in Pages 82 and 83. \*

پنج جایگاه است در پارس که انرا بزم خوانند و مراد از آن قبیله باشد یکی از همه بزر کتر است زم حیلوثه است زم زمیجار خوانند و دیکر زم احمد بن اللیث زم \* \* \* خوانند سه دیکر زم احمد بن صالح چهارم زم شهریار زم بادنجان خوانند پنجم زم احمد بن الحسین زم کارما خوانند و آن زم اردشیر است

# ذكر جومهاي كردان

وجومهای کردان پیش از آنست که در شهار آید و گویند

\* In the Eton MS. this passage begins with the following words in red ink:

مناه على الله على الله and then continues (in black ink) بنج است چند جايڭاه

But the Zemoums of Fars are five: these are some places," &c. &c.

که در پارس پانصد هزار خانه پیش باشد که زمستان و تابستان بچراکاهها باشند و کس ازیشان که دویست مرد پیوسته دارد از جوبان و مزدور و شاکرد و غلام و آنجه بدین مانند و عدد ایشان نتوان ساخت

### Passage translated in Pages 92 and 93.

ویک قبیله باشند که دو هزار سوار بیرون آید و هیچ قبیله کم از صد سوار نبود تابستان و زمستان بر جراخورها کردند و اندک مایه مردم از ایشان بحدود صرور وجرور مقام دارند و از آنجا نروند و الت و عدت و ستور و لشکر ایشان چنانست که با پادشاهان باز تواند کوشیدن و کویند \* که اصل ایشان از عرب است ایشانوا کوسفند و مادیان باشد و اشتر کم دارند و شنودم که این مردم صد قبیله زیادت باشند و مارا سی و اند قبیله پش معلوم نبود

<sup>\*</sup> کویند Literally, "they say:" I have translated this word according to its general sense, "it is said," dicitur, fertur, &c in which it is used throughout the MS.; because the author does not mean that "the men (themselves) said that their (own) origin, &c."—he would, to express this, have used, after ما المناوعة والمناوعة والمناوعة

## Passage translated in Page 96.

و در کبرکي چنانست که هر زني که بوتت ابستني يا بوتت حيض زنا کند پاک نشود تا انکاه که در آتشکده آيد پيش هربد برهنه شود و بکهيز کاو خويشتن بشويد

### Passage translated in Page 116.

و کتابهای کبرگان و آتشکدهها و اداب کبرگی هنوز در میان پارسیان است و بهیچ ولایت اسلام چندان کبر نباشند که در ولایت پارس که دار الهلک ایشان بوده است

### Passage translated in Page 129.

بناحیت اصطخر بناهای عظیم هست از سنک صورتها کرده و بر انجا بنشته و نکاشته ثریند که مسجد سلیهان علیه السلام بوده است و دیوان ساخته اند و مانند آن در شام و بعلبک و مصر هست

وبناحیت اصطخر سیبی باشد نیهی شیرین و نیهی ترش مرداس بن عمرو این سخن با حسن رجا کفت انکار کرد بغرستاد تا بیاوردند و بوی نهود

## Passage translated in Page 141.

وبلوج در بیابان کوه قفص باشند و قفص بیارسی کوج باشد و این دو قوم را کوج و بلوج خوانند و بلوج مردمان صحرا نشین باشند راه نزنند و کسرا رنجه ندارند

### Passage translated in Page 254.

و مصنف کتاب کوید من دروازه دیدم در سهرقند روی باهن پوشیده اند و زبان حهیری بران بنشته اند که از صنعا بسهرقند هزار فرسنک است و مردمان علم این کتاب میراث داشتند پس که درین وقت من بسهرقند رسیدم فتنه افتاد آن دروازه را بسوختند و این کتاب ضایع شد پس از آن ابو مظغر سحهد بن نصر بن احهد بن اسد آن دروازه ههچنان اهنین بغرمود ساختن لیگن کتاب ضایع شد

#### No. II.

The Reader will find, among the passages in the preceding article of this Appendix, a short account of the Boloujes, mentioned in pages 140 and 141 of the work. It is necessary here to point out an incongruity between Ebn Haukal's description of this people, and that of other writers. This, however, may be reconciled, if we suppose (what indeed occurs in every page of the original MS.) an error in the writing. For they do not infest the roads), we must read "they do infest the roads," and alter the remainder of the sentence accordingly. I was induced to adopt this reading, from the concurrent testimonies of various Eastern Authors, who all bear witness against the character of the Bolouches.

It will be sufficient to quote two dictionaries; first, the Ferhung Borhan Kattea برهان قاطع, article بلوچ which thus ascertains the true pronunciation of the name:

" Bolouche-with the vowel accent damma on the first and

" second; the third quiescent, with the Persian letter chim, " (i. e. with three diacritical points.) A race of people who in" habit the desert." (Barbarous, or uncivilized) of very little understanding—fierce, &c.

Under another article, the same excellent Dictionary furnishes more ample information on the subject of this people:

کوچ و بلوچ—نام طایغه باشد از صحرا نشینان که در کوههای اطراف کرمان توطن دارند و کویند اینها از عربان حجازند و حرفت ایشان جنگ و خونریزی و دزدی و راهزنی باشد اکراحیانا پیکانه نیابند یکدیکررا بکشند و مال یکدیکررا تاراج کنند و همچنین برادران و خویشان و ترابتان و دوستان باهم جنگ کنند و این فعل را بسیار خوب دانند

"Kouche and Bolouche—the names of certain races of barbarous people who inhabit the mountains on the borders of

Kirman. It is said that they are descended from the Arabians

of Hejaz. Their employments are fighting and shedding of

blood; thieving, and robbing on the roads. If at any time it

happens that they cannot find strangers, they murder one

another, plundering and destroying each other's property.

Thus, even brothers, near relations, and friends, quarrel;

and they consider this as a pleasant occupation."

I shall extract a passage, on the same subject, from another very valuable work, the فرهنگ سروري Ferhung Sururi.

بلوچ - قوسي اند بغایت بیعقل از سردسان بیاباني که قافلهارا زنند و اکثر شجاع و تیرانداز باشند و ایشانرا کوچ بلوچ نیز کویند

" Bolouche—a people extremely stupid or void of understanding, who inhabit the deserts and plunder the caravans, and for
the greater part are warlike and good archers; they are also
styled Kouche Bolouche."

The خرهنک جهانکيري Ferhung Jehanguiri gives the same account and nearly in the same words as the Borhan Kattea above quoted.

If the origin of this extraordinary people were to become the subject of antiquarian investigation, the character of the ancient inhabitants of Hejaz (Arabia the Stony or Rocky) should be compared with that of their reputed descendants; and I believe that such a comparison would in some measure confirm this traditional origin. Of the barbarism which prevailed among the Scenites\* or

<sup>\*</sup> Strabo (Geograph. Lib. xvi.) describes the Scenite Arabs "as plunderers or robbers, and feeders of cattle."—Σκηνιταί Αραβες λησρικοι τινες κζ ποιμενικοί— who almost totally neglected the arts of agriculture, devoting their attention to the feeding of cattle of all kinds, but especially camels.—γεωργουντες μεν η ουδεν η μικρα, νομας δε εχονίες παντοδαπων θρεμματων, και μαλιςα καμηλων.

Nomades, or, as they are emphatically styled by Ebn'olathir \*, the people of the rock, it would be easy to collect a variety of anecdotes. But one quotation from an Arabian author will serve to prove, that if the ferocious Bolouches are descended from the Hejazians, they are not, by any means, a degenerate offspring.

On the subject of these Arabs we are informed, that من خواصهم الحرب وسغک الدما و صحبه الغتل و الحقد
"A disposition for war and shedding of blood, a love of slaughter and violence, and a spirit tenacious of anger and of hatred, were among their peculiar qualities and characteristicks †."

To their uncivilized state Sir William Jones alludes in the following passage:

"The manners of the Hejazi Arabs, which have continued, we know, from the time of Solomon to the present age, were by no means favourable to the cultivation of arts; and as to sciences, we have no reason to believe that they were acquainted with any, &c. ‡"

It remains to discover at what time any colony of this people

<sup>\*</sup> See Pococke's Specimen Historiæ Arabum, 4to, Oxf. 1650, p. 87.

<sup>†</sup> Pococke, Spec. Hist. Arab. 87.

<sup>‡</sup> Discourse on the Arabs. Asiatick Researches.

established themselves in the confines of Hindustan and Persia: that a commercial intercourse subsisted from the earliest ages between the inhabitants of Arabia and the Hindus, cannot well be doubted. The same learned author, Sir William Jones, declares, that the "ports of Yemen, (or Arabia Felix,) must have "been the emporia of considerable commerce between Egypt and "India, or part of Persia\*."

But it was not merely a few traders or merchants that settled in Hindustan; according to a writer † quoted by Pococke, whole bodies of Arabians having emigrated from their own country, invaded and occupied the territories of India, in an age of very remote antiquity ‡.

I have not leisure at present to trace the subject with more minute research; but I think it one that affords matter for interesting and curious investigation.

<sup>\*</sup> Discourse on the Arabs.

<sup>†</sup> احمد بن يوسف Ahmed the son of Joseph.

<sup>‡ &</sup>quot;Reliquos Arabiæ finibus egressos Indiæ regiones occupasse," &c. Pococke Spec. Hist. Arab. p. 40.

#### No. III.

THE following extract from the ancient Chronicle of Tabaris is referred to in the Preface, page x, and may serve to illustrate Ebn Haukal's account of the Hamyaritick inscription on the gate of Samarcand. See p. 254, and 287.

The transactions here recorded are said to have happened early in the sixth century, when Cobad, the Persian monarch, was slain, and his dominions invaded and plundered by the Arabs, under Samar, a nephew of the Tobba, or king of Yemen. The account of this invasion, and of Cobad's death, as related by Tabari, with a literal translation, will be found in the Oriental Collections, vol. iii. p. 156; where I have given it as a specimen of the most pure and ancient *Parsi*. The original Chronicle of Tabari was written in the Arabick language; and this Persian translation was made in the year of the Hegira 352, (A. D. 963), by a vizier of the Samanian princes\*, who inserted many curious traditions and observations of his own. See the Preface, p. xii.

<sup>\*</sup> D'Herbelot, Bibliot. Orient. Art. Tarikh and Thabari.

و سهرنیز از جیحون بکذشت و بسهرقنده شد و آن خصاری محکم داشت ملک بحصار اندر شد یکسال بر در حصار اندر بنشست هیچ چیز نتوانست کردن تا یک شب خود کرد حصار می کشت از دربانان حصار مردی را بکرفت و بلشکرگاه خود آورد و اورا ثغت ملک این شهر چه مردی است بدین زیرکی و هشیاری که از یکسال باز حیلت همی کنم نهی توانم این حصار کشادن آن مرد ثغت این ملک را هیچ دانایی نیست و شخت ابله کردنده است و اورا جز می خوردن و طرب کار نیست و شب و روز مست باشد ولیکن خوردن و طرب کار نیست و شب و روز مست باشد ولیکن

And Samar also passed from the river Jihoun (the Oxus) and went to Samarcand. This city had a castle very strongly fortified, in which the king resided: one whole year Samar continued before the gates of this castle, without being able to effect any thing against it. At length he himself went the rounds, and took prisoner a certain man, one of the porters of the castle, and brought him into the camp, and said to him: "What kind of "person is the king of this place, whose skill and ingenuity are "such, that, after trying every stratagem for a whole year, I am "not able to take this castle." The man answered, "This king "is not by any means a person of sagacity: he is one of very "foolish conduct; whose only employments are drinking of "wine and festivity: he is intoxicated day and night: but he has "a daughter who manages all these affairs, and takes care of the

اورا دختریست که این تدبیر او ههی کند و این سپاه و حصار او نگاه میدارد سهر با خود گفت تدبیر که زنان کنند آن کار آسان بود آن مردرا گفت که این دختر شوی دارد گفت نه سهر مردرا هدیهٔ داد و گفت که مرا بتو حاجتست که پیغامی از مین بدآن دختر رسانی گفت رواست سهر یک حقه زرین بیاورد و پر از یاقوت و مروارید و زمترد بکرد و گفت بدان دختر ده و اورا بگوی که مین از یمن بطلب تو گفت بدان دختر ده و اورا بگوی که مین از یمن بطلب تو آمده ام و مرا آن پادشاهی بکارنیست زیرا که ههه خراسان و عجم مراست باید که خودرا بزنی بهی دهی و با مین چهار

"army and of the castle." Samar said within himself, "It is "easy to defeat the arrangements which women make." Then he asked the man, Whether this daughter of the king had a husband?—the man informed him, that she had not. Samar having bestowed him a present, said, "I have occasion for your services; "you must bear a message from me to this damsel:"—the man consented. Samar then brought out a golden casket, and filled it with rubies, and pearls, and emeralds, and said, "Present "these to that damsel; and tell her, that I have come from "Yemen in search of her; that the conquest of this kingdom is "not my object, for all Khorasan and Persia already are mine; "but she must give herself to me as a wife. There are with me "four thousand chests full of gold: all these I will send to her;

هزار تابوت زرست آن هه بدو فرستم و این شهر بیدارش بخشم چون این کار براید و تهام شود مکر از وی مرا پسری آید که ملکی عجم و چینستان اورا باشد و مین بشب از نخست این تابوتهای زربدو فرستم پس آنگاه اورا بخواهم آن مرد ههان شب در سهرقند اندر رفت و این شخین مر دختررا بگغت دختر رای کرد و هم آن شب آن مرد باز فرستاد باجابت بدن و شخی برآن بنهادند که فردا شب آن تابوتهارا بغرستد و بشب بشارستان اندر آید چنانکه کس نداند و سهرقند را چهار در بود گغت کدام در شهر بکشایم دیکرروز سهر چهار هزار

"and I will bestow this city on her father, whenever these affairs shall be finally settled: and if she should bear unto me a son, the empire of Persia and of Cheenistan shall be his. I shall first, as an earnest, send her, by night, the chests of gold; and afterwards espouse her."

The man having gone into Samarcand the same night, delivered this message to the damsel, who deliberated on it, and then sent back that person to ratify the bargain; and to desire Samar that he should on the following night send the chests of gold into the city, and come there himself in such a manner that no one might perceive it. Samarcand had four gates, and she told him which of these gates should be opened.

تابوت بیاورد و بهر تابوتی دو مرد اندر نشاند یا سلاح تهام چون شب تاریکی شد هرتابوتی برخری نهاد و برهر تابوتی مردی موکل کرد با سلاح تهام مقدار دوازده هزار مرد بسهر قند اندر فرستاد و ایشانرا گفت که من سپاه برنشانم و ههدرا کرد کرد حصار بپای کنم چون شها بشهر اندر شوید سرها تابوت بکشایید و بیرون ایید و جرسها بزنید تا من بدانم و هر مر دیرا جرسی داده بود پس در بکشایند تا من با سپاه درایم پس چون نیو شب بود رسولی دختر بیامد که در شهر بکشادند پس پاره تابوتها بغرست سهر تابوتها برخران نهاد و خود با سپاه

On the next day Samar brought out four thousand chests, and put into each two men completely armed; and when the night became dark, he placed each chest on the back of an ass, and to each he appointed a man as a superintendant, likewise completely armed: thus there were to the amount of twelve thousand men. These he sent on into Samarcand, and told them that he would place his army in proper disposition, and station them all round the castle; and he directed them, that when they should be within the city, they might open the lids of the chests, and come out, and ring bells (for he had given a bell to every man), so that he might know how matters went; and then they were to open the gate and let him enter with the army. When it was midnight, a messenger came from the damsel, saying, "The gate of the city "is opened; let some of the chests be now sent." Samar placed

برنشست خون بحصار رسیدند همه از تابوتها بیرون آمدند و جرسها زدن کرفتند و درهای شهر بکشادند و سهر با سپاه بشهر اندر آمده و شهشیر اندر نهادند و تا روز می کشتند تا جوی خون برفث و ملک را بکشت و دخترش را بکرفت و یکسال آنجا بهاند و در کتاب تسهیه البلدان است که سهرقندرا آن وقت چین خوانندی و چینیان در آنجایگاه بودند و کاغذی چین خوانندی و چینیان در آنجایگاه بودند و کاغذی چینیان بنهادند و سهر آن شهررا بر نام خویش نهاد پارسی سهرکند و بزبان ترکی شهر کند بود باز چون بتازی کردانی سهرقند بود پس شهر سپاه بکشید و بترکستان اندر شد و تبت

the chests on the asses, and took his station with the army. When the chests arrived at the castle, all the men came forth from them, and began to ring their bells, and threw open the gates of the city; and Samar entered with his troops, sword in hand, and they continued to slaughter until it was day; so that blood ran in streams: the king was slain and the damsel taken prisoner; and Samar remained in this city one year. In the book entitled Tesmiah al Boldan, it is mentioned, that in those times Samarcand was called *Cheen*, and the *Cheenians* were there; and these people first made the paper of the Cheenians. But Samar called this city after his own name. In Persian Samarkand (with the letter 5). Kand (کنٹی) in the Tartar or Turkish language signifies a city. But when this name was used in Arabick, it became Samarcand (with the letter ق.) After this Samar led forth his army and proceeded into Turkestan and to Tibbet, &c. &c.

The ancient tradition, here recorded, is unknown to most of the modern Persian writers, or, at least, unnoticed by them \*. Emir Rauzi, however, in his excellent geographical compilation, the Heft Aklim, or Seven Climates, informs us that

شهرنامي كه از اهل تبع يهن بود آن شهررا ويران كردانيده چنانكه از آن عهارت اثري نكذشت پس از آن بشهركند اشتهارياقت عرب معرب ساخته سهرقند كفت

"a person named Shamar who was of the family of the Tobba, "or sovereigns of Yemen, destroyed that city, so that no vestige "remained of its (principal) building, (a castle of immense extent, and said to have been erected by Gurshasp, and repaired, at different times, by Lohorasp and Alexander the Great). After that it acquired the name of Shamarkand (with the letter 5) "which the Arabs, according to their idiom, call Samarcand, "with 3)."

The same account is given in the Ajaib al boldan and other manuscripts, which agree in assigning to this city the highest degree of antiquity. If the tradition preserved by Tabari is founded in historical fact, we may suppose the gate on which the

<sup>\*</sup> I must also acknowledge that in one copy of Tabari, in my possession, it is not found: but the other two preserve it. From the more ancient of these, transcribed A. D. 1446, this extract has been given.

Hamayritick inscription was fixed, to have been that which the avaricious princess opened to the wily Samar; and it is probable that this inscription commemorated in the language of that Arab, the success of his stratagem, although we only learn from Ebn Haukal that it mentioned the distance from Samar to Samarcand. See page 254—287, and Preface, p. ix, x, xi.

The paper of Samarcand, to the manufacture of which Tabari alludes in the preceding extract, is celebrated by various writers. Although the Arabians do not pretend to have known the invention of it before the eighty-eighth year of the Hegira (A. D. 706), yet the use of paper was universal among the Persians and Chinese in ages of more remote antiquity\*. According to Ali ben Mohammed علي المحافظة (quoted by the learned Casiri) the art of making paper was introduced at Samarcand in the thirtieth year of the Hegira (A. D. 650); and he adds,

"heretofore the use of paper was only known at Samarcand and among the Chinese." And Casiri † thinks it most probable that the Arabians learned it from the Persians or Chinese. "Unde verisimile profectò est Arabes hujusmodi usum a Persis et

<sup>\*</sup> Biblioth. Arabico-Hisp. Casiri, Tom. II. p. 9.

<sup>†</sup> Bibl. Arab, Hisp. Tom. II. p. 9.

- " Sinensibus, quorum regiones partim expugnarunt partim per-
- "lustrarunt jamdiu accepisse; id ipsum luculentissimè demon-
- " strant complures codices manuscripti Escurialensis Bibliothecæ,
- " quorum aliqui exarati sunt anno Egiræ 400 (Christi 1009); alii
- " anno 500, Christi vero 1106."

#### No. IV.

In pages 235, 245, 254, the reader is referred for some account of the Samanian Dynasty to this article of the Appendix; and in the Preface also, p. x, a passage is quoted from Abulfeda, which mentions a prince of this family.

The learned D'Herbelot, in his account of the Samanians\*, (which he collected from a chronicle, expressly written on the subject of their history, and another excellent work, the *Lebtarikh*) notices a difference of calculation in respect to the duration of this dynasty, which commenced in the year of the Hegira 261 (A. D. 374), and terminated in the year 388, (A. D. 998.)

<sup>\*</sup> Bibliot. Orient. Article Samaniah.

I find that, according to the *Tarikh Gozideh*, it lasted 102 years, 6 months, and 20 days: according to the *Tarikh Kipchak Khani*, 103 years, 2 months, and 11 days: there are still greater variations in other accounts; but all may be reconciled by observing that some historians do not consider Ismael as king, although he possessed all the power of one, until his government was acknowledged by the Khalif.

The names of the Samanian princes in the order of their succession are here given according to the Tarikh Gozideh, the Khelassut al Akhbar of Khondemir, and other manuscripts.

- اسباعل بن احبد
   Ismael ben Ahmed.
- 2. احبد بن اسباعل Ahmed ben Ismael.
- 3. نصر بن احمد Nasser ben Ahmed.
- 4. نوح بن نصر Nouh ben Nasser.
- 5. عبدالهلک بن نوح Abdalmalek ben Nouh.

- 6. منصور بن عبدالهلک
  Mansour ben Abdalmalek.
- 7. نوح بن منصور Nouh ben Mansour.
- 8. منصور بن نوح Mansour ben Nouh.
- 9. عبدالبلک بن نوح Abdalmalek ben Nouh.

The Tarikh Jehan Ara and some other chronicles add the name of another اسباعل بن نوح Ismael ben Nouh; but the Samanian Dynasty is generally said to consist of nine princes, those who are above enumerated.

The third, Nasser ben Ahmed, is the person who, according to our author, Ebn Haukal, rebuilt the Gate of Samarcand (see p. 254), and under whom a respectable person at Maweralnahr is said (in p. 235) to have borne arms. This prince is styled, by Abulfeda (see a passage quoted in the Preface, p. x), Mohammed Ebn Locman Ebn Nasir ben Ahmed. And, in the Tarikh Kipchak Khani, I find him entitled, Saied Abou'l'hassan Nasser ben Ahmed ... He succeeded his father in the year of the Hegira 301 (A. D. 913), and died Anno

Hegira 330, (A. D. 941.) According to Kipchak Khan, the poets ودكي Rudeki and ابو العباس زيچي Abou l'abbas Zeichi flourished in the time of Nasser Ahmed.

The Cazi Ahmed al Ghuffari, in his Tarikh Jehan Ara, informs us, that

c c c e البلدان مذکور است که سامان قریه است در سهرقند و بعقیده بعضي موضعي e

"in the geographical work, entitled Moajem al Boldan, it is beserved that Saman was a town belonging to Samarcand, or, according to some, a place in the territories of Balkh, from which the ancestor of the Samanian family derived his name."



## INDEX.

N. B. This Index does not refer to any Articles of the Preface or Appendix.

#### A.

ALEXANDER THE GREAT, 70, 116, 215
Abbassides, 16, 66
Abraham, 40, 58, 70, 130
Asses not larger than sheep, 37
Animal (uncommon), 25
Altar of David, 39
Apostles, 39
Apple (extraordinary), 129

#### В.

Babylon, ancient capital of the Persian Empire, 3
Balsam, 36
Bodies of the dead, at Teneis, in Egypt, 36
Bodies of the dead burnt by the Russes, 191
Book purchased for 1000 dinars, 119

Barzouieh the celebrated physician, 216
Bolouches, a people of Kirman, 140, 143
Barbud the musician, 216
Basrah (number of streams at), 63

C.

Curds, 83, 92, 97 Crocodiles, 31, 36, 155 Castles (impregnable), 94 Christians, 13, 14, 23, 26, 36, 42, 43, 52, 53, 56, 58, 59, 160, 161, 186, 187, 188, 191, 218, 257, 265

#### D.

Daniel the prophet, his bones found, 76

Dolphin, 35

F.

Fertility of Maweralnahr, 233
Fatemites, 20, 21
Fish without bones, 133
——uncommon, 31
Fire temples, 85, 95, 116
——worshippers, 116, 146, &c.
——extraordinary
rites, 95, 173
Fire issuing from a mountain, 77

G.

Grecian philosophers, 41, 52 Gog and Magog, 8, 9 Gypsies, 83 Guebres. See Fire-worshippers

H.

Hospitality of the Transoxanians, 234 Hamyaritick inscription, 254

I.

Idols (worshipped), 13, 146
Idol at Moultan, 148
Jews, 10, 42, 116, 160, 186, 187, 188, 190, 221, 224
Jewish king, 185, 189
Jesus, 39, 67, 127, 237
Israelites, 29, 38, 171
Joseph, 31

K.

Kaaba, 2, 128 Kouche, a people, 140, 143 Kings of Spain, 28 Khacan, or King of Khozr, 189 Kermez, the dyer's worm, 161

L.

M.

Mary (Virgin), 39, 127, 237 Magick and sorcery, 130 Mummy, 133

N.

Nimrod, 70, 130 Noah's Ark, 60 Noushirvan, 69, 158

0.

Ommiades, 24, 26, 60, 119, 124

P.

Palace of Noushirvan, 69
Pyramids of Egypt, 33
Pharaoh, 37
——his villa, 36
Paper of Samarcand, 233

R.

Rosewater of Shiraz, 132 Romances of the Persians, 172 Ruins of Baalbek, 43

S.

Shapour or Sapores, 74, 100 Sassanides, 71, 134 Samanides, 121, 245, 251 Sabeans, 42, 58 Scorpions, 20, 56, 77, 171 Sea fights, 54 T.

Temple of the Sabeans, 42
——of Solomon at Persepolis,
or Istakhar, 129

W.

Wall at Derbend, built by Noushirvan, 158 Water of the Caspian Sea, dark coloured, 181 Wealth of the inhabitants of Siraf, 115, 133

Y.

Yezdegird slain in a mill, 216

 $\mathbf{Z}$ .

Zohak, 70, 116, 172

## ERRATA.

Page.	Line,
28	2, 3. For comlexion, Read complexion.
84	12·····Derayi, ····Deryai.
90	عب عب add بعبand read the English
	Shaab-bouan, as one name.
100	`16·····ot, ·····or.
146	8 · · · · · · possessors, · · · · · · · · · · professors.
172	16·····never, ·····not.
196	21 · · · · · · Kebat, · · · · · · · · Rebat.
220	10·····then, ····than.
228	22نشخب,نشخمب.
241	9·····Cherch, ·····Chehrch.
	Pages 258, 259, 260, (et passim,) for Kish, read Kash.

## SECOND INDEX.

N. B. As the preceding Index has not appeared sufficiently copious for this Work, the Names of Places are added in that which follows. The references to the Preface are expressed in Roman numerals.

Abisgoun, 176, 180, 185, 190,

Α.
AAJE, 265
Aalia, 248
Aaneh, 60
Aaien, 109
Aamil, 207
Aarian, 218
Aasim, 223
Aarez, 247
Aayeth, 72
Abadan, 11, 61, 64, 73, 75
Abadeh, 86
Abad, 217
Abarket, 273, 274
Abdikerd, 274
Abyısinia, 4, 13, 14, 22
Abendian, 87
Ablah, xiv, xv, 64, 79
Aberkouh, 86, 102, 103, 108
111, 130, 132
Abdarrahman, 86, 107, 129
Abdejan, 132
Aboughanem, 139, 140, 143
Abaus, 144
Aberi, 154
Abenjan, 160
Aberkendman, 164
Abher, 165, 169, 170

191
Abshour, 197
Abdallah, 210
Aberkend, 276
Abnez, 26
Aden, 14
Adereh, 40
Adeib, 159
Adneh, 45
Aderaa, 49
Adithah, 50
Adeki, 210
Ader, 217
Adedalek, E65
Ægypt. See Egypt
Africa, 2, 4, 5, 7, 15, 16, 19,
21, 28, 132
Afadeh, 30
Afaresk, 133
Agemi, 165, 168
Ahmah, 65
Ahouam, 33
Ahwaz, 74, 75, 80
Ahef, 120
Ainas, 51
Aien al Shems, 36
Aien Zarieh, 54

Aien Arbah, 38
Ailek, 37
Aikan, 139
Aidah, 74
Aidej, 75, 80, 113
Airi, 147
Aien Alhem, 175, 183
Ailak; vii, 238, 250, 264,
265, 266, 267, 268, 277
Aikeren, 274
Ailah, xiv
Ajaa, 183
Akareb, 110
Akereh, 194
Akhseikh, 240
Akebseh, 49
Akhmim, 35
Akrites, 53
Akbera, 71
Aklid, 86
Akdeh, 112
Aljezireh. See Jezireh
Allami, 13
Al Botem, viii
Alsour (lake), 84
Allan, 4, 5, 156
Alexandria, 29, 31, 33, 45,
50, 52, 70

Allas, 139 Allepo. See Haleb Almour, 90 Alaudket, 265 Almerasek, 175 Ali Abad, 182 Alouban, 277 Amarket, 270 Amoui, 239, 242, 275 Amad, 270 Amedi, 165 Amadeh, 89 Ameden, 88 Ameniah, 249 Amar, 221 Amol, 175, 179, 181, 182, 183, 190, 191, 192, 213, 226, 228, 229 Amrouilou, 183 Amid, 55, 57 Ambouran, 90 Anbarbanan, 87 Antakiah, 44, 49, 51, 52 Anbas, 50, 51 Anbar, 55, 56, 59, 61 Anar Meherje, 111 Andi, 150 Anderab, 157 Andemesh, 168 Anbereh, 193 Anderabeh, 223, 224, 228, 231 Andenjaragh, 239 Anderbaz, 243 Andidan, 248 Anduken, 272 Andalus, ii, 4, 5, 7, 15, 16, 81, 25, 26, 27, 28, 51, 53 Aoud, 167 Areh, 271, 272, 280 Arenjer, 279 Arkan, 86, 279

Arhen, 276

Arou, 260 Arkand, 248 Ardan, 248 Ardejer, 241 Arher, 223 Ardenjan, 218 Ardvar, 215 Arsel, 199 Arthai, 191 Artha, 191 Arinou, 177 Arjeish, 162, 165 Armi, 162, 165 Armia, 162 Aras, 161, 162 Ardebil, 64, 135, 156, 157, 158, 160, 161, 162, 163 Armen, 4, 5, 156 Aran, 155, 156, 159, 160, 163, 179, 183, 262. Armenia, xxiii, 78, 155, 156, 157, 159, 160, 161, 162, 163, 188 Armaiel, 151, 154 Arjan, 90, 91, 95, 96, 104, 110 Arghan, 78, 79, 82, 105, 112, 131, 135, 130, 129, 113, 133, 116, 11 Arzen, 99 Arem, 74 Arghan (Koureh), 90 Ardeshir (Khereh), 88, 135 Ardeshri (Koureh), 87, 91, 99 Ardeshir (Dereh), 82, 91, 83, 104, 131 Ardeshir, 82, 83, 91 Arirah, 89 Ardeshirgird, 121 Arzu, 90 Arden, 39, 40, 47, 48, 49

Arhadouh, 26

Armeh, 17 Arbilah, 15, 20 Arjan, 110 Asas, 52, 274 Asker Mokrem, 20, 73, 79 Asijeh, 19 Assat, 13 Asker al mohdi, 67 Asel, 78, 79, 90 Asedan, 87 Aselan, 87 Astourah, 26 Asouan, 29, 35, 37 Ascalon, 48 Ashmouein, 35 Astadan, 90 Aseljar, 90 Astehajan, 113 Asdejan, 88 Astefahaian, 89 Asknoun, 95 Asfendrud, 161 Asedabad, 166, 228, 169, 182 Asterabad, 175, 176, 180 Astelesht, 201 Asferar, 209 Asfjai, 212 Asferin, 213, 215, 228 Aserinan, 217, 219 Ashran, 217 Asenk, 218 Asferan, 219, 230 Ashiket, 270 Asbejan, 272 Ashereli, 272 Ashourket, 274 Aseher, 279 Asteroushteh, 279 Atlah, 268 Atrar, 250 Atel, 185, 186, 187, 183 Audafi, 120

Aulenjan, 113 Aurd, 97 Auhileh, 162 Auher, or Auhar, 167 Aubgir, 243 Aubeh, 217 Aulad, 257 Aurast, 172 Awlas, 46, 50. Aweis, 109, 270 Awerkend, 271, 272; 273 Awerst, 271 Awesh, 271 Ayoub, 166 Azhaman, 86 Azzeh, 48 Azerbai, 144 Azend, 152 Azerbaijan, xxiii, 3, 60, 62, 155, 156, 159, 161, 162, 163, 165, 167, 172, 174, 178, 188 Azziah, 184 Azsour, 210 Azenket, 266 Azerkend, 269, 270

В.

Babel (Babylon), 3, 10, 70, 130
Basrin, 24
Baghdad, 9, 61, 62, 66, 67, 68, 69, 70, 71, 77, 78, 116, 120, 126, 127, 135, 172, 176, 178, 208
Barab, 9, 221, 238, 270
Bahrein, 11, 119, 128, 138
Barbary, 19, 21
Bajeh, 13, 29, 37

Barkah, 15, 16, 19, 29 Basireh, 15, 17, 20, 51. Bakour, 17, 20, 21 Batileh, 18 Basna, 21 Bab al Tauk Resafeh, 67 Bab-alia Sertheh, 67 Basan, 79, 74, 89 Bazar, 73, 74, 79, 80 Bakhtegan (lake), 84 Baman, 87 Bagheras, 47, 49 Baherah, 39 Baalbek, 43, 49, 129 Balis, 44, 58 Barmah, 48, 57, 73 Balousa, 56 Bardoun, 80 Basrah, xiv, xvi, 61, 62, 63, 64, 65, 71, 79 Barem, 142, 145 Badenjan, 83, 91, 123 Balaien, 90, 196 Bajirem, 88 Bazem, 89, 110 Bahalouk, 90 Bahelsegan, 90 Bazrick, 96, 113. Balkh, 121, 213, 214, 215, 217, 218, 223, 224, 225, 226, 227, 228, 230, 231, 239, 259, 260, 275, 304 Badergan, 106 Bam, 144, 145 Baren, 139 Banias, 49 Bardan, 71 Baloui, 147, 150 Bales, 154 Baku, 160, 162 Bar, 167

Bardestan, 17.5

Bamieh, 182 Bayel, 183 Bakeil, 184 Bashkouth, 192 Basekh, 202 Barghis, 213, 255, 256 Bahmanabad, 215, 229, 230 Badghis, 219 Baghelan, 223, 231 Badakshan, 223, 225, 228, 230, 232, 238, 276 Bamian, 213, 225, 226, 227, 223 Baverd, 228, 230 Barmis, 255 Barkeit, 257, 258 Baloam, 264 Benat, 79 Beiza, 86, 91, 93, 103, 111, 113, 121, 127, 135 Behour, 39 Beit al Mokeds, 39, 48. See: Jerusalem. Bethlehem, 39, 40 Beniah, 40 Besirin, 51 Beled, 55, 56 Betaiah, 61, 65, 68, 71 Berdan, 71 Bermasir, 139, 194, 202 Besa, 104, 109, 111, 113, 115, 116, 125, 132, 133 Berdoun, 74, 77, 80 Beinoul, 90 Besmeil, 90 Bendil, 110 Beshadour, 100, 113 Behreh, 135, 197 Bend, 108 Berje, 96 Behouleh, 89 Benjeman, 105

Berm, 113 Behar, 144 Belid, 55, 56 Beher, 105 Besket, 266 Behaket, 267 Bedheket, 268 Beily, 268 Bestay Zeirin, 271, 272 Besoukh, 271 Beiket, 274, 280 Benaket, 274, 280 Berankein, 278 Beiheket, 279 Berdeh, 279 Benaketh, 280 Benket, 280 Beherje, 147, 150 Besmeid, 150, 154, 155 Bein, 153, 154, 220 Beldan, 154 Bervanan, 157 Bezerend, 157 Berdaa, 157, 160, 161, 163, 164, 185 Bektan, 157 Berzenje, 160 Berzend, 163 Berkeri, 165 Bedlis, 165, 182 Berah, 167 Berd, 169 Berdabad, 101 Bertas, 187, 188, 190, 192 Bejibal, 192 Bedreh, 195 Belein, 196 Berdsir, 197 Beisha Daran, 201 Bernaraduieh, 201 Berir, 201

Berin, 211

Best, 220-Bershir, 229 Beikend, 245, 250, 252, 269, 273, 278 Berkend, 246, 247 Beni Asad, 248 Bekhajemr, 248 Besteh, .249 Berkaa, 240 Bergher, 255 Bermer, 257 Belanderin, 260 Berdeh, 261 Berjin, 262 Beshaghir, 264 Besenk, 264 Benagur, 265 Berkous, 265 Bijerm, 11, 112, 119 Bilbileh, 18, 27 Bileroun, 150 Bilkan, 160, 163 Bisutoun, 166, 172 Bireshk, 198 Biheket, 255 Boukeseh, 243 Bour, 168 Bourkan, 215 Bou, 243, 242 Bouzgan, 228, 229 Boushek, 213 Bom, 211 Bost, 203, 206, 207, 208, 209, 210, 212 Bordan, 169 Bouket, 279 Bounket, 266 Bumeheket, 252, 262, 278 Busheng, 217 Bulgar, 185, 187, 190, 191, 192, 5, 7, 9, 10 Bustam, 183, 175

Bourmah, 26 Bosi, 80, 74, 77 Bokhara, 122, 125, 232, 236, 237, 238, 245, 247, 249, 250, 251, 252, 253, 275, 278 Bou (or Abou) Ghanem, 143 Bolouje, or Bolouche, 138, 140, 141, 143, 146, 288, 298, 201 Boudenjan, 107 Boukur 35, 36 Bouheket, 245, 265, 280 Bourmaket, 258 Bous, 255 Boumeh, 248 Bourek Ferghaneh, 248 Bustam, 178

C.

Carcoub, 74, 80, 133 Cazvin, 122 Cazeroun, 82, 95, 103, 111, 112, 113, 132, 133, 135 . Canaan, 130, 70 Cadesia, 61, 62, 65, 66 Caaba (or Kaaba) 2 Caspian (or Deryai Khozr). See Khozr Canouge, 9 Carmourah, 18 Cashmere, 4 Cairo 11, 30 Caisariah, 48 Cazi, 211 Cashan, 168 China. See Cheen Cheilak, 10 Cheen, 4, 5, 6, 8, 9, 10, 12, 70, 250, 298

Chekrel, 267
Chaje Rud, 259
Chend, 248
Cheghagher, 244
Chereh, 241
Cheghanian, 238, 240, 255
261, 277, 279
Chaje, vii. 233, 235, 238, 243
244, 252, 261, 263, 265
266, 267, 269, 270, 274
280
Chun, 222, 230 231
Chungalabad, 210
Cheshmeh Sirab, 202
Chendwar, 150
Cortubah, 18, 27
Costatineh (Constantinople) 9,
10, 51, 52
Corcoub, 80
Cobadian, 238
Curds, 155, 15S, 171
Curdistan, xxii
Curdan, 56, 97
Cufah, 61, 62, 65, 66, 67,
68, 71; 132
D.

D.
Darabjerd, 89, 94, 104, 110, 111, 112, 113, 133, 134
Dartak, 89
Darein, 112
Daurak, 11
Dadien, 97
Daibul, 12
Damiat, 34
Damavend, 172, 173, 177, 178
Darenjan, 90
Damascus. See Demeshk
Danbul, 147, 148, 150, 154, 155
Daloui, 150

Damghan, 175, 178, 182, 194, 228 Danchy, 196 Darghes, 207 Daver, 208 Daruk, 211 Daven, 215 Dashan, 217 Dal, 242, 243 Dar Zingi, 277 Dehekan, 280 Derket, 280 Derghes, 279 Derkhas, 278 Derbend, 158, 159, 160, 162, 164, 180, 185, 187, 190, 191, 192, 277 Derghan, 275 Deirken, 275 Deiruk, 274 Debel, 272 Deinket, 268 Debzek, 262, 263 Debousi, 252 Derban, 141, 142, 157 Denjaneh, 252 Desht Varein, 130, 131, 132 Derusen, 248 Derwazeh Samarcand, 248 Deizah, 248 Deha, 241 Deraan, 241 Delouan, 91 Dekhan, 239 Deihan, 97 Deria, 232 Dendalekan, 230 Derab, 224 Dereh, 209, 228, 82 Derman, 142 Deir Berkhan, 108 Deher Houmah, 139

Dehieh Giran, 195 Deir Aber, 96 Deir Kaheim, 195, 196 Derjend, 90 Demarzari, 183 Deidelout, 90 Deher, 180 Dermeyah, 178 Derberan, 178 Dera, 177 Dersein, 177 Derneh, 177 Dehestan, 176, 180, 185, 190, 191, 208, 220 Deheihlour, 168 Deheih Abou Ayoub, 166 Deilman, 165, 172, 174, 175, 178, 180, 183, 184 Deinour, 94, 165, 167, 168, 169 Deir Kherkan, 164 Deinel, 160, 162, 164, 165 Derituk, 160 Derek, 153, 147 Deheireh, 86 Demeshk (Damascus) xiii, xiv, xv, xvi, 40, 43, 44, 47, 48, 49, 237, 238 Deirgan, 87 Dejeil, 71 Dehmeh, 177 Deshkereh, 60, 71 Desht (lake) 84, 88 Deiralaakoul, 71 Deidan, 79 Derjend (River) 64 Deilman, 3, 8 Dejleh (or Tigris) 11, 26, 31, 54, 56, 57, 59, 60, 64, 66, 67, 70, 71, 72, 75, 78, 79, 162 Dehkellan, 110

Derijan, 88 Dehein Seifomareh, 88 Destekan, 88 Dertek, 89 Dhey Nemeh, 181 Dhey Digur, 201 Dhey, 209, 210 Dhehek, 209, 210 Dheyaoum, 210 Dhey Jumah, 210 Dhey Moured, 93 Dhey Kurdan, 228 Diarbekre, xxiii Diar Modhar, 58 Divesy, 273 Divemaket, 265 Dileshkird, 261 Dilem, 161, 183, 212 Doumish, 164 Dourek, 72, 79, 80 Doukak, 108 Doubein, 106 Dorenjan, 90 Duzdan, 166 Dur, 169 Durreh, 194, 195 Duardeh, 198 Durak, 199 Duar, 212

E.

Ebher, 175, 122

Egypt (Misr) ii. xxvii, 2, 4, 5, 7, 13, 14, 19, 22, 29, 31, 34, 37, 38, 51, 53, 40, 45, 46, 129, 132, 292

Emessa, 43

Eskanderiah (Alexandria), 33

Ethiopia, 4, 14, 22

Euphrates, 31, 37, 38, 44, 50, 54, 55, 57, 58, 59, 60, 65, 68, 69, 72, &c.

F.

Fars, Farsistan, or Pars, xxiii, 2, 3, 8, 81, 82, 84, 85, 86, 95, 108, 140, 165, 192, 193, 194, 211, 212, 216 227 Fanek, 86 Farkhan, 88 Fardek, 90 Fahas (Alilout), 18, 26 Falestine. See Palestine. Faz (or Fez) 17, 21 Fataih, 30 Famhel, 150, 151, 152, 154 Faloui, 154 Farab, 232, 260, 268, 269 Farghi, 238 Famurgh, 256, 257 Fetrioun, 153 Feldi, 154 Ferasendeh, 168 Fereh, 207, 208, 209, 211, 212. Ferouan, 225 Ferghanah, 6, 232, 233, 235, 238, 248, 250, 252, 261, 263, 263, 264, 268, 269, 270, 271, 272, 274, 276, 280 Ferma, 35 Feik, 48, 274 Ferdin, 139 Fertast, 90 Fermoun, 147 Fermouiah, 18 Feikerah, 27 Feserdeh, 247 Ferazan-al-Sefli 248, 249 Ferin, 248 Feranah, 249 Ferghour, 264

Ferajan, 274
Ferjeneh, 275
Firouzmend, 208, 210
Firouz (Kam) 90, 98, 113, 126, 135
Firkh, 110, 112
Fioum, 31
Forat. See Euphrates
Fomapalah, 71
Foruab, River, 84
Fostat, 30, 33, 36
Frat. See Euphrates

G.

Gaza, 33, 40 Gaw Khareh, 242, 248 Gerbadcan, 169 Ghurghaz, 9 Ghurneh, 9 Ghuz, 9, 10, 243, 244, 263, 268, 269, 270, 187, 190 Ghafek, 18, 26 Ghira, 144 Ghour, 39, 40 Ghouteh, xiv, xv, xvi, 40, 48, 237, 238 Gherahelm, 44 Gherasem, 49 Ghersiran, 268 Guhzl, 265 Gherk, 262 Ghurgestan, 256, 213, 221, 225 Gherban, 255- 258 Ghehar, 248 Gharan Murgh, 247 Ghar al Naiah, 242 Ghurnein, 230 Ghaznih, 212 Ghizni, 210, 225, 226, 227, 228, 241

Ghaznein, 208, 230, 232,	Hadejan Shapour, 89	Hessan, 217, 219	
283	Hairah, 62, 66	Hejrai, 212	
Ghaur, 205, 207, 212, 221,	Hareh, 97	Hezar, 26, 109, 210	
226, 227	Haran, 86	Hestan, 210	
Gilan, 174	Hajr, 46, 89	Heruri, 209	
Giran, 195	Harouniah, 38, 45, 50	Herin, 89, 209	
Gird, 89	Haleb, 47, 49	Heirmend, 205, 206, 207, 212	
Gibraltar, 7, 19, 20, 25, 51	Hasirmenje (or Jasirmenje) 55,	Herat, 121, 202, 209, 213,	
Gondi Shapour. See Jondi Sha-	59	217, 218, 219, 228	
pour, 77	Hameres, 88	Hemaneh, 193	
Gouz, 109	Habbesh (Abbyssinia) 4, 13, 22	Heft Der, 182	
Goured, 113	Hamrah, 30	Heban, 164, 166	
Gourkam, 221.	Hamadan, 166, 167, 168, 169	Heilabshar, 159	
Goukanan, 213	Hamdan, 167, 172	Hesn Ebn Omareh, 12, 111,	
Gouvi, 211, 212	Hafs, 182	112	
Gouid, 206	Harmeh, 196	Herman, 152	
Gozi, 197, 198	Hamr, 200	Helbeh, 150	
Gounabeh, 191, 192	Hareh, 97, 211, 219	Heidour, 147	
Gounaieh, 191, 192	Hasker, 241	Hebab, 144	
Gurki, 158	Hamdounah, 248	Hemed, 144	
Gurkan, 8, 9, 110, 121, 159,	Hanerket, 266	Hey, 61, 63, 64, 74, 77, 119	
174, 175, 176, 179, 180,	Hamerel, 266.	Hemaigan Sefly, 122	
182, 183, 188, 208, 212,	Hawes, 274	Hedim, 87	
	Hallured, 276	Heyaz, 46, 90	
214, 215, 241. Gullar, 183	Heiket, 280	Heilouieh, 82, 90	
Guebran, 195.	Herkaneh, 279, 280, 262.	Hesouah, 89	
Gurkouneh, 209	Hejareh, 278	Heran, 86, 260	
Guh Pelenk, 211.	Heireh, 65, 66, 278, 242, 108,	Heskan, 88	
Gurigar, 218	112	Heir, 110	
Gurbah, 242	Hermigan, 277	Herbazan, 107	
	Heileh, 276	Herieh, 102	
**	Hebek, 276	Heifan, 97	
H	Hezarasp, 241, 242, 275, 278	Hembeir, 89	
**	Hedali, 270, 271	Heraje, 112.	
Hawr, 108	Herket, 266	Hemeid, 88	
Haneid, 69	Hedinket, 265	Herah, 26, 65, 66	
Hadithah, 57, 60	Heran, 260	Heith, 59	
Hafieh, 89	Heshwan, 248	Hejr, 46	
Haijan, 88	Heriat, 232	Hemess, 43, 47, 48, 49	
Habeirah, 68, 71	Helil, 223	Hemah, 44	
Hawer Ableh, 64	Hellaverd, 223	Hejaz, 46, 132, 289, 290,	
Harah Rudgan, 86	Hesheb, 223	291	

Hedim, 87 Jasermenje (or Hasermenje) 55 Jedan, 58 Herdeh (River) 84 59 Hhoumah, 87, 113 Jarour, 93 Jerjeraya, 71 Hharur, 220 Jarouen, 138 Hind, 2, 147, 203 Jarianeh, 225, 230 144, 145 Hindoostan, 3, 4, 5, 9, 12, Jaum, 228 Jiroukan, 139 18, 203, 207, 212, 225, Jezireh, 47, 54, 55, 56, 59, Jirdeh, 139 226, 232, 292 127, 156, 161 Jirouan, 145 Hejar, 46, 89 Jesmeden, 160 Jebal, 40, 74, 127, 161, 172, Hije, 89 Homer, xi 181, 192, 194, 277 Jehan (River) 45 Houbakan, 86 Jehudistan, 169 Holwan, 61, 62, 69, 71, 162, 167, 168, 170, 172 lerth, 173 Jouakend, 271 Jermjery, 182 Houran, 49, 50 Houman, 33, 34 Jerhan, 182 Jehineh, 183 Honadah, 27 80, 168 Joubendan, 96 Hormuz, 12, 88, 138, 139, Jerjer, 187 Jellabeh, 191 Jouim, 89, 85 140, 141, 142, 143, 145 Houran, 97 Jehr, 200 Jouein, 110 Hormuz Keran, 112 Jefan, 241 Joudi, 60 Jelal Deizeh, 248 Houmah, 111, 139 Husnabad, 144 Jerghaneh, 248 Jerghan, 248 Houmah al Net, 74 Houmah al San, 74 Jermesk, 249 Jerjereh, 38, 250 Housket, 265 Hust, 217 Jeran, 259 Jerjeir, 38 Humdan, 9 Jenuder, 265 Hysn Mohdi, 11, 74, 75, 78, Jegherket, 206 79, 80, 129 Jermaiah, 274 Hysn Ebn Omarreh, 12, 111, Jerbend, 275 112 Jeladan, 97 201, 165 Hysn Mansour, 44, 50 Jehrem, 111, 116, 132 Hysn Moselamah, 60 Jehreh, 113 Jenabah, 90, 105, 106, 111, 112, 113, 132 I. J. Jemgan, 97

Jeran, 113, 60, 259

Jezireh Ebn Omar, 57

39, 48, 52

Jerusalem. See Beit al Mokeds

Jebal al Kellal, 53, 54 Jireft, 139, 140, 141, 142, Jibel (Tarek) 20 Jihoun (River) 155, 178, 187, 225, 226, 228, 232, 238, 239, 240, 243, 244, 245, 251, 260, 273, 275, 278 Jouibari Aarez, 247 Jondi Shapour, 73, 75, 77, 79, Joumeh Mesehan, 110 Jouidan (River) 84 Irak (Arabi) xxiii, 1, 2, 6, 38, 46, 61, 62, 63, 66, 71, 72, 76, 79, 125, 127, 133, 148, 156, 157, 158, 165, 166, 168, 171, 176, 180, 200, 207, 214, 258 Isfahan, 75, 81, 91, 96, 102, 100, 112, 123, 133, 157, 192, 193, 194, 195, 196, Iskandereh, 224 Ispahan, 169, 172, 173, 199 Istakhar, xxv, 82, 86, 91, 93, 94, 98, 99, 100, 102, 103, 107, 108, 111. 113, 116, 119, 128, 129, 134, 135, 137 Iskenkejr, 262 Isashab, 280

Jawr, 82, 88, 94, 100, 111, 112, 113, 130, 132, 198 Jarin, 86

Istakharan, 109 Iskanderiah. See Alexandria Jurmeh, 194

K.

Kandabil, 147, 151, 153, 154 Kair, 151, 152 Kanteli, 153 Kapchak, 159 Kablah, 160 Kanjah, 160 Kantereh al Naaman, 166 Kashan, 169, 171, 172, 193, 194; 195 Karen, 174, 175, 176 Karges, 193, 196 Kahein, 195 Kah, 195, 228, 231 Kabul, 207, 223, 226 Kariz, 209 Kantueh Kirman, 211 Kanderuthan, 215 Kaberoun, 220 Kaloun, 220 Kankouan, 265 Kalek, 266 Kaimakher, 272 Kankan, 277 Kasan, 279 Kan, 221 Kanderm, 221 Kaein, 222, 223, 228, 229, 231 Kaweil, 223 Kabul, 223, 326 Kasan, 224 Kash, vii, ix, xi, xvi, 258, 259, 260, 279 Kanderim, 220 Kalef, 239 Kanjesh, 241

Kab, 241 Kafer Kam, 240 Kafra al Alia, 87 Kanserin, 44, 49 Kahira (Note) 30 Kakour, 37 Karma, 83 Karcoub, 61 Kattah, 86 Kales, 86 Karma, 83 Karcoub, 61 Kattah, 86 Kas (River) 84 Kales, 86 Karma, 83 Kafra al Sefli, 87 Karzein, 88, 97, 96, 102, 112 Karian, 91, 123 Kattah, 86, 102, 108, 111 Kadban, 94 Kaaba (or Caaba) 2, 128 Karkheh, 74 Kazeroun (Cazroun) 89, 90, 94, 97 Kakan, 90 Kantereh, 89, 122 Kam Firouz, 90, 95, 98, 113, 126, 135 Kashgird, 145 Kahas (Alilont) 18 Kabulistan Kaimak, 9, 10 Kelaahereh, 147 Keniabeh, 151, 152, 154 Kelwan, 151 Kebr, 153, 154 Kesr, 153; 175 Kesdan, 154 Kerieh, 157 Kenjah, 162, 164

Kendman, 164 Kelkaterin, 164 Kelilgoun, 164 Kerkhan, 164 Keser Dusdan, 166, 169 Kesralberadin, 169 Kellar, 87, 110, 175 Kestaneh, 181 Kelazil, 181 Kehrest, 181 Keramhan, 211 Kerbin, 212 Kemkh, 217 Kehendiz, 217 Keroukh, 219 Keif, 220 Keseher, 230 Keiseh, 247 Kendaman, 248 Kerjinet, 250 Kerin, 251, 273 Kerminiah, 252, 273 Keisaneh, 258 Kesaban, 259 Kenk, 260 Keshteh, 261 Kebout Meheket, 279 Kend Gah, 276 Kendil, 275 Ketran, 274 Kend, 273 Kerouan, 272 Keba, 270, 271 Kenjideh, 269 Kezr, 268 Keheshm, 266 Kedal, 266 Kerneh, 265 Kelenjek, 265 Ketaiah, 30 Kenamah, 27 Kesrbend, 147

Kesisan, 145
Keraoun, 144
Kellan, 110
Keri, 139
Keles, 86
Kelid, 86, 93
Kesri, 88
Keherjan, 88
Keferisa, 89
Keliwazi, 67
Keliwan, 74, 77
Kefer, 105
Kerar, 112
Kereh, 109
Kehrgan, 109
Kelouder, 107
Keiawem, 89
Kesr Aaien, 109
Kelimah, 52
Kelimiah, 52
Kesr Ebn Hobeireh, 68
Kellal, 53, 54
Kerbela, 68
Kedah, 26
Keisa, 45
Kenisa, 50
Keber, 87
Khemardegan, 87
Khan, 87
Khan Badieh, 106
Khar, 177, 178, 181, 194
Khouf, 36
Khefa, 37
Khefar Kar, 37
Khenaserah, 44
Khabour, 59
Khabouran, 57
Khoshbu, 84
Kawrnak, 65
Khuzistan (Susiana) xxiii, 2,
11, 20, 29, 78, 80, 81, 157,
165, 166, 169

Kharizan, 78 Khorasan, 3, 67, 81, 108, 121, 132, 138, 157, 165, 169, 172, 181, 192, 193, 194, 165, 197, 199, 200, 201, 203, 208, 212, 214, 215, 216, 217, 219, 226, 227, 229, 232, 233, 237, 240, 244, 245, 251, 252, 295 Khouareh, 110 Khemrud, 145 Khozr, xxvi, 3, 5, 8, 9, 159, 162- 180, 183, 187, 188, 190, 191 Khoorsan 88 Khebis, 139 Khan, 87, 106 Khan Daouid, 105 Khosruhein, 130 Kheis, 142 Khanifen, 88 Khem, 88, 107 Kherik, 88 Kheir, 121, 132 Khan Shur, 106 Khan Khamad, 110 Khur Khiz, 9, 110 Khuzn-jiah, 9 Khederge, 9, 10 Kherouje, 152 Khounah, 157, 164, 200 Khoui, 157, 165, 198 Khaberan, 157, 158 Khullat, 165 Khuast, 167, 168, 171, 172, 210 Khan Lekhan, 169 Khosru, 177 Khorasmia, 180 Khelawah, 182 Khedaweh, 132 Khubeis, 194, 199

Khust, 199, 291 Khebeis, 199, 201 Khilje, 207, 227, 269 Khorasaneh, 210 Khabzar, 210 Khesajy, 210 Khaveran, 211, 229 Khuarezm, xxiii, 213, 226, 227, 278 Khosrugird, 215, 219, 229 Kherinan, 215 Kherki, 218 Khulm, 223, 230 Khesh, 224 Kharasm, 230, 232, 238, 239, 241, 242, 243, 244, 246, 365, 270, 275 Khotl, 232 Khoslan, 238, 239, 276 Khozar, 241, 244 Khonas, 241 Kherdour, 241 Khiljan, 243 Khebek Rud, 259 Khojend, 263, 271, 273, 280 Khas, 260 Khersab, 270 Khenlam, 272 Khesehirt, 273 Khetl, 277 Khersaliket, 280, Kishteh, 278 Kirdan Khas, 278 Kish, 238, 250, 258, 259, 260, 261, 275, 279 Kirdan, 241, 248, 218 Kirman, 2, 12, 46, 58, 81, 86, 61, 98, 99, 102, 107, 111. 118, 153, 1166, 193, 194, 196, 198, 201, 202. 203, 205, 206. 208, 211 -213. 227, 289

L. Kousein, 177 Kirder, 241 Kouim, 176 Kisaban, 259 Koumis, 175, 178, 193, 194, Laristan, xxiii Kishteh, 279 Lattian, 12 212, 228, 229 Kihsest, 181 Kom, 168, 169, 170, 171, Lahout, 31 Kirasan, 218, 228 172, 176, 193, 194, 195 Lawen, 87 Kibrakanan, 147 Koumenjan, 167 Kirkanan, 153 Kohhendez, 181 Lames, 52 Kipchak, 156 Koukour, 199 Lashgird, 143 Kipshak, 156 Kousen, 209 Kirman Shahan, 169, 192 Koushek Ahef, 220 Lahein, 97 Kirman, 16, 17, 20, 22, 30 Kousef, 217 Lanjan, 164 Kirouan, 16, 17, 20, 22, 30 Kouseri, 219 Lashter, 167 Kirdman, 89 Kouh-seim, 220 Lansin, 167 Kirdgan, 144 Kouh Ummabad, 220 Lawzer, 181 Kibres, 53 Kobadian, 239, 240, 277 Lavakend, 223 Kiasah, 37 Korkanje, 240, 242, 243, 278 Laian, 258 Kous, 49, 50, 245 Korasan, 241 Laurast, 277 Kouh, 72, 173, 176, 184, 185, Koragh, 242 Laabek, 265 193, 194, 196, 209 Kourek, 256 Kouhestan, 3, 78, 123, 143, Kourghed, 258 156, 165, 166, 169, 172, 213 Koukib, 262, 263 Lest, 198, 201 173, 176, 194, 206, 213, Koureh of Kimjideh, 268 214, 223, 227, 231, 277 Kourast, 277 Lebez, 160 Kouin, 86. 88, 111, 131 Kuakend, 173 Leniran, 159 Kounein, 145 Kubabeh, 222 Kouz, 144 Kurmeideh, 248 Lesout, 157 Kouingan, 88 Kur, 158, 210 Lebnon, 39 Koum, 89 Kurge, 159 Libnan, 39 Kouhestan abu Ghanem, 139 Kurreh, 167, 168, 169, 170 Koumin, 139 Kuarezm, 183, 228, 220 Lourdegan, 87 Kouje or Kouche, 140, 142, Kurreen, 211, 212 Louar, 143 289, 290 Kunje Reshak, 213 Koureh, 97 Kuaran, 217 Kohendez, 108 Kubuk, 218 Kouar, 105 Kurkheh, 73 Malaca, 2, 19 Koumesh, 121 Kumar, 109 Mardah, 18 Korkh, 67 Kurich, 108 Kolzum, 4, 6, 13, 29, 39, Kurnah Allas, 93 184 Kornouifah, 18 Kumbuz Malgan, 90 53, 132 Kourieh, 18 Kushein (River), 84 Koules, 27 Kufertouma, 45, 56, 57

Ladikiah, 38, 49 Lagheristan. 88 Leshkur, 80, 20, 74, 79, 206, Lekhan, 169, 264 Lekzan, 159, 185 Lour, 73, 78, 168, 172

M.

Magreb (Part of Africa), 2, 4, 7, 8, 15, 16, 22, 27, 28, 51, Mansoureh, 2, 4, 12, 147, 143, 150, 151, 154, 155

Maweralnahr (Transoxania), 3,	Marsin, 167	Marda ou
4, 9, 121, 212, 217, 223,	Makran, 146	Merda, 241 Mersan, 229
226, 227, 232, 233, 235,	Maderan Roud, 167	
236, 237, 238, 239, 240,	Maset Khouh, 173	Memur-rudd, 228 Meru Shahjan, 220
241, 245, 248, 249, 250, 251, 252, 253, 257, 264,	Malet, 182	Meshkan, 86
	Mabin, 194, 196, 201	Merdin, 72
265, 268, 271, 273, 270,	Mahiah, 18	Meroni, 147
303 M-1-in- 60 70 71	Mahin, 194	Mei, 106
Madaien, 69, 70, 71	Maaun, 210, 214	Mesouahi, 147, 150
Mahirouian, 11, 72	Masi, 211	Meron, 121
Macheen, 5, 12	Malgan, 90	Meshari, 147
Marouan, 89	Malef, 217	Meimoun, 147, 151, 164
Majouge, 8	Marabad, 217, 219	Mesihan, 142
Madaien, 11, 69, 70, 71	Masheran, 217	Mekran, 151, 152, 153, 155,
Marsafah, 27	Malan, 219	192, 193, 203
Mardah, 26	Mank, 224, 225	Meshkaneth, 113
Maserm, 97	Malez, 228	Meskeni, 153
Mardein, 56	Markand, 232	Med, 153
Marhein, 86	Madoun, 248	Meshkan, 86
Maren, 141	Manferenje, 255	Masbah, 154
Masmoudah, 27	Makakhes, 272	Meibed, 86
Marein, 112	Maberbouaar, 274	Mehabari, 154
Masidan, 58	Mah, 280	Meraghah, 157, 162, 164, 165
Malghan, 90	Meket, 280	Merah, 166
Mazem, 23, 36	Medmameheket, 278	Memeid, 88, 111, 112
Masanan, 89	Mebaderal Kebri, 74, 78	Mehil, 175
Masisa, 45, 50	Merdangan, 278	Mesleh, 175, 182
Manein, 88, 95, 96, 109, 112,	Melenk, 276, 224, 225	Memkan, 88
118, 134	Menek, 276, 239	Meruta, 175
Matout, 80	Merdumen, 275	Meskoubeh, 181
Mahein, 86	Mesalkal, 274	Mehein, 181
Masouref, 86	Mezrgheh, 273	Merdan, 90
Mahan, 139	Medina, 66, 117	Merasik, 182
Matoub, 80	Medonaneh, 272	Mezraiek, 196
Makran, 138, 140, 141	Merghenban, 272	Meila, 206
Manoui, 147	Memarujan, 271	Meru, 213, 215, 216, 217,
Maseh, 147	Merinket, 266	221, 227, 228, 230
Manah, 151, 152	Mesek, 264	Meserkan, 139
Majeh, 18	Menunjan, 145	Merualrud, 213, 214, 220,
Marend, 157, 164	Melakhes, 248	221, 222, 231
Maaoun, 145	Medeminiah, 243	Medar, 64
Mahmud Abad, 162	Memha, 241	Mentah, 64
	,	

Meki, 87
Mehaian, 86
Meibed, 86
Mesihar, 97
Mebaderal Kaberi, 74, 78
Merzend Khan, 110
Meden beni Salem, 26
Mesoul, 97
Mekianah, 27
Mediounah, 27
Meileth, 56
Mesopotamia, 2, 38, 54, &c.
Medah, 89
Meltiah, 38, 47, 50, 34. 55
57
Meraash, S8, 41, 49, 50
Merzingan, 139
Menajah, 139
Mehreje, 139
Memehes, 38
Meftah, 73
Mesjed Ibrahim, 40
Medar, 73
Mesres, 44
Mesakenat, 89
Menje, 44, 47, 49, 50
Mecca, 128
Mes, 96
Mediterranean Sea, 2, 6, 7, 8,
15, 19, 25, 29, 37, 51, 51
Mekeh, 102
Mekia, 18
Mehsah, 19
Mifr (Egypt), 2, 4, 5, 7, 16,
31
Mihra, 152, 169
Mian, 268
Mihran, 148, 150, 151, 154,
155
Mihrjan, 229, 280, 140, 215
Misan, 157
Mihra, 152, 169
2.4102, 109

	Miougan, 141
	Miafarekin, 161, 165
	Mires, 164
	Mianeh, 164
	Mohar wan, 175
	Moghken, 252, 278
	Moumajez, 256
-	Moghaneh, 275
-	Moan, 47
	Mousul, 55, 56
	Moukan, 183, 162
-	Mourjan, 182
	Mahirooian, 75, 111, 112, 116
	Mahrooian, 86, 90, 105
	Mourid, 93, 107
	Mouje Maiha, 97
Į	Mouje, 97
	Mour, 99
	Mouronan, 145
	Mohdi, 110
	Mouekaf, 30
	Mourouan, 145
	Modhar, 58, 59
	Mohediah, 15, 17, 19, 22
	Multan, 4, 147. 150, 151, 152,
	154, 155, 203.
l	Muskehan, 197
	Mushirkan, 74, 75
	N.
١	IN.

## N.

Nadonan, 88 Naiel, 153 Nabul, 153 Nader, 90 Nakhjevan, 165 Naaman, 166 Naas, 212 Naksheb, 238, 260, 261, 275, 279

Nahiah, 18 Nahia, 26 Nabolis, 40, 48 Nasedan, 58 Natdia, 45 Nahr Saies, 71 Nahr Ailah, xiv Neamaniah, 71 Netirah, 50 Nethenan, 45 Nesrin, 24 Nehr Tiri, 74, 77, 80 Nehrwan, 69 Nebulis, 90 Nedeheh, 146, 151, 154 Nedeh, 154 Neshoui, 157 Nehavend, 167, 170 Nemek, 181 Nesa, 213, 222, 228 Neshkukan, 218 Neshin, 221 Nekin, 241 Neshamein, 264, 265 Nehaket, 265 Neskan, 267 Nejeb, 275 Nesoukh, 275 Nesef, 279 Nishapour, 121, 172, 182, 194, 197, 201, 208, 213, 214, 215, 217, 221, 223, 227, 228, 229 Nile (River), 14, 30, 31, 32, 33, 34, 35, 36, 37 Nisibin, 55, 56, 60 Noah Kherik, 88 Nourman, 239 Nouran, 241 Nubia, 4, 7, 9, 13, 14, 29, 31 Nubehar, 224, 247

Nukendeh, 247, 249

Nat, 78

Nuskeen, 210 Nu Khani, 196 Nubendejan, 90, 103, 105, 110, 117, 112

O.

Oman, 11, 12, 128, 184, 193
Omareh, 12, 88, 94, 111, 112
Omru (Lake), 128
Omru Bersereh, 197
Ord (or Aurd), 97
Orthani, 191
Orden. See Arden.
Oxus. See Jihoun.

P.

Pars, 2, 3, 11, 12, 46, 72, 73, 75, 77, 78, 79, 82, 83, 84, 85, 86, 87, 93, 94, 98, 100, 105, 145, 169, 184, 192, 194, 203, 206, 208, 214, 227 Palestine, 39, 40, 48 Pelenk, 211 Peir, 209 Penjehir, 223, 224, 225, 226, 231, 233 Persian Sea, 2, 4, 5, 6, 7, 8, 14,81 Persepolis. See Istakhar. Pirouz, 154 Pir Kurieh, 108 Poul-i-meimoun, 164 Pool-Senkin, 277 Pul Andemesh, 168 Pusheng, 217, 218, 219, 222, 288

R.

Rahouk, 151 Rasek, 147, 152 Rakan, 167 Ramer, 168 Rasi, 169 Rasal Kibb, 181 Ravan, 198 Ram Sheheristan, 205 Rawer, 223, 168 Rasiman, 260 Rast, 261 Rabein, 144 Ram Hormuz, 73, 79 Ramuz, 79, 80 Rasein, 110 Radan, 86, 87 Ramjerd, 86 Rahban, 113 Ramleh, 39, 47, 48 Razika, 58 Raccah, 55, 58 Rus-al-aien, 55, 56, 57 Rahabah-malek-ben Tawh, 59 Ramnan, 11 Raai, 15 Rahey, 17 Rebaiah, 27 Red Sea (Sea of Kolzum), 4, 6, 29 Rebehi, 15, 20, 21 Rebaaia, 59 Remah, 47 Remaa, 39 Rekem, 49 Resajeh, 67 Rey, 122, 127, 157, 161, 165, 167, 168, 172, 174, 175, 176, 177, 178, 180, 181, 193, 194, 195, 196, 201, 212

Remin, 97 Resendgah (Keloudar), 107, 100 Rekisa, 109 Rehan, 89 Reshak, 89, 112, 144 Resasil, 153 Reyan, 160 Renjan, 169 Rengan, 122, 175 Rebat Kass, 482 Rehat Wedareh, 182 Rebat Bedreh, 195 Rebat Aliben Rustam, 195 Rebat Viran, 198 Rebat Gouran, 200 Rebat Gurreh, 200 Reheje, 207 Reha, 210, 211 Remvadeh, 215 Rebat Kirdan, 218 Rebat, 247, 248, 250 Reihestan, 248 Rehieh, 248 Rendieh, 252 Rebond, 257 Resmajen, 262 Rebat Khedish, 263 Resban, 271 Rendwames, 272 Rebat Soghd, 273 Rebat Ahmed, 274 Rebat Abou Al Abassi, 274 Rebat Azik, 275 Rik Desht, 277 Rik, 200 Roum, 2, 3, 4, 6, 7, 8, 14, 37, 38, 43, 45, 46, 47, 50, 51, 52, 54, 78, 161, 188, 190, 192 Rous (Russia), 4, 5, 10, 185, 186, 188, 190, 191

Roumiah, 51, 52 Rouad, 40 Roudan Hemed, 144 Roubin, 145 Rondan, 111, 112, 140 Rouz, 113 Roustai Zem, 96 Rouiest, 143 Rouiah, 89 Roustai Reshak, 89, 130 Roustak, 113, 130 Roud, 167 Roha, 210, 211 Rohaje, 210 Roustaka, 248 Rouleje, 262 Rudi Turkestan, 267 Rudi Kesaban, 259 Rudeki, 256 Rud Basegan, 247 Rudi Kurd Khouas, 242 Rud Aileh, 237, 238 Ruzen, 229, 231 Rud Kasan, 224 Rud Anderabeh, 224 Rudi Haas, 224 Rud Yarkhoui, 218 Rudi Amol, 216 Rudi Sek, 207 Rud Aamil, 207 Rud Meila, 206 Rud Shaabeh, 206 Rudi Heirmend, 205 Ruzi, 194 Rudbar, 174 Rudeh, 169 Rud Rawer, 167, 168, 170 Rugird, 167 Rud, 154, 155, 164, 206

Sahel al Arab, 130 Sarsan, 68 Samereh, 68, 69, 71, 72 Saidabad, 94 Samarcand, ix, x, xi, 157, 232, 233, 234, 237, 238, 248, 249, 251, 252, 253, 254, 255, 256, 257, 258, 259, 260, 261, 262, 263, 268, 273, 275, 276, 278 Sahelal Kebri, 86, 107 San, 89, 110, 221 Samgan, 88 Sarour, 93, 103 Sasan, 79 Saf-beni-al Seghar, 85, 88, 91, 118 Saied, 32, 33, 37 Salimiah, 48 Samereh, 60, 62 Salem, 26, 202 Saiheh, 44 Samisat, 44, 50, 54, 55, 57, 59 Sanjan, 56 Sarbanana, 177 Sarrah, 26, 27 Sarfasseh, or Sarkassass, 18 Saveh, 167, 168, 131 Sarien, 175 Sari, 175, 179, 182 Salous, 175, 183 Sarbanan, 177 Sarkhes, 213, 219, 221, 222, 228, 230 Sarnan, 215 Satri, 2, 3 Sa, 229

Safzoun, 241

Sam Kons, 245

Saman, 304 Samjir, 248 Samjer Maweralnahr, 248 Sawat, 255, 256 Sarouan, 257 Sameket, 262, 263 Sabat, 262, 263, 273 Sarin, 262 Saket, 265 Saoudad, 265 Sailaa, 267 Saweket, 273 Saferoun, 278 Sabat, 280 Scythian, 180 Sclavonia (Siklab), 4, 5, 7, 9, 10,37 Sebourket, 280 Seher, 279 Sedoun, 275 Selket, 274 Senjan, 274 Selab, 272 Selikend, 272 Senjat, 268 Sehaket, 266 Seket, 265 Semendeh, 263, 264 Selisedeh Belis, 262 Senk Kerdeh Beroubin, 260 Senk Kerdeh Deroubein, 260 Setrushtah, 257, 258, 261, 262, 263, 264, 269, 276, 280 Scheker, 262 Senaa, 254 Seif Omareh, 88 Sefli, 87, 122, 248, 249 Seroukeseh, 246 Serigan, 138, 139, 143 Sekineh, 239 Sedreh, 74

Sebenjan, 230 Serakiah, 116 Serser, 113 Serder, 113 Setouder, 113 Sefareh, 88 Selumed, 229 Selmisa, 43 Sekanat, 88 Sekan, 229 Seghur Sham, 38, 50, 57 Sekandereh, 223, 224 Seif-beni Zoheir, 118 Serai Aasim, 223 Seghur Jezirah, 38, 50 Sehekemest, 223 Senjan, 82, 90, 230, 231, 238 Sekilkend, 229 Senjar, 56 Selsan, 74 Semengan, 223 Sey, 64 Seim, 220 Serskek, 86 Seida, 49 Sejestan, 46, 218 Seradsin, 87 Seirshian, 218 Serden, 87 Semeran, 88, 112 Sepid Asenk, 218 Selutik, 215 Serout, 47 Sehizan, 211 Senkin, 211 Serur, 209 Sek, 207 Seibud, 206 Sebirud, 206 Sebaaid, 200 Seis, 90

Sekan, 106

Seiestan, 3, 138, 139, 140, 1 192, 193, 194, 202, 203, 205, 206, 207, 208, 209, 211, 212, 218, 283 Semid, 188 Semender, 185 Seruje, 60 Serain, 183 Sendanest, 183 Selimiah, 48 Semnan, 169, 175, 176, 178, 182, 194, 196 Seist, 177 Seilan, 133, 156, 173 Semireh, 73, 169, 170, 171, 172 Seheneh, 167 Serouah, 161 Seirwan, 61, 62 Serir, 159, 184, 187, 188, 192 Servan, 156, 168, 169, 170, 171, 172, 212 Seimereh, 61, 62 Selmas, 157, 164, 165 Senja, 69 Seidan, 147 Sejelmarah, 17, 21 Sedusan, 147, 150, 151, 154 Serin, 4, 5 Serlaier, 33 Sham (Syria), 2, 4, 7, 35, 37, 38, 39, 42, 45, 47, 48, 49, 51, 53 Sherah, 28, 40, 48, 78 Shebirz, 44 Shehrzour, 61, 62. 69, 168, 171, 172 Shateif, 16, 22, 27 Shehr, 145 Shirkan, 144 Shemasiah, 67

Shourab, 105

Shushter, 75, 76, 77, 79 Shaab Bouan, xiv, xv, 90, 105 Shekireh, 90 Shek Kirman, 102 Shapour, 82, 89, 90, 91, 95, 97, 99, 103, 129, 135, 168 Shabaleg, vii Shehran, 88 Shekeir, 88 Shukal-reshak, 89 Shuk-al-masanan, 89 Shehr Leshkur, 73 Shushter, 73, 74 Shir, 108 Sherazu (Zem), 89 Shiraz, 82, 83, 87, 93, 99, 100, 103, 104, 106, 107, 108, 110, 113, 116, 119, 122, 125, 128, 131, 132, 135, 137, &c. Shahrung, 87 Shehristan, 87, 205 Shadafzai, 97 Shaberan, 159 Shirvan, 160, 163, 164, 185 Shamakhy, 160, 163 Shaberan, 160 Shemkour, 160, 162, 164 Shrousend, 160 Shahan, 166, 169 Sherwend, 167, 171 Shaber Khuast, 167, 168, 171, 172 Shehrud, 169 Shehmar, 175 Shelineh, 177 Shour, 197, 198, 199, 201 Shaabeh, 206 Sheker Kharan, 217 Shiurkan, 221 Shehran, 223 Shebangareh, xxiii

Shiukan, 231 Shash, vii, 233 Shuman, 240 Shak, 248 Sheman, 261 Shuk Hosein, 274 Shuk Kenend, 274 Shouman, 279 Sheer, 106 Sikaliah (Sicily), 53 Singe, 139 Sir Kouh, 106 Sihan (River), 45 Sirin, 18, 25 Siraf, 11, 82, 88, 104, 105, 111, 112, 113, 115, 133 Sinir, 11, 105 Sind, 2, 4, 5, 12, 147, 153, 155, 193, 203 Siklab (Sclavonia), 2, 5, 7, 9, 10, 97, 244 Sialı Kouh (Black Mountain), 8, 184, 185, 194, 209 Sirouab, 87 Sirm Kan, 107 Seif-al Abi, 88 Siareh Rud, 206 Sibareh, 206 Sirab, 210 Siccah, 218 Siaveshan, 218 Siahgird, 224 Siroushteh, 238 Sindiah, 147 Sindan, 154 Sinai, 29 Simreh, 168 Siam, 250 Sinkhab, 265 Sour (Tyre), 40, 48, 274 Soukh, 272 Souaren, 164

Soghd, 232, 234, 237, 238, 245, 249, 251, 252, 253, 256, 258, 262, 262, 263, 264, 265, 278, 279 Sourbah, 154 Souk-al-azim, 67 Soura, 68 Souk Asunbeil, 74 Souk-al-arbaa, 74 Soul-al Khess, 102 Souk, 74, 38 Souanian, 80 Solymanan, 74, 75 Sourdadi, 90 Sourdan, 145 Sous, 61 Souad, 61 Sodom, 47 Spain. See Andalus. Spahawn, or Ispahan, 72, 73, 167, 168, 169, &c. Surudeh, 260 Surim, 262 Sunekh, 279 Sureh, 147 Sutemder, 191, 192-Sum teder, 191 Sumsider, 192 Sur Duardeh, 198 Surmin, 221 Susikan, 230 Sus, 15, 73, 76, 77, 80 Sumbeil, 77, 78 Surmek, 30, 113 Surmeh, 86, 93 Sus Aksi, 17, 20 Syria (Sham), 2, 4, 7, 35, 51, 53, 129, 132, 157

T. Tarfah, 17 Tarsousah, 19, 51, 53 Tanjah, 20, 51 Tahouth, 15, 17, 21, 22, 27, Tarek (Gibraltar), 19, 20 Tabertha, or Tiberiah, 48, 100 Tab (River), 84 Tangiers. See Tanjah. Tarkhinfan, 86 Tabaristan, 3, 121, 158, 159, 174, 175, 178, 179, 180, 182, 183, 212, 217, &c. Taiboul al Kawian, 87 Taberah, 30 Tarsous, 43, 45, 46, 50, 52 Tacrith, 55, 59, 61, 62, 69, 72 Tawh, 50 Tarkhinsan, or Tarjensan, 86, 118 Talat, 89 Tasimoun, 152 Tabriz, 157, 164 Tairberan, 159 Tarem, 162, 174 Tawet Souaren, 164 Takaun, 169 Talekan, 175, 208, 220 Tauk, 208, 211, 212 Taikan, 223, 224, 230, 231 Taheriah, 241, 275 Tejeket, 274 Teb, 74 Teib, 61, 78, 80 Tesouje, 87

Tebisan, 89

Tesoukh, 98

Temisan, 110

Tel Deilemi, 131

Terkan, 144 Tel beni Seiar, 60 Tehiaihah, 27 Teran, 87 Tencis (Tunis, or Teinise, 34, 36 Terkoum, 36 Tetar, 154 Teflis, 160, 162, 164 Teraa, 162 Temseir, 176 Terjy, 182 Temisheh, 182 Terka, 106 Telis, 197 Tel-i-siah ve Sepeed, 200 Tel, 207 Teisin, 222 Termed, 225, 228, 229, 238, 239, 240, 277 Tebsein, 231 Tebsein Merian, 231 Teran, 238 Telengan, 249 Teraz, 268, 269, 274 Thareb, 49 Themabin, 60 Tirar, 87 Tir Merdan, 90 Tiberiah, 20, 40, 48, 160 Tigris (see Dejleh), 162 Tibet, xx, 4, 10, 12, 233, 239, 298 Tiah beni Israel, 29 Tokharestan, 4, 213, 223, 224 Toletiah, 18 Toletilah, 25, 26, 27 Tour Sina (Mount Sinai), 29 Touje, 106, 112, 132 Touran, 146, 151, 154, 232 Toshereth, 192 Toghahi, 267

Touabes, 248 Tous, 215 Touaveis, 249, 250, 252, 273, 278 Touan, 271 Trabolis, 43, 48, 49 Trablis, 16, 19 Trabzoun, 161 Turezhumeh, 169 Turkestan, 0, 180, 212, 222, 226, 232, 233, 238, 239, 259, 265, 267, 270, 271, 272, 273, 298, &c. Tuskeen, 210 Turkan, 213 Tuncat, vii Tyre, 40, 48

U.

Ummabad, 220

V.

Varein (Desht), 130, 131, 131
Vameiz, 177
Valein, 230
Vashir, 145
Vernan, 163
Verin, 218
Veis, 248
Veireh, 275
Viran, 193

. W.

Waset, 61, 62, 65, 66, 71, 72, 79, 80
Wazin, 88
Wahh, 22, 29, 34

Wadi al hejar, 18, 26 Wahat, 54 Warghes, 255 Waakes, 262 Wanket, 271 Waaiket, 278 Waaketh, 282 Wehmeh, 177 Wedareh, 182 Werwa, 223 Wekshab, 232, 239, 276 Wekhsh, 230 Weishkird, 239, 240, 277 Wera, 247, 248 Werkaneh, 249 Weddan, 255, 258, 279 Werd, 260 Welanket, 265 Werdil, 265 Weheket, 266 Werkan, 278 Wirdgird, 167, 168, 170

Y.

Yajouge, xxvii, 7, 8, 9, 10
Yar, 167
Yarkhoui, 218
Yemen, 11, 13, 14, 132, 194, 292, 293, 299
Yezd, 86, 102, 111, 113, 132. 139, 194
Yemameh, 193
Yest, 198, 200

 $\mathbf{Z}$ .

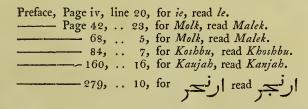
Zareid, 154, 145, 143 Zawieh, 78 Zakoureth, 87

Zabein, 59
Zaar, 48
Zarieh, 45
Zamin, 274, 276, 280
Zalinkiet, 280
Zadakhour, 201
Zadakherst, 201
Zarinje, 200
Zam, 213, 226, 229, 239. 240
Zarkah, 250
Zarghem, 255, 237
Zamkird, 257

	Zebidiah, 166, 278	Zem Shehrazu, 89
	Zeitoun, 277	Zerend, 139
	Zerian, 273	Zingbar, 14, 31
	Zeirin, 271, 272	`Zingan, 162
	Zeidin, 215	Zingy, 201
	Zerinje, 205, 207	Zozen, 215
-	Zemgen, 164, 165, 179, 180	Zoha, 58
ĺ	Zemgan, 162	Zouilah, 15, 17, 21, 22, 27
	Zeitrah, 45	Zouialah, 27
	Zeilaa, 14	Zubidieh, 166
ĺ	Zem, 82, 112	Zualien, 223, 224
ı	Zeif, 33, 37	Zyad Abad, 107.

## ADDITIONAL ERRATA.

[See those already noticed in page 308.]



PRINTED, AT THE ORIENTAL PRESS, BY WILSON & CO. WILD-COURT, LINCOLN'S INN FIELDS, LONDON.







